The Woodlawn Lake Area

Neighborhood Conservation District













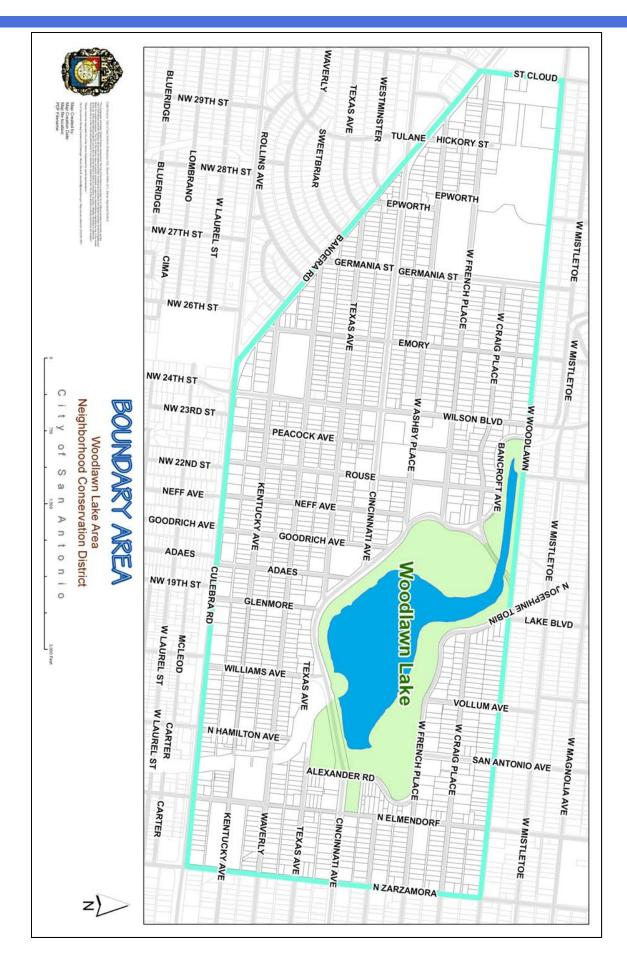


TABLE OF CONTENTS

NCD Boundary Area	4
Executive Summary	5
Acknowledgements	6
About This Plan	7
Residential Design Matrix	9
Residential Design Standards	17
Non Residential Design Matrix	33

APPENDIX

Appendix B—Glossary of Terms	35
Appendix C—Neighborhood Character Maps	49
Appendix D—Listing of Property Owners	61
Appendix E—NCD Meeting and Public Process	93
Attachment 1—Zoning Commission Documentation	97
City Council Approved Ordinance	101



EXECUTIVE SUMMARY

In response to the City's 1997 Master Plan and the 1998 Community Revitalization Action Group (CRAG) Report, the concept of the Neighborhood Conservation District (NCD) was determined to be a proactive tool to use to address neighborhood sustainability through compatible infill construction and rehabilitation in unique areas of the city. Since the adoption of the NCD enabling ordinance and development of the NCD program, seven (7) NCDs have been designated by City Council: South Presa Street/ South St. Mary's Street (NCD-1), Alta Vista (NCD-2), Ingram Hills (NCD-3), Whispering Oaks (NCD-4), Beacon Hill (NCD-5), Mahncke Park (NCD-6), and Jefferson (NCD-7).

The Woodlawn Lake Area neighborhood was selected for designation based on goals identified in the Near Northwest Community Plan, adopted in February, 2002. Section 3.3.3 of the Plan states, "Investigate Neighborhood Conservation Districts as a way to protect the architectural character of the neighborhood." There are approximately 1,244 parcels within the 527-acre district.

Neighborhood Conservation Districts can be established in areas that possess distinctive character-defining features, where at least 75% of the land area within the district is improved or developed. The Woodlawn Lake Area NCD meets the ordinance requirements with 97% of the land area containing structures that are at least 25 years old and 93% of the land area presently improved. 84% of the NCD area was improved before 1960, and only 9% of the area was improved after 1960. According to Bexar County Appraisal data, 7% of the Woodlawn Lake Area parcels do not have recorded improvements.

Various styles of single story Craftsman architecture are prevalent throughout the Woodlawn Lake area. In addition, a mixture of post-World War II modern, Tudor, Mission, and Cottage style homes contribute to the architectural diversity and character of the area. While this architecture is an important feature, the design standards found in this plan do not intend to enforce architectural style, but are crafted to perpetuate historical arrangements of buildings, scale, massing of building volumes, celebrate the original character of buildings, de-emphasize and conceal spaces designed for the automobile, increase the amount and quality of spaces designed for interaction between neighbors and improve the visual appeal of the entire area. Design standards are not intended to make improvements or development more costly.

The completion of the designation process brings to fruition the neighborhood's vision of protecting and preserving the unique character of the Woodlawn Lake area. This designation meets the intent and upholds the spirit of the Neighborhood Conservation District Program.

^{***}Civic buildings and religious sanctuaries are exempt from the design standards of this document.

ACKNOWLEDGEMENTS

Woodlawn Lake NCD Planning Team

Alejandro Soto Marisa Bono Norma Gonzales George Martinez Pam Martinez Mary Wright Andres Perez Lou Kaplan Fred Garcia Leo York Yolanda Santos Martha Klein

Woodlawn Lake NCD Contributors

The Woodlawn Lake Community Association

District 7 Council Office

St. Mary's University

Jefferson High School

CITY OFFICIALS

Mayor

Julian Castro

City Council

Mary Alice P. Cisneros Ivy R. Taylor Jennifer V. Ramos Philip A. Cortez David Medina Jr. Ray Lopez Justin Rodriguez W. Reed Williams Elisa Chan John G. Clamp

Zoning Commission

Ralph A. Medina
Bennie Cole
Andrew M. Anguiano
James L. Myers
Christopher R. Martinez
David D. Christian
Billy J. Tiller
Susan M. Wright
Milton R. Mcfarland
Brenna G. Nava

Planning & Community Development Department

Patrick B. Howard, AICP, Interim Director Jesus Garza, AICP, Assistant Director

Andrea Gilles, Interim Planning Manager Gary Edenburn, Project Planner Sidra Maldonado, Former Project Planner Michael Taylor, AICP Rebecca Paskos, AICP John Osten Loretta Olison Tyler Sorrells, AICP Robert Acosta

ABOUT THIS PLAN

The development of Neighborhood Conservation Districts (NCDs) in San Antonio is in response to the 1997 Master Plan and 1998 Community Action Revitalization Group (CRAG) recommendations. The NCD addresses concerns regarding the protection of neighborhood character for new residential and commercial construction.

Neighborhood Conservation Districts represent geographic areas in context of the total streetscape. Neighborhood based design standards address the character-defining elements of local identity and perception, and may reflect a specific architectural style and/or character of the neighborhood block. Neighborhood Conservation District designation, whether used to protect distinctive architectural or natural features, helps to stabilize property values and deter incompatible or insensitive development. It is a neighborhood revitalization planning tool that provides:

- a more predictable course of development for both neighborhood property owners and the development community;
- an efficient building permit process without the necessity of a Commission review, and;
- a means of self-determination for residential and commercial neighborhood organizations.

The Woodlawn Lake Neighborhood Conservation District Plan provides design standards that encourage, promote, and facilitate compatible development within the area. Design standards have been adopted in order to promote the existing development pattern and architectural diversity of the neighborhood. This document serves as a planning tool to guide future development by promoting the desired elements of the existing neighborhood character.

Over the course of several months, residents developed these standards based on surveyed character maps of the area. These character maps were created from surveys of every parcel within the district, and serves as the basis for which the design standards are based. These maps identify dominant features such as sidewalk condition, front walk and driveway configurations, building materials, roof pitch, fence placement and fence materials, front porch configuration and window proportions. A core neighborhood-based planning team was established to guide the process. Beginning in the fall of 2009, planning team and public meetings were held to promote the planning process, and to encourage community involvement. Residents were invited to assist in the creation of this plan, to comment on the proposed standards, and to actively participate in the creation of this document. The planning team, district 7 council office, and the city used various outlets to promote and advertise this community-based process.

The Woodlawn Lake Area Neighborhood Conservation District plan represents the culmination of this effort.

DOCUMENT FORMAT

The Woodlawn Lake area NCD document is divided into three main categories: Design Matrix, Design Standards, and Appendices. The Design Matrix sections for residential and non residential standards represent a short summary of each standard. This is useful as a quick reference to determine if design standards are applied to a specific project.

The Design Standards section gives greater attention to the detail and specifics of each design standard. Images and illustrations are used to convey design concepts and to clarify the intent and purpose of the standard.

Appendices include a Glossary of Terms, Neighborhood Character Maps, Listing of Property Owners, NCD Meeting and Public Process, and Attachments for Zoning Commission documentation and the City Council adopted ordinance.

- The Glossary of Terms provides a reference of commonly used terminology found throughout the document.
 Additional and related terms are also included to provide support and/ or clarity to related concepts and/or definitions.
- The Neighborhood Character Maps represent the guiding document for determining the design standards.
 These maps illustrate the character of the area by identifying dominant characteristics and themes common
 throughout the Woodlawn Lake neighborhood. Consisting of approximately 25 items, each survey captures
 features such as sidewalk condition, roof pitch, window proportion, and driveway materials. Every property
 within the boundary area was surveyed by the community.
- Zoning Commission documentation reflects the formal public process and hearings related to this plan.
- The adopted City Council ordinance is the final attachment to this document.

The design standards identified in this plan will apply and take precedence over interpretations, discrepancies, or adopted Unified Development Code standards.



RESIDENTIAL DESIGN MATRIX

RESIDENTIAL DESIGN MATRIX

CATEGORY	ISSUE	DESIGN STANDARD	SOURCE
	Maximum Height of Primary Dwelling	35 feet with a roof pitch of at least 12:12 or greater. When roof pitch is less than 12:12, the maximum height is 30 feet.	3.2 Pg. 27
	Maximum Height of Accessory Structures	Height not to exceed 80% of primary structure, up to a maximum of 24 feet in height. *See page 26 for carport height standards.	Pg. 27
Building Size, Massing	Size of Primary Dwelling	Front-facing façade (width of primary structure) shall not exceed 50 feet.	3.5.5 Pg. 31
	Lot Width and Coverage	Minimum lot width: 25 feet Maximum lot width: 75 feet	2.1.1 Pg. 20
	Front and Side Yard Building Setbacks	Side setbacks are determined by the base zoning of the property. Front building setbacks shall be between 20 feet and 35 feet, and/or within 20% of the mean of the structures on the block face.	2.1 Pg. 20
Off Street Parking and Loading Requirements		Driveways shall not exceed 18 feet in width. Driveways may be widened beyond 18 feet beginning 5 feet behind the adjacent front façade of the primary structure.	2.3.2 Pg. 22
	Driveways and Curb Cuts	Circular driveways are prohibited on residential streets; Circular drives are permitted on collector streets and major roads.	2.3.3 Pg. 22
		Maximum curb cut width: 25 feet	Pg. 23
		Circular Driveway Standards	2.3.3 Pg. 22
		Driveway Location Standards	2.3.5 Pg. 23

CATEGORY	ISSUE	DESIGN STANDARD	SOURCE
		An impervious, non-meandering front walk shall be constructed from the primary dwelling structure to the front street or public sidewalk. The front walk may meander in order to avoid a physical feature; tree, etc.	2.2 Pg. 21
Paving, Hardscape Covering	Front Walks & Side Walkways	The front walk shall be a minimum of 3 feet in width, and a maximum of 4 feet in width.	2.2.2 Pg. 21
Covering	Side Walkways	If a side walkway is constructed, connecting the front walk and the driveway, a 4 foot minimum grass or landscaped separation between the front walk and driveway shall be achieved. Side walkways shall be a maximum of 4 feet in width.	2.2.3 Pg. 21
	Garage Location	Garage entrance location shall be located and recessed at least five feet behind the front façade of the primary structure.	3.1.1 Pg. 25
	Garage Enclosures	Existing attached garages shall not be enclosed or converted to living space.	3.1.1 3.1.1.2 3.1.1.3 Pg. 25
Garages and Carports	Carports Location Standards	Materials and roof pitch shall match primary structure; Temporary carports such as those constructed of canvas or vinyl tent material with pole supports are prohibited. Carports must have an approved, engineered foundation for each pole or column base, and shall be a secure permanent structure. Detached carports shall not exceed ten feet (10') in height. Carports, garages, and similar structures shall not be the dominating feature of the streetscape.	3.1.2 Pg. 26

RESIDENTIAL DESIGN MATRIX

12

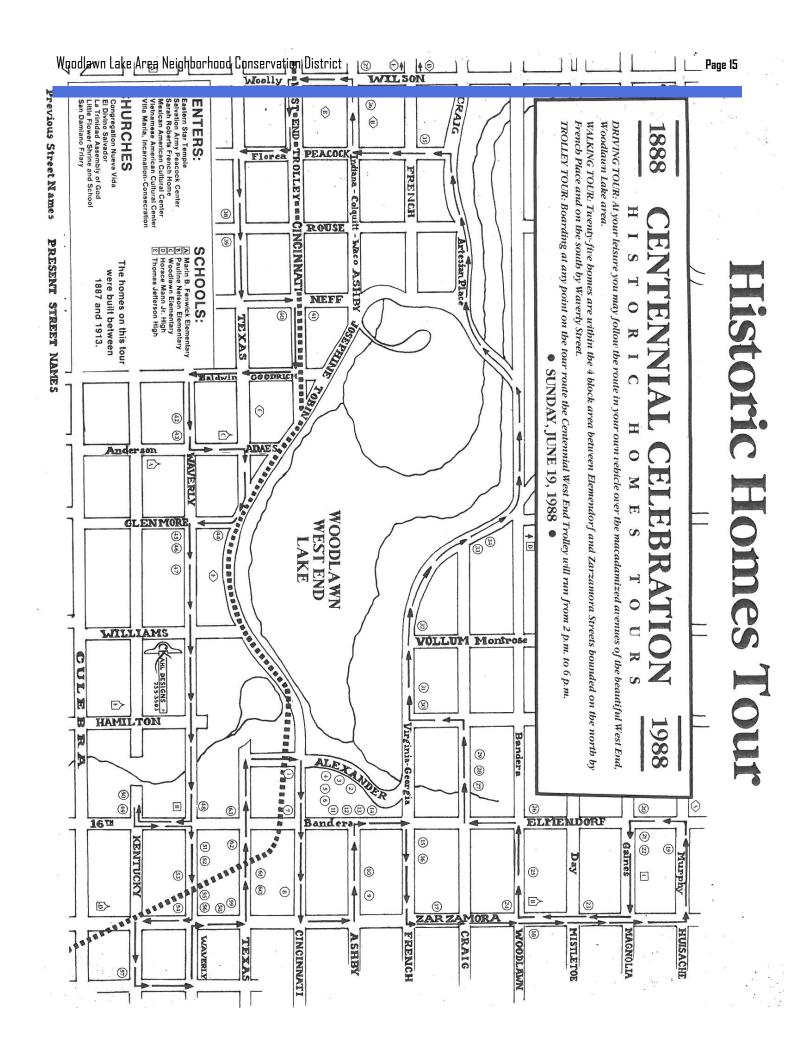
CATEGORY	ISSUE	DESIGN STANDARD	SOURCE
		Existing front porches shall not be reduced in size. No appliances or similar items may be used or stored on the front porch.	
	Front Porch	Front porches may be "screened- in" with woven/ open wire mesh (excluding chicken wire, burglar bars, chain link, and similar materials), and shall maintain 80% open transparency. Glass, plexi-glass, or similarly solid transparent materials are not permitted. Solid metal, wood or decorative doors are not permitted on porch enclosures.	3.5.4 Pg. 30
		The use of storm or screen doors for porch enclosures is permitted. A porch or stoop is required for all new construction.	
Principal Elevation Features	Utilities	All utility boxes, HVAC equipment and other mechanical and utility services shall be screened and concealed from street views with vegetative screening materials (shrubs, bushes, etc.).	2.5.6 Pg. 24
		New front yard fencing: maximum height of 48 inches. Front yard fencing shall maintain a 50% transparency. A fence may consist of solid materials up to 12 inches above grade.	2.5 Pg. 24
	Fencing	Rear yard fences abutting an alley shall have a gate or access opening to the alley. Prior to the installation of NEW front yard fencing, all fencing occupying the same or approximate footprint of the new fence shall be completely removed.	Prohibited fencing materials: barbed wire, chicken wire, razor wire.

CATEGORY	ISSUE	DESIGN STANDARD	SOURCE
Principal Elevation Features	Front Façade Windows, Doors, and Other Openings	The sum of the first floor glazing, doors, and other openings shall be at least 25% of the front elevation surface area. A front door shall be located on the front façade of the primary structure, and shall be directly accessible from the front porch or stoop. Sliding glass doors are not permitted on the principal front street-facing elevation. French doors are not permitted on the first floor of the principal front street-facing elevation or front-facing façade of the primary structure. French doors are permitted on second floor balconies of the front street-facing elevation of the primary structure.	3.5.2 Pg. 29
	Windows	Window proportions on existing structures shall be maintained. Windows for new construction shall have a 2:1 ratio and a minimum 6 inch vertical separation from other windows. Window proportions for additions shall match existing windows. Tint, aluminum foil, and similar coating materials are prohibited.	3.5.3 Pg. 30 Window Standards apply to street facing facades.
	Ramps and Similar ADA Accessible Structures	Ramps and similar structures shall be built parallel to the front wall of the structure, if feasible. All ramps and railings shall meet the most current City of San Antonio building code and shall be engineered to meet Americans with Disabilities guidelines. Non-wooden structures (metal aluminum, plastic, etc.) are not permitted.	2.6 Pg. 24
	Mailboxes	Freestanding, curb-side mailbox poles and support bases shall maintain a low profile and shall be supported by a single pole. Rock, brick, stucco, wood, stone, or similar materials are not permitted for mailbox base or pole support.	2.5.4 2.5.5 Pg. 24
	Façade Materials	Metal siding is prohibited. Faux siding is prohibited. Replacement siding shall match existing siding in profile and form.	3.5.1 Pg. 28

RESIDENTIAL DESIGN MATRIX

CATEGORY	ISSUE	DESIGN STANDARD	SOURCE
Lighting	Glare	New outdoor fixtures having a total output of more than 1800 lumens must be full-cut-off fixtures.	3.5.6 Pg. 31
	Light Trespass	Light trespass is prohibited.	
Lot Coverage	Impervious Cover	Front yards shall maintain a minimum of 50% pervious cover.	2.3 Pg. 22
	Pitch	Maximum roof pitch for all new construction shall be no greater than 12/12. Roof lines and pitch on existing structures shall be maintained.	3.3 Pg. 27
Roof Line and Pitch	Eaves and Overhang	Maximum eave overhang shall extend no further than 3 feet beyond the exterior wall, and shall not extend more than 3 feet below the top of the principal façade. The roof overhang shall be a minimum distance of 9' from the bottom of the foundation.	3.4 Pg. 28
Landscaping	The most current provisions of the Unified Development Code of the City of San Antonio shall be upheld as minimum landscaping standards for all new projects. Front yard water features and similar devices requiring a plumbing or electrical permit are not permitted. Front yard statuaries, including bird baths and similar permanent decorative structures, shall not exceed 4' in height. Fixed sprinkler systems and rain catchment systems are permitted.		2.4 Pg. 23

^{***}Civic buildings and religious sanctuaries are exempt from the design standards of this document.



D. 970

a plat of the West End ail-HE accompanying map is

st of the center of said city, earing completion. inutes of the center of the city esh air, lovely surroundings rrounding country. Its avegh, overlooking the city and rapidly building up. any lots are selling to parties em elegant, and quite a numres of pure, fresh water, supd improved, eets, already macadanired ck is now laid. ore than three-fourths of the arly completed, and will be ion to the city of San Anost desirable place for resid suburban quiet, make it a agnificent trees. Its pure ies and walks are shaded by ellings, all fine, and many of ed by two celebrated artesian st beautiful lake, covering 80 aid out in fine avenues and operation in a few days. street railway that is now the rapid transit line now residences, and this suburb in course of construction, is reached by a rapid tranand one-half miles north-West End now has 80 On this lake is fine boat-This addition is about It will be within ten surrounding a This suburb It lays

AVE I V V E AVE.



RESIDENTIAL DESIGN STANDARDS

RESIDENTIAL DESIGN STANDARDS

The Woodlawn Lake Area Neighborhood Conservation District (NCD) design standards apply to new construction projects and to improvements or renovations to existing structures where the work may or may not require a building permit and is specifically governed by the NCD design standards. In the case of ordinary repair and maintenance, existing non-compliant structures or conditions shall not be required to conform to the design standards, although any modification shall not increase the non-conforming condition.

NEW CONSTRUCTION

Although the Woodlawn Lake Area neighborhood is an established, developed area, there may be opportunities for development of vacant lots and demolition of structures for new construction. Applicants are advised to consult the design standards found in this document for guidance to specific projects. The Neighborhood Conservation District staff will review permit requests for proposed development to ensure compliance with these standards prior to the issuance of any permit. This review process does not increase the normal review period, and for some projects the permit request may be reviewed and issued at the time of submittal. The Neighborhood Conservation District staff will work diligently with applicants to ensure a timely and thorough review.

To facilitate the NCD permitting review process, at a minimum, submitted building plans for new construction shall include the following:

Site Plan drawn to scale

Location and dimensions of building footprint(s) for all structures, existing and proposed

Location and dimensions for all sidewalks, existing and proposed

Location, dimensions, and materials for all fencing, existing and proposed

Driveway and curb cut location/ dimensions, existing and proposed

Garage and/ or Carport (if any) location/ dimensions

Location and dimensions of all HVAC equipment

Calculation of front façade area, including all fenestrations (doors, windows, openings)

- Front elevations (and side elevations, if a corner lot)
- Front porch detail
- Building materials
- Roof pitch and materials
- Front window proportions/ type of windows
- Front setback of adjacent properties

^{**} For clarification, NCD staff may request additional information including drawings, photos, illustrations, and/or dimensions in order to demonstrate compliance with the Woodlawn Lake Area NCD design standards.

REMODELS/ REHABILITATIONS/ ADDITIONS

Building permits are required for most home rehabilitation projects. In order to accurately determine if a permit request meets the Woodlawn Lake Area NCD design standards, a permit application must demonstrate compliance with these standards. To facilitate a timely permit review process, a permit application must include detailed project information that may include **photographs**, **drawings**, **sketches**, **written narrative**, and/or **dimensions**. Additionally, an applicant may be required to submit a site plan showing the dimension and location of the proposed remodel or rehabilitation project. The NCD review staff may require additional information to better understand the scope of work and to ensure that the permit will meet the residential design standards of the Woodlawn Lake Area NCD.

The most frequently requested permits for rehabilitation, remodels, and additions include:

- New Carport
- Widen or Extend Driveway/ Curb Cut
- Siding or Façade Modification
- Room Addition
- Change/ Replace Windows
- Enclose or Partially Enclose Front Porch
- New or Replacement Fencing

Additional information may be required in order to demonstrate compliance with the Woodlawn Lake Area Neighborhood Conservation District design standards.





The City of San Antonio's Development and Business Services Building, located at 1901 S. Alamo.

1. Residential Design Standards

The Woodlawn Lake area Neighborhood Conservation District (NCD) design standards apply to new construction projects and to improvements or renovations to existing structures where the work requires a building permit and is specifically governed by the NCD design standards. In the case of ordinary repair and maintenance, existing non-compliant structures or conditions shall not be required to conform to the design standards, although any modifications shall not increase the non-conforming condition.

2. Site Design Standards

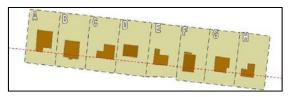
Collectively, standards for lot size, coverage, and setbacks help maintain and promote the existing neighborhood scale and massing of structures. Building setback requirements provide uniform and appropriate spacing between buildings and structures, maintain open space, and allow for air flow and light penetration by providing a separation distance between buildings. In the Woodlawn Lake area, building arrangement and placement significantly contributes to the character of the neighborhood.



The above streetscape illustrates a uniform setback and building arrangement.

2.1 Lot Size and Coverage

- 2.1.1. Lot Width: Minimum re-platted lot widths shall not be no greater than seventy five feet (75'-0") measured at the lot width parallel to the plane of the front façade of the proposed or existing principal dwelling and at the lot frontage adjacent to the primary street.
- 2.1.2. **Front Building Setbacks** shall be between twenty feet (20'-0") and thirty five (35'-0"), and/ or within twenty percent (20%) of the mean of the structures on the blockface.
- 2.1.3. **Side Building Setbacks** are determined by the base zoning of the property (see the Unified Development Code (UDC) for building setback requirements).



The above blockface illustration shows a mean setback line of 28 feet. To calculate the mean (average) blockface setback, add all setback distances of the blockface and divide by the total number of lots.

The sample blockface lot setbacks:

Lot A = 31 feet	Lot E = 32 feet
Lot B = 18 feet	Lot F = 20 feet
Lot $C = 32$ feet	Lot G = 30 feet
Lot $D = 38$ feet	Lot H = 23 feet

224 (total setback feet) divided by 8 (number of lots) = 28 ft mean blockface setback.

The mean front setback on this sample blockface may be within 20% of the 28 feet mean front setback of the blockface.

2.2. Sidewalks

Sidewalks and front walks contribute to the streetscape of the Woodlawn Lake area neighborhood. Sixty eight percent of single family residences exhibit front walks, connecting the house to the front curb or sidewalk. Side and front walks also promote pedestrian activity by providing an open, walkable streetscape and front yard vegetation of the developed streetscape. The standards for paving and hardscape covering area intended to preserve this arrangement.

- 2.2.1 **Front Walks:** A non-meandering front walk shall be constructed from the primary dwelling structure to the front street or public sidewalk. The front walk may meander in order to avoid a vegetative feature; tree, etc.
- 2.2.2 **Sidewalk Dimensions:** All sidewalks and walkways shall be a minimum of three feet (3'-0") in width and shall not exceed four feet (4'-0") in width.
- 2.2.3 **Front Walk and Driveway Separation:** A four foot (4'-0") minimum grass or similar separation between the front walk and driveway shall be maintained. Side walkways shall be a maximum of four feet (4'-0") in width.

2.3. Impervious Cover/ Driveway Configuration

Mature vegetative streetscapes and larger front yard setbacks (20 to 30 feet) is typical of the character and charm of the Woodlawn Lake area neighborhood. The greenspace collectively provided by each property, over time, has created a desirable and visually attractive streetscape.

The purpose of providing driveway and parking design standards is to minimize the amount of impervious cover, preserve the original streetscape development pattern of the neighborhood, and maintain the character and charm of the streetscape. 63% of homes in the Woodlawn Lake Area accommodate single-width driveways.

- 2.3.1 **Pervious Covering:** Front yards shall maintain a minimum of fifty percent (50%) pervious covering area.
- 2.3.2 **Driveway Width:** Driveway widths shall not exceed eighteen feet (18'-0") in width. Driveways may be widened beyond eighteen feet (18'-0") beginning five feet (5'-0") behind the front façade plane of the primary structure.
- 2.3.3 **Circular Driveways:** Circular driveways are prohibited on residential streets. Circular driveways are permitted on collector streets and major roads.

ഗ

Front Yard: The area between the front façade plane of the principal dwelling structure and the street or public right of way.

- 2.3.4 **Curb Cuts:** The maximum curb cut width shall be no greater than twenty five feet (25'-0").
- 2.3.5 **Off Street Parking:** Driveways shall be located to the side of the primary dwelling structure unless the driveway terminates to an attached or detached garage.



The widest portion of the driveway, flared from the driveway to accommodate ingress and egress of the automobile.



An appropriate driveway location.



Driveways terminating at the front façade of primary structures is prohibited.



Permitted driveway terminating at garage entrance.

2.4. Landscape

- 2.4.1 The most current provision of the Unified Development Code of the City of San Antonio shall be upheld as minimum landscaping standards for new construction projects.
- 2.4.2 Front yard water features and similar structures requiring a plumbing permit or electrical permit are not permitted. Fixed sprinkler systems and rain catchment systems are permitted.
- 2.4.3 Front yard statuaries, including bird landscaping is constituted baths and similar permanent decorative structures shall not exceed four feet (4'-0") in height.



Mature vegetative streetscapes and landscaping is common throughout the Woodlawn Lake NCD area.

2.4.4 Artificial materials, including turf grass and similar materials, are not permitted landscape surfaces.

2.5. Fencing, Mailboxes, and Utilities

2.5.1 New front yard fences and free standing wall materials shall not include barbed wire, chicken wire, or similar materials. Chain link is a permitted fencing material. The maximum height for front yard fencing shall be no taller than forty eight (48") inches from the nearest grade. Fencing may consist of solid materials up to twelve inches (12") above grade, and shall maintain a fifty percent (50%) transparency ratio.

- 2.5.2 Rear fences abutting an alley shall have a gate or access opening to the alley.
- 2.5.3 Prior to the installation or permitting of new front yard fencing, all fencing materials occupying the same or approximate footprint of the new fence shall be completely removed.
- 2.5.4. Freestanding, curb-side mailbox poles and support bases shall maintain a low profile and shall be supported by a single pole or similar structure. Rock, brick, stucco, wood, stone, or similar materials are not permitted for mailbox base or form supports.



Non-conforming mailbox base and support structure.

- 2.5.5 The mailbox base area at grade, and within a three foot (3'-0") radius of the fixed pole, shall be unobstructed and void of support structures such as wire, boards, tire or other circular support structures. A concrete support base shall not exceed a three foot (3' 0") radius.

2.5.6 All utility boxes, public or private, HVAC equipment, and similar utility services shall be screened with vegetative materials and shall be concealed from street views.

Exposed street utility boxes. Shrubs and bushes are appropriate screening materials for these structures.

2.6 Ramps and ADA Structures

- 2.6.1 ADA ramps and similar accessibility structures shall be build parallel to the front wall of the structure, if feasible.
- 2.6.2 All ramps and railings must meet the most recent City of San Antonio building code and shall be engineered to meet the Americans with Disabilities Act guidelines.
- 2.6.3 Non-wooden structures such as metal, aluminum, plastic, PVC, etc. are not permitted.

3. Building/ Structural Design Standards

Construction and structural design standards are intended to preserve and promote the established character of the neighborhood. Massing, building height, garage, carport locations, building materials, window proportions, and standards for other structurally significant features are identified in the section of the document. contributes to the character of the neighborhood.

3.1 Garage and Carports

The placement and location of garages and carports significantly influences the character of the streetscape. Twenty one percent (21%) of Woodlawn Lake Area homes have detached garages, and only 6% have attached garages. The intent of garage and carport location and placement standards is to preserve the established streetscape character and discourage garages and carports from dominating the primary structure and streetscape.



Garage as the dominating feature of the single family home.



Example of an appropriately scaled carport.

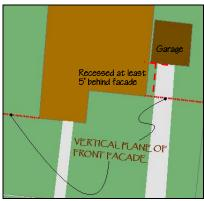


Illustration showing detached garage recessed at least 5' from front façade plane.

- 3.1.1 **Garages** Attached and detached garage entrances shall be located and recessed at least five feet (5' 0") behind the front façade of the primary structure.
 - 3.1.1.1 Rear yard garages shall be setback from the rear property line at a minimum of five feet (5' 0").
 - 3.1.1.2 Existing attached garages shall maintain the original garage door proportion, and shall not be enclosed with windows, doors, or any other fixed materials.
 - 3.1.1.3 Garage openings shall be maintained and unaltered.

3.1.2 **Carports** shall be open on all four (4) sides unless attached to a maximum of two sides of the primary residential structure and shall have unobstructed vehicular access from the public right-of-way.

- 3.1.2.1 Carports shall be accessible from the public right-of-way for vehicular ingress and egress.
- 3.1.2.2 Carports attached to the primary structure shall be open on at least two sides and shall have unobstructed vehicular access from the public right-of-way.
- 3.1.2.3 Temporary carports such as those constructed of canvas or vinyl tent material with pole supports are prohibited.
- 3.1.2.3 Carports shall have an approved, engineered foundation for each pole or column base.
- 3.1.2.4 Carport material shall match the primary structure.
- 3.1.2.5 Detached carports shall not exceed ten feet (10' 0") in total height.





Example of non-conforming materials and roof pitch (above left), and temporary carport (above right).

Carport: Space for the housing or storage of motor vehicles and enclosed on not more than two (2) sides.

Detached Carport: Shall be open on three sides and shall have unobstructed vehicular access.

Attached Carport: Shall be open on at least two sides of primary structure and shall have unobstructed vehicular access.

3.2 Building Height

Although the Woodlawn Lake area is dominated by single story homes, many Tudor style homes are two story. The roof pitch allowance for structures taller than thirty feet (30' - 0") perpetuates this style of architecture. The height of

structures survey found on page 54 of this document shows ninety two percent (92%) of single family homes are single story.

Height Standards for accessory structures ensures massing subordination to the principal building. This standard also promotes the building arrangement and scale of the existing neighborhood.

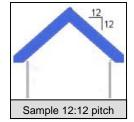
Accessory Structure: A subordinate building or structure customarily incident to and located on the same lot with the primary structure.

Accessory structures include, sheds, detached garages, and other structures subordinate or complimentary to the primary or principal structure.

- 3.2.1 The height of the primary dwelling structure shall be limited to thirty five feet (35' 0") if the roof pitch is 12:12 or greater. When the roof pitch is less than 12:12, the maximum height shall be thirty feet (30' 0")
- 3.2.2 In no case shall accessory structures exceed twenty four feet (24' 0") in height, and shall be no taller than eighty percent (80%) of the height of the primary structure.
 - **see 3.1.2.5 for detach carport height standards.

3.3 Roof Line and Pitch

The Woodlawn Lake area neighborhood has a variety of roof styles and pitches. About half of the area structures exhibit a moderate roof pitch between 4:12 and 7:12.



- 3.3.1 **Roof Pitch** The maximum roof pitch for all new construction shall be no greater than 12:12 for structures under thirty feet (30' 0") in height. The pitch may be greater than 12:12 if the structure is taller than thirty feet (30' 0") in height.
- 3.3.2 Roof lines and pitch on existing structures shall be maintained.



Various Woodlawn Lake Area roof styles and slopes.

3.4 Eaves and Overhangs

In addition to roof pitch, eaves and overhangs contribute to the style and character of the structure.

- 3.4.1 The maximum eave overhang shall extend no further than three feet (3' 0") beyond the exterior wall.
- 3.4.2 The eave overhang shall not extend more than three feet (3' 0") below the top of the principal façade.
- 3.4.2 The roof overhang shall be a minimum distance of nine feet (9' 0") from the bottom of the foundation.

3.5 Principal Elevation Features

The structural elevation features of the Woodlawn Lake area include details such as the front porch configuration, windows and door openings, façade materials, and window proportions. Collectively, these features contribute substantially to the established character of the neighborhood. Elevation design standards are intended to strengthen, preserve, and promote the original development and arrangement of the neighborhood structures.

3.5.1 Façade Materials

The Woodlawn Lake area has diverse façade materials. Thirty seven percent (37%) of the homes contain wood or similar siding, sixteen percent (16%) asbestos, and thirty percent (30%) maintain stucco, brick, and/or fiberboard.

- 3.5.1.1 Metal and faux siding is prohibited.
- 3.5.1.2 Replacement siding shall match existing siding in profile and form.

3.5.2 Window and Door Openings

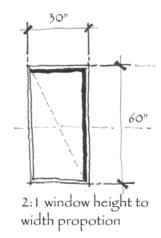
The amount of window and door openings create an inviting and open character to the structure and streetscape. A façade opening standard promotes this quality, and protects this character defining element of the front façade of residential structures.

- 3.5.2.1 The sum of the first floor openings (doors and windows) shall be at least twenty five percent (25%) of the front elevation surface area.
- 3.5.2.2 A front door shall be located on the front façade of the primary structure and shall be directly accessible from the front porch.
- 3.5.2.3 Sliding glass doors are not permitted on the principal front elevation.
- 3.5.2.4 French doors are not permitted on the first floor of the principal front-facing façade of the primary structure.

3.5.3 Window Proportions

Sixty four percent (64%) of the front façade windows within the Wood lawn Lake NCD are vertically proportioned. Maintaining this dominant front façade feature will contribute to preserving the style and character of the homes within the Conservation District.

- 3.5.3.1 Existing window proportions shall be maintained.
- 3.5.3.2 Windows for new construction shall have a vertical 2:1 ratio dimension and a minimum six inch (6") vertical separation from other windows.
- 3.5.3.3 Tint, aluminum foil, and similar coating materials are prohibited.



3.5.4 Front Porch

Sixty three percent (63%) of the homes in the Woodlawn Lake NCD area contain a front porch. Although there are various types and configurations, this feature lends to the quality and character of the principal structure and streetscape.

- 3.5.4.1 **Size** Front porches shall not be reduced in size.
- 3.5.4.2 Enclosure Front porches may be enclosed with woven/ open wire mesh or screen material. Chicken wire, burglar bars, chain link, and similar materials are not permitted enclosure materials. Front porch enclosures shall maintain eighty percent (80%) transparency. Glass, plexiglass, or similarly solid transparent materials are not permitted.

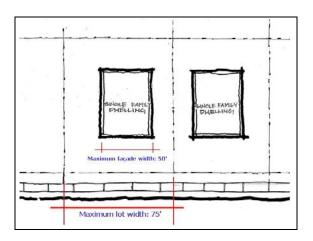


Residential structure with a non-conforming porch enclosure.

- 3.5.4.3 **New Construction** A porch or stoop is required for new construction.
- 3.5.4.4 Front Porch Doors Solid metal, wood or decorative doors are not permitted on porch enclosures. The use of storm or screen doors for porch enclosures is permitted. Solid (non-transparent) decorative or similar doors are prohibited.

3.5.5 Façade Dimension

3.5.5.1 The front-facing façade width of the primary dwelling shall not exceed fifty feet (50').



3.5.6 Lighting

- 3.5.6.1 New outdoor fixtures having a total output of more than 1800 lumens shall be full cut-off fixtures and shall be shielded as to provide for directional lighting, minimizing light trespass on adjacent properties.
- 3.5.6.2 Light Trespass– All new lighting shall be aimed, located, de signed, shielded, fitted and maintained so as not to project light onto a neighboring use or property.






Examples of appropriate wall-mounted light fixtures (wall packs) meeting the referenced standard.




Diagram of area lighting with cut-off angles.

Light Trespass: Light "spill" falling over property lines that illuminates adjacent grounds or buildings in an objectionable manner.



NON RESIDENTIAL DESIGN MATRIX









CATEGORY	ISSUE	DESIGN STANDARD
	Signage	Digital, video, LED, flashing, strobe signage is prohibited.
Principal	Building Materials & Front Façade	Covering of original brick or other masonry system details or facing materials on the front façade, with materials such as wood, metal or simulated wood siding or any other textured finish that conceal the original exterior system details is prohibited.
Principal Elevation Features		Existing buildings with other types of exterior skin systems shall be maintained and/or repaired or replaced with materials that match in physical composition, size, scale and proportion.
	Roofing Materials	Existing terra cotta, clay, ceramic, and similar roofing materials shall be maintained, repaired, and replaced with materials that match in physical composition, size, scale and proportion.
	Fencing	Front yard fencing is prohibited.
Off Street Parking and Loading Requirements	Parking/ Driveway	Asphalt, pavement, or permanently installed pavers are permitted. Dirt, gravel, or similarly loose pervious driveway surfaces are prohibited.

NEW DEVELOPMENT

The Woodlawn Lake Area NCD non residential design standards are intended to preserve and protect original structures, materials, profile, and form. While these standards primarily apply to rehabilitation of existing structures, design standards for new development may be created in future planning efforts to address appropriate redevelopment of the commercial corridors near the Woodlawn Lake Neighborhood Conservation District.

Page 36 November, 2010

APPENDIX B

GLOSSARY

Appendix B GLOSSARY

Accessory detached dwelling unit - A dwelling unit that is accessory, supplementary, and secondary to the principal dwelling that may be constructed as an addition to the principal structure or as an accessory to the principal structure. An accessory dwelling unit is detached from the principal dwelling.

Accessory dwelling - An accessory detached dwelling unit or an accessory apartment. Accessory dwelling standards - See § 35-371 of the UDC.

Accessory use or building - A subordinate use or building customarily incident to and located on the same lot with the main use or building. A completely new structure or new component to an existing structure.

Adjacent - Two (2) properties, lots or parcels are "adjacent" where they abut, or where they are nearby and are separated by a dissimilar type of manmade or geologic feature including but not limited to a Roadway or Street, Right-of-Way, or railroad line, or any stream, river, canal, lake, or other body of water. Adjacent may or may not imply contact but always implies absence of anything of the same kind in between.

Alley - A minor public right-of-way not intended to provide the primary means of access to the abutting lots, which is used for vehicular service access to the back or sides of properties otherwise abutting on a public street.

Alteration - (Generally, as applied to a building or structure): A change or rearrangement in the structural parts or an enlargement, whether by extending on a side or by increasing in height, or the moving from one (1) location or position to another.

Alteration - For purposes of Historic Preservation & Urban Design, Article 6, any construction or change of the exterior of a building, object, site, or structure, or of an interior space designated as a landmark. For buildings, objects, sites or structures, alteration shall include, but is not limited to, the changing of roofing or siding materials; changing, eliminating, or adding doors, door frames, windows, window frames, shutters, fences, railings, porches, balconies, signs, or other ornamentation; the changing of paint color; regrading; fill; imploding, or exploding, or other use of explosives or external forces. Alteration shall not include ordinary repair and maintenance.

Apartment - See Dwelling, multi-family.

Awnings – A roof-like cover, often of fabric, metal, or glass, designed and intended for protection from the weather or as a decorative embellishment, and which projects from a wall or roof of a structure over a window, walk, door, or the like.

Back/ Rear Yard – The area from the rear façade of the principal structure to the back (away from primary public right-of-way) property line.

Base zoning district - Any of the zoning districts established pursuant to § 35-303(a) of the UDC.

Block face - The properties abutting one (1) side of a street and laying between the two (2) nearest intersecting or intercepting streets, or nearest intersection or intercepting street and/or railroad right-of-way, undid ivied land, water course or city boundary.

Building - A structure designed, built or occupied as a shelter or roofed enclosure for persons, animals or property. For the purpose of this definition, "roof" shall include an awning or other similar coverings, whether or not permanent in nature. Without limiting the generality of the foregoing, the following shall be considered a "building": a house, barn, church, hotel, warehouse, or similar structure, or a historically related complex, such as a courthouse and jail or a house and barn.

Building Articulation – Refers to the many street frontage design elements both horizontal and vertical that help create a streetscape of interest. The appropriate scale of articulation is often a function of the size of the building and the adjacent public spaces including sidewalks, planting zones, and roadways.

Building elevation - The view of any building or other structure from any one of four sides showing features such as construction materials, design, height, dimensions, windows, doors, other architectural features, and the relationship of grade to floor level.

Building footprint - The horizontal area measured within the outside of the exterior walls of the ground floor of the main structure.

Building mass – See Mass.

Building setback line - See Setback line.

Carport - Space for the housing or storage of motor vehicles and enclosed on not more than two (2) sides by walls.

Civic buildings - Any type of public buildings including: offices, libraries, playgrounds, parks, assembly halls, police stations, fire stations.

Commercial property - A building, site, or structure whose use after rehabilitation or restoration (for ad valorem tax exemption) will be for other than residential use, i.e., for a single family, duplex, three or four family dwelling or greater for the puposes of this zoning overlay only.

Common lot line – a boundary of two adjacent parcels owned by the same person(s) or entity.

Construction - The act of adding an addition to an existing building or structure, or the erection of a new principal or accessory building or structure on a lot or property, or the addition of walks, driveways or parking lots, or the addition of appurtenances to a building or structure.

Courtyard - A space, open and unobstructed to the sky, located at or above grade level on a lot and bounded on three or more sides by the walls of a building.

Cross gabled – May have a combination of front and side gables on primary façade.

Cutoff angle - The angle formed by a line drawn from the direction of light rays at the light source and a line perpendicular to the ground from the light source, above which no light is emitted.

Demolition - The complete or partial removal of a structure from a site.

Detached structure - A structure having no party wall or common wall with another structure unless it is an accessory structure.

Development - Any man-made change in improved and unimproved real estate, including but not limited to buildings or other structures, mining, dredging, filling, grading, paving, excavation or, drilling operations or storage of equipment or materials.

District - A geographically definable area, urban or rural, possessing a significant concentration, linkage, or continuity of buildings, objects, sites, or structures united by past events or aesthetically by plan or physical development which may also comprise individual elements separated geographically but thematically linked by association or history.

Dormers – Rise up out of the roof and are often separate from the roof-to-wall junction. Dormers are classified by their roof shape (shed, hipped, gabled, flat, etc).

Driveway - Entrance to and exit from premises where it is possible to park completely off the street, and which is not open for vehicular traffic except by permission of the owner of such private property.

Driveway approach - A way or place including paving and curb returns between the street travel lanes and private property which provides vehicular access between the roadway and such private property.

Driveway, front-loaded - A driveway which begins at, or abuts, the front property line of a lot or parcel.

Duplex - See Dwelling two-family.

Dwelling, Single-Family Attached (Townhouse) - A building that has one-family dwelling units erected in a row as a singe building on adjoining lots, each being separated from the adjoining unit or units by a fire wall (constructed in accordance with city codes and ordinances), along the dividing lot line, and each such building being separated from any other building by space on all sides. Each unit maintains a separate lot.

Dwelling, Single-Family Detached - A one-family dwelling that is not attached to any other dwelling by any means and is surrounded by open space or yards.

Dwelling, two-family (duplex) - A detached house (on a platted single lot) designed for and occupied exclusively as the residence of not more than two (2) families, each living as an independent housekeeping unit.

Dwelling, three-family (triplex) - A detached house (on a platted single lot) designed for and occupied exclusively as the residence of not more than three (3) families, each living as an independent housekeeping unit.

Dwelling, four-family (quadruplexes) - A detached house with common walls between the units, designed for and occupied exclusively as the residence of not more than four (4) families, each living as an independent housekeeping unit.

Dwelling, multi-family - A dwelling or group of dwellings on one (1) lot containing separate living units for five (5) or more families, but which may have joint services or facilities.

Dwelling unit - One (1) or more rooms providing complete living facilities for one (1) family, including kitchen facilities or equipment for cooking or provisions for the same, and including room or rooms for living, sleeping, bathing and eating.

Easement - A grant of one or more of the property rights by the property owner to and/or for the use by the public, a corporation, or another person or entity.

EIFS – (Exterior Insulation and Finish Systems) provides exterior walls with as insulated finished surface, and waterproofing in an integrated composite material. EIFS is often referred to as "synthetic stucco."

Façade - The exterior wall(s) of a building exposed to public view or that wall viewed by persons not within the building.

Façade Surface Area - the measure of the exposed area of front wall(s) calculated by geometric area formula of the shapes of those exposed wall(s).

Flat roof – Roof with no slope and may terminate with or without eaves. A parapet is often present, providing a small "wall" around the perimeter of the roof line.

Fenestration - The sum of windows, doors, and other openings of a building or façade.

Floor area - The sum of the gross horizontal areas of all floors of a structure, including interior balconies and mezzanines, measured from the exterior face of exterior walls, or from the centerline of a wall separating two (2) structures. The floor area shall include the area of roofed porches having more than one (1) wall and of accessory structures on the same lot. Stairwells and elevator shafts shall be excluded.

Floor Space Index (FSI) - Floor Space Index (FSI) determines the ratio of total living space allowed on a lot or parcel relative to the size of the lot or parcel.

Front gabled – The peak or gable faces the front façade.

Front yard – The area from the front façade of the principal structure to the street or public right-of-way.

Frontage - The frontage of a parcel of land or building is that distance where a property line is common with a street right-of-way line.

Garage, private - A building or part thereof accessory to a main building and providing for the storage of automobiles and in which no occupation or business for profit is carried on, enclosed on all four (4) sides, and pierced only by windows and customary doors.

Glare - The sensation produced by luminance within the visual field that is sufficiently greater than the luminance to which the eyes are adapted to cause annoyance, discomfort, or loss in visual performance and visibility.

Glazing - the clear translucent material through which light can pass into a building through an opening in a building's exterior wall (usually a door or window), typically glass but can be made of other similar materials.

Green space - Land shown on an urban corridor site plan which may be improved or maintained in a natural state and which is reserved for preservation, recreation, or landscaping.

Half story - An uppermost story usually lighted by dormer windows, in which a sloping roof replaces the upper part of the front wall, and habitable areas on the uppermost story do not exceed a floor area derived by multiplying the floor area of the ground floor by fifty percent (50%).

Height, building - The vertical dimension measured from the average elevation of the finished lot grade at the front of the building to the highest point of ceiling of the top story in the case of a flat roof; to the deckline of a mansard roof; and to the average height between the plate and ridge of a gable, hip or gambrel roof.

Impervious cover - Roads, parking areas, buildings, pools, patios, sheds, driveways, private sidewalks, and other impermeable construction covering the natural land surface; this shall include, but not [be] limited to, all streets and pavement within the subdivision.

Infill – Development occurs on vacant or underused lots in otherwise built-up sites or areas. Infill projects can take several forms, such as a small addition in a residential backyard, or a single or multi-parcel development.

Percent impervious cover is calculated as the area of impervious cover within a lot, tract, or parcel or within the total site being developed, divided by the total area within the perimeter of such lot, tract, parcel or development. Vegetated water quality basins, vegetated swales, other vegetated conveyances for overland drainage, and public sidewalks shall not be calculated as impervious cover.

Porch – A roofed area, which may be screened, attached to or part of and with direct access to or from a structure and usually located on the front side of the structure, not to extend 50% of the front façade.

Land use category - A classification of uses as set forth in the use matrix (see key to use matrix for rules of interpretation)

Landscaping - The process or product of site development including grading, installation of plant materials and seeding of turf or ground cover.

Lot - A designated parcel or area of land established by plat to be used, developed, or built upon as a unit.

Lot, corner - A lot or parcel of land abutting upon two (2) or more streets at their intersection, or upon two (2) parts of the same street forming an interior angle of less than one hundred thirty-five (135) degrees.

Lot depth - The mean horizontal distance between the front and rear lot lines. Lot design standards - See § 35-515 of the UDC.

Lot, reversed corner - A corner lot, the rear of which abuts upon the side of another lot whether across an alley or not.

Lot width - The width of a lot at the front setback line.

Lumens – A unit used to measure the actual amount of visible light which is produced by a lamp as specified by the manufacturer. A unit of measure of the quantity of light that falls on an area of one square foot every point of which is one foot from the source of one candela. A light source of one candela emits a total of 12.57 lumens.

Manufactured home or manufactured housing - A HUD-code manufactured home. For purposes of the floodplain ordinance, a "manufactured home" means a structure transportable in one or more sections, which is built on a permanent chassis and is designed for use with or without a permanent foundation when connected to the required utilities. The term "manufactured home" does not include a "recreational vehicle".

Mass - The size, height, symmetry and overall proportion of a structure in relation to the original style and/or to surrounding structures.

Monument sign – A freestanding sign supported primarily by an internal framework or integrated into landscaping or other solid structural features other than support poles.

New construction - For the purpose of determining insurance rates, structures for which the "start of construction" commenced on or after the effective date of an initial FIRM or after December 31,1974, whichever is later, and includes any subsequent improvements to such structures. For floodplain management purposes, "new construction" means structures for which the "start of construction" commenced on or after the effective date of a floodplain management regulation adopted by a community and includes any subsequent improvements to such structures.

New development - Any new demand which increases the number of equivalent dwelling units including, but not limited to, the subdivision and/or resubdivision of land; the construction, reconstruction, redevelopment, conversion, structural alteration, relocation, or enlargement of any structure; or any use or extension of the use of land, any of which increases the number of equivalent dwelling units. [Commentary: The subdivision and/or resubdivision of land, the construction, reconstruction, redevelopment, conversion, structural alteration, relocation, or enlargement of any structure; or any use or extension of the use of land which does not increase the number of equivalent dwelling units is not considered new development and is not subject to payment of additional impact fees. However, the previous applicable impact fees must have been paid.]

Nonconforming structure - Any existing structure which was erected according to all applicable city ordinances at the time, but which does not now comply with all the regulations applicable to the district in which the structure is located.

Ordinary repair and maintenance - Any work, the purpose and effect of which is to correct any deterioration or decay of or damage to a building, object or structure or any part thereof and to restore the same, as nearly as may be practicable, to its condition prior to such deterioration, decay or damage, using the same materials or those materials available which are as close as possible to the original.

Ornamental cornices - A horizontal molded projection that crowns or completes a building or wall.

Overlay district - A zoning district established by this chapter prescribing regulations to be applied to a site in combination with a base zoning district.

Permit - A license, certificate, approval, registration, consent, permit, or other form of authorization required by law, rule, regulation, order, or ordinance that a person must obtain to perform an action or initiate, continue, or complete a project for which the permit is sought. (Source: VTCA Local Government Code § 245.001). A "development permit" includes any of the following: a subdivision plat, a conditional use permit, a building permit, or a certificate of occupancy. A "development permit" does not include a certification of completeness, a letter of certification, an amendment to the text of this chapter, or a rezoning. A determination of property status, including but not limited to, utility availability, zoning, rights under Article VII of this chapter, etc., is not a permit.

Permit rights - The right of a property owner or developer to complete a project under the rules, regulations and ordinances in effect at the time the project was initiated through a permit as herein defined. When permit rights exist for property within the boundaries of a project, ordinances passed after the date the project is initiated shall not apply to the project except as specifically provided within this section.

Pervious pavement - A pavement system with traditional strength characteristics, but which allows rainfall to percolate through it rather than running off. A permeable pavement system utilizes either porous asphalt, pervious concrete, or plastic pavers interlaid in a running bond pattern and either pinned or interlocked in place. Porous asphalt consists of an open graded course aggregate held together by asphalt with sufficient interconnected voids to provide a high rate of permeability. Pervious concrete is a discontinuous mixture of Portland cement, coarse aggregate, admixtures, and water which allow for passage of runoff and air.

Pitch - The slope of a roof as determined by the vertical rise in inches for every horizontal twelve inch (12") length (called the "run"). Pitch is expressed with the rise mentioned first and the run mentioned second. For instance, a roof with a four inch (4") rise for every horizontal foot has a 4:12 pitch.

Pedestrian walkway – Any sidewalk or walkway that is intended and suitable for pedestrian use. Any paved public or private route intended for pedestrian use, including a bicycle/pedestrian path regardless of use by other transportation.

Porch - A roofed area, which may be glazed or screened, attached to or part of and with direct access to or from a structure and usually located on the front or side of the structure.

Principal building or principal structure - A building or structure or, where the context so indicates, a group of buildings or structures, in which the principal use of a lot or parcel is conducted. This shall include any buildings which are attached to the principal structure by a covered structure.

Principal dwelling - A dwelling unit which constitutes the principal building or principal structure on a lot or parcel.

Principal elevation – The primary front façade area of the main structure; usually fronting or facing the public right-of-way (ROW).

Principal structure - See Principal building or principal structure.

Property owner - The person, entity, corporation, or partnership in whose name a certificate of occupancy issued, or the current owner of the property if a certificate of occupancy is no longer valid, or, if the current owner cannot be contacted after due diligence, the lessee/occupant of the property who is in apparent control of such property.

Proportion: The relationship of the size, shape, and location of a building element to all the other building elements.

Proposed development - The uses, structures, buildings, and/or other development proposed by an application for development approval.

Public right-of-way - A strip of land acquired by reservation, dedication, forced dedication, prescription, or condemnation and used or intended to be used, wholly or in part, as a public street, alley, walkway, drain or public utility line.

Public right-of-way (2) - An area or strip of land, either public or private, occupied or intended to be occupied by a street, walkway, railroad, utility line, drainage channel, or other similar uses.

Quadruplexes - See Dwelling four-family.

Reconstruction - The act or process of reassembling, reproducing, or replacing by new construction, the form, detail, and appearance of property and its setting as it appeared at a particular period of time by means of the removal of later work, or by the replacement of missing earlier work, or by reuse of original materials.

Rehabilitation - The act or process of returning a building, object, site, or structure to a state of utility through repair, remodeling, or alteration that makes possible an efficient contemporary use while preserving those portions or features of the building, object, site, or structure that are significant to its historical, architectural, and cultural values.

Relocation - Any change of the location of a building, object or structure in its present setting or to another setting.

Residential development - All areas zoned as "R-3", "R-4", "R-5", "R-6", "R-20", "RE", "RM-4", "RM-5", "RM-6", "MF-18", "MF-25", "MF-33", "MF-40" or "MF-50", or otherwise zoned or devoted primarily to residential use, and shall include all other areas not zoned or used primarily for commercial or industrial use.

Residential district or residential zoning district - Any of the following zoning districts: "R-3", "R-4", "R-5", "R-6", "R-20", "RE", "RM-4", "RM-5", "RM-6", "MF-18", "MF-25", "MF-33", "MF-40 or "MF-50".

Residential driveway approach - A driveway which provides access to property on which a single-family residence, duplex, or multifamily building containing five or fewer dwelling units is located.

Residential property - A building, site, or structure whose use after rehabilitation or restoration (for ad valorem tax exemption) will be for residential uses, i.e., for single family, duplex, three, or four family dwelling or more dwellings for the purposes of this zoning overlay plan only.

Residential streets - Street routes that provide access to local property owners and which connect property to the major thoroughfare or other collector street networks.

Residential structure - A single-family home, apartment house, townhouse, condominium or any type of dwelling unit.

Right-of-way - Property that is publicly owned or upon which a governmental entity has an express or implied property interest (e.g. fee title, easement, etc.) held for a public purpose. Examples of such public purpose include, by way of example and not limitation, a highway, a street, sidewalks, drainage facilities, sewerage and water facilities.

Screen - Vegetation, fence, wall, berm or a combination of any or all of these which partially or completely blocks the view of and provides spatial separation of a portion or all of a site from an adjacent property or right-of-way.

Setback - A line within a lot parallel to and measured from a corresponding lot line, establishing the minimum required yard and governing the placement of structures and uses on the lot.

Side gabled – locates the front door on the non-gabled façade.

Side yard - An area extending the depth of a lot from the front yard to the rear yard between the side lot line and the nearest principal structure.

Sidewalk - The portion of a municipal street between the curb lines or lateral lines of a roadway and the adjacent property lines that is improved and designed for or is ordinarily used for pedestrian travel. [Source: VTCA Transportation Code § 316.001]

Single-family dwelling - See Dwelling, one-family.

Single-family residential development - A development consisting of a lot or lots, containing only one dwelling unit. The dwelling unit may be detached or attached, townhouse, small lot, home, manufactured home, or mobile home.

Site - The location of a significant event, a prehistoric or historic occupation or activity, or a building, structure, or cluster, whether standing, ruined, or vanished, where the location itself maintains historical, architectural, archaeological, or cultural value regardless of the value of any existing structure.

Story - That part of a building between the surface of a floor and the ceiling immediately above.

Street-facing façade - That portion or portions of a wall of any permanent structure that is visible from and oriented parallel to a dedicated public right of way. For a structure that is not oriented parallel to the right of way, the street wall façade shall include all of the facades visible from the right of way and oriented at an angle greater than zero degrees but less than 60 degrees to the right of way.

Streetscape - The general appearance of a block or group of blocks with respect to the structures, setbacks from public rights-of-way, open space and the number and proportion of trees and other vegetation.

Structure - A walled and roofed building, including a gas or liquid storage tank, which is principally above ground, as well as a manufactured home.

Substantial improvement - Any reconstruction, rehabilitation, addition, or other improvement of a structure, the cost of which equals or exceeds 50 percent of the market value of the structure before "start of construction" of the improvement. This includes structures which have incurred "repetitive loss" or "substantial damage", regardless of the actual repair work performed. The term does not, however, include either: (1) Any project for improvement of a structure to correct existing violations of state or local health, sanitary, or safety code specifications which have been identified by the local code enforcement official and which are the minimum necessary conditions or (2) Any alteration of a "historic structure," provided that the alteration will not preclude the structure's continued designation as a "historic structure."

Subject property - The property subject to an application for development approval.

Substantial rehabilitation - Certified improvements to a historic building in which the cost of the project is equal to or greater than fifty (50) percent of the appraised pre-rehabilitation improvement value of the property and which constitutes major work on enhancing existing mechanical or structural systems that preserve the historical integrity, while extending the life of the building.

Stoop – A small open porch or paltform with steps leading up to the entrance of a building and may extend up to 6 feet from the front façade.

Transparency percentage – refers to the amount of surface area of a porch enclosure (walls or vertical surfaces) that must be constructed of trasparent materials compared to the total surface area of the enclosure.

Transparent - Capable of transmitting light in a manner which permits a person standing outside of a building to view shapes, tones, and objects inside a building. A tinted window is considered "transparent" if it meets the requirements recited herein.

Use - The purpose for which land or structures thereon is designed, arranged or intended to be occupied or used, or for which it is occupied, maintained, rented or leased.

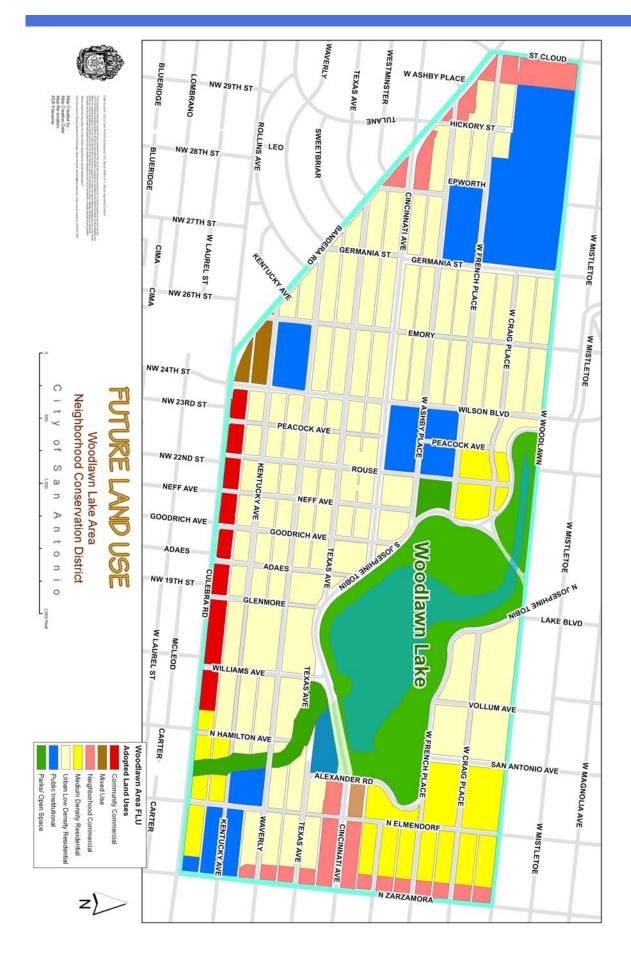
Vertical/Height – See Building height

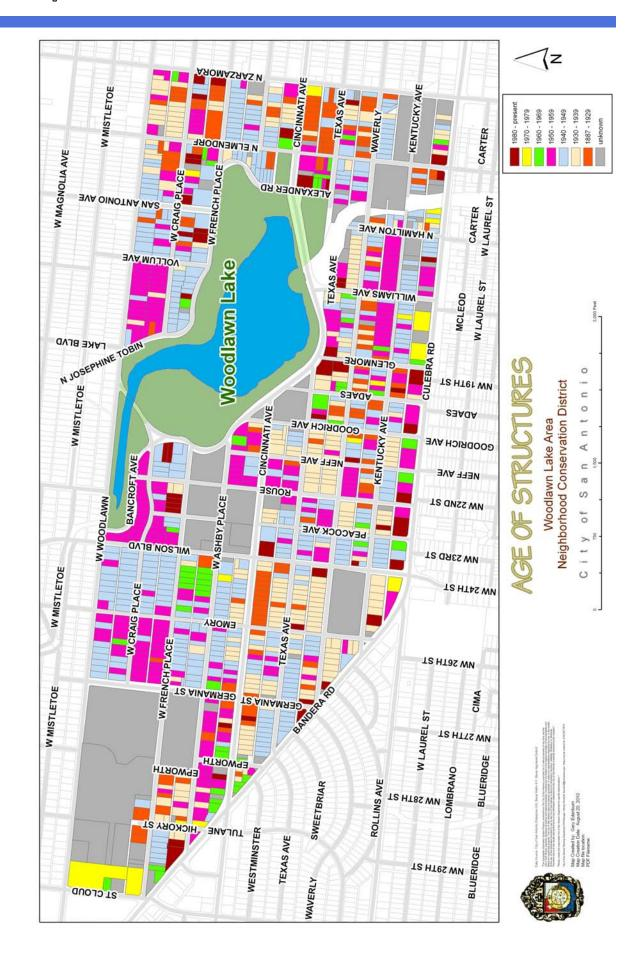
Window - An opening constructed in a wall and which admits light or air to an enclosure, is framed and spanned with glass, and which may be mounted to permit opening and closing.

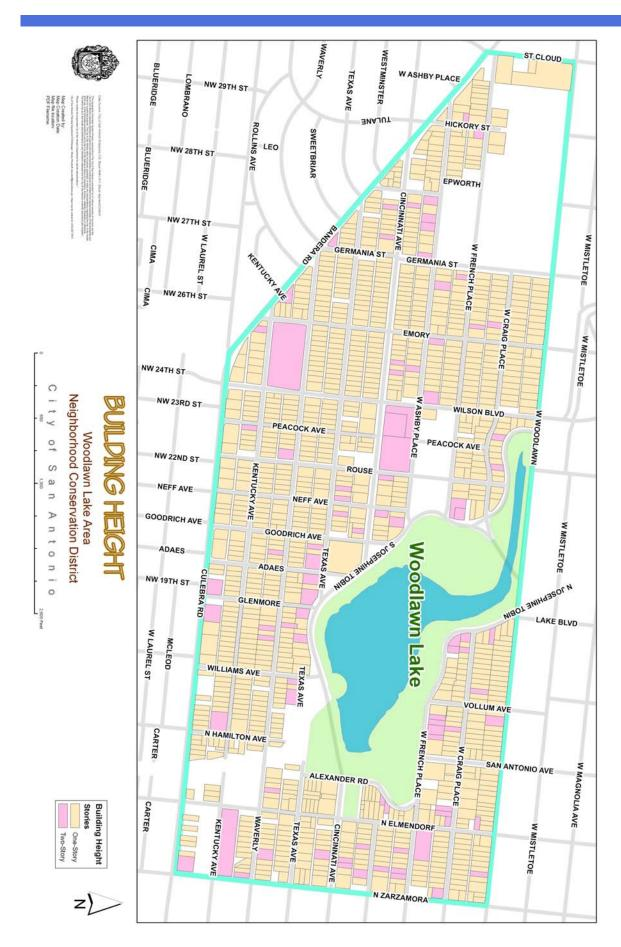
Yard - An area on a lot between the lot line and the nearest principal structure, unoccupied and unobstructed by any portion of a structure from the ground upward, except as otherwise provided in the UDC.

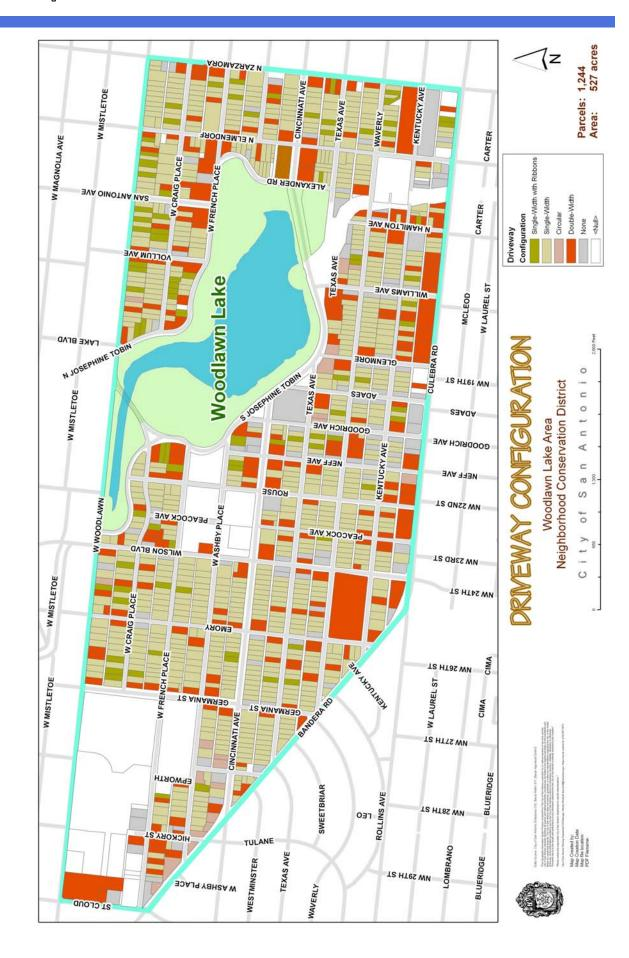
APPENDIX C

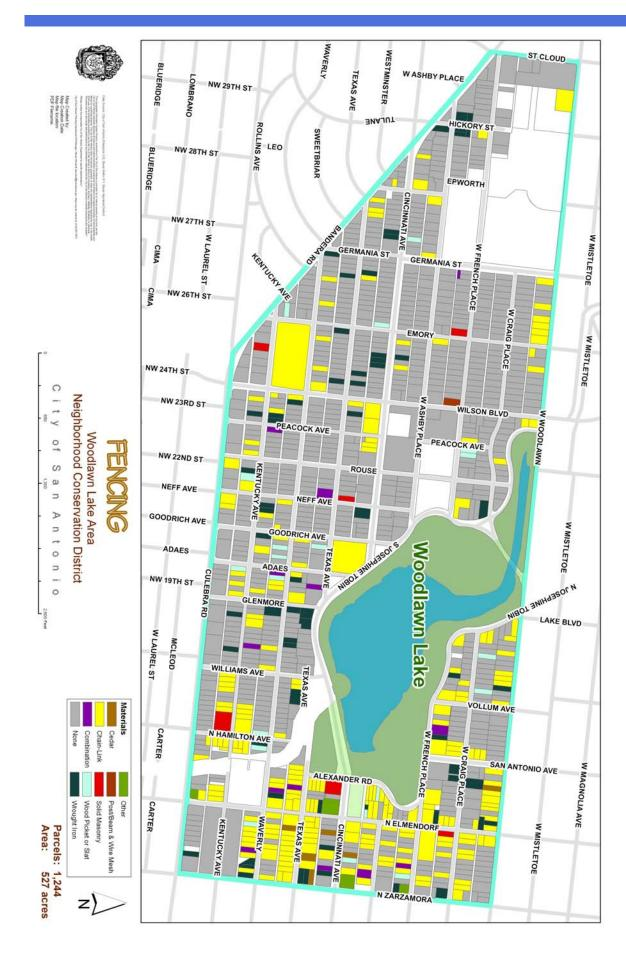
NEIGHBORHOOD CHARACTER MAPS



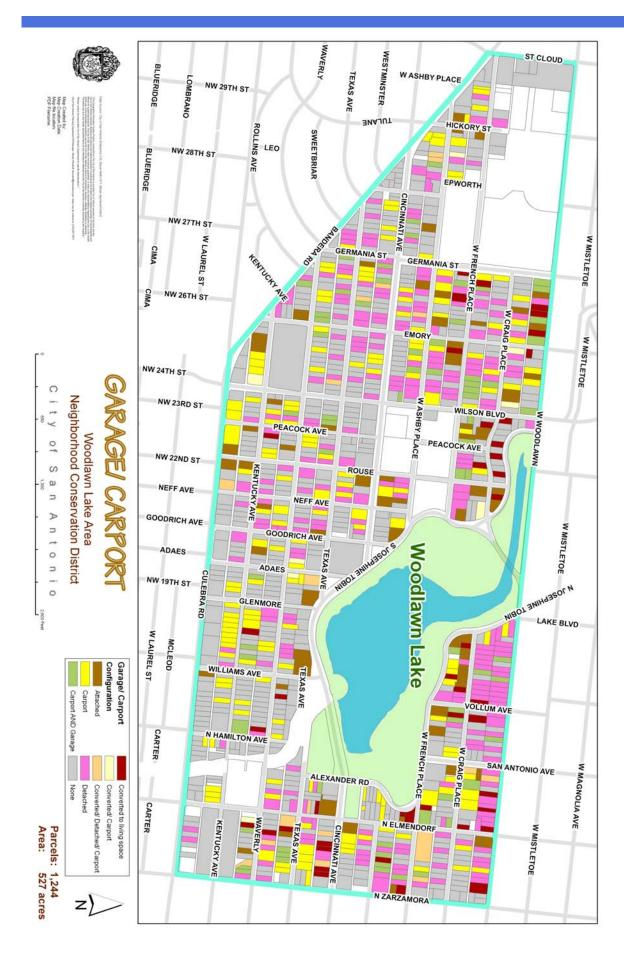


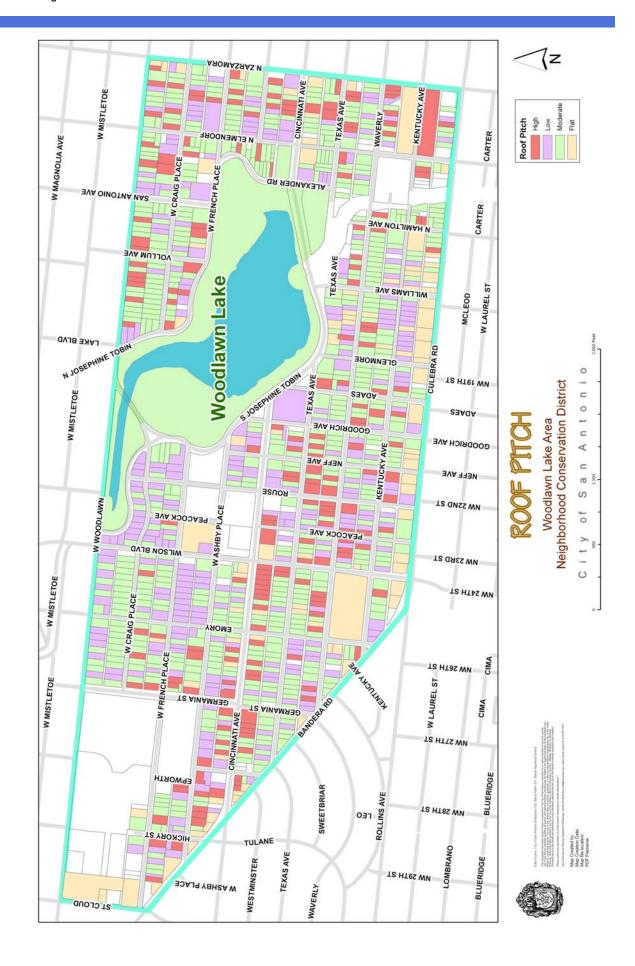




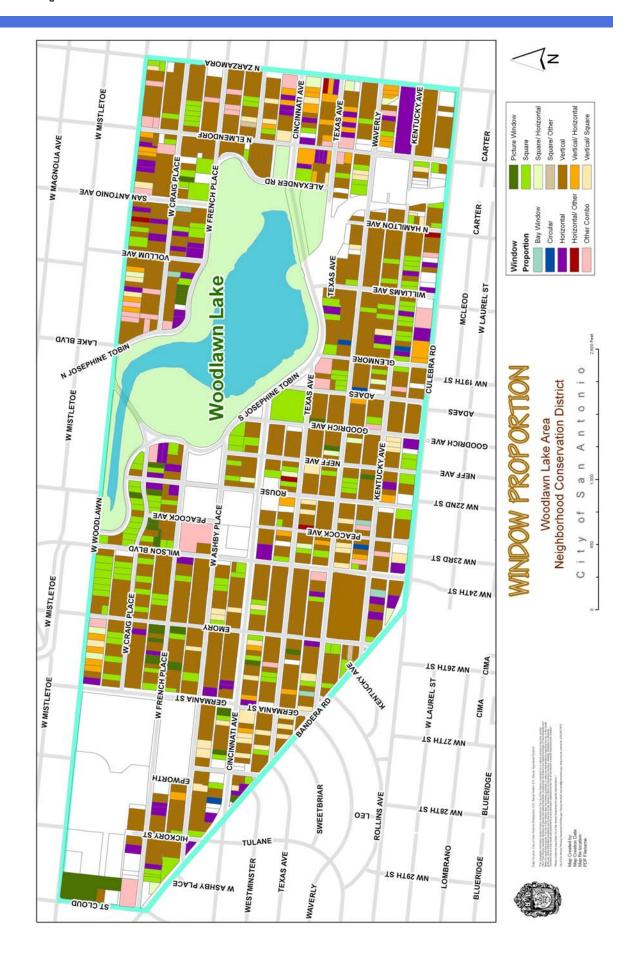












APPENDIX D

LISTING OF PROPERTY OWNERS

Property Owner	Pro	perty Address		
ABDEL QUADER IMAD	1905 CULEBRA RD	SAN ANTONIO	TX	78201
ABDO MARY J	2413 N ZARZAMORA	SAN ANTONIO	TX	78201
ABDO MARY J MRS	1706 W WOODLAWN	SAN ANTONIO	TX	78201
ABREGO MARGARITA	2046 W CRAIG PL	SAN ANTONIO	TX	78201
ACEVEDO ALBERT	1739 W CRAIG PL	SAN ANTONIO	TX	78201
ACEVEDO ALBERTO JR	1735 W CRAIG PL	SAN ANTONIO	TX	78201
ACEVEDO JESUS JR	1730 W CRAIG PL	SAN ANTONIO	TX	78201
ACEVEDO RAUL JR	942 CINCINNATI AVE	SAN ANTONIO	TX	78201
ACOSTA ESPERANZA M	1827 W FRENCH PL	SAN ANTONIO	TX	78201
ACOSTA JOSE A & DORA O & ALEJANDRA R ACOSTA	2707 W FRENCH PL	SAN ANTONIO	TX	78201
ACOSTA RAUL S & MARTHA	1932 W ASHBY PL	SAN ANTONIO	TX	78201
ACUNA PABLO A & ADRIANA				
	2827 W FRENCH PL	SAN ANTONIO	TX	78228
ADAMS SILVIA G SILVA	2810 W FRENCH PL	SAN ANTONIO	TX	78228
AE HOMES	1136 KENTUCKY AVE	SAN ANTONIO	TX	78201
AGUILAR ADAM & CHRISTINE ETAL	1843 TEXAS AVE	SAN ANTONIO	TX	78228
AGUILAR IRENE GARCIA & ANTONIO	1834 W FRENCH PL	SAN ANTONIO	TX	78201
AGUILAR LADISLADO & DORA E	2055 WAVERLY	SAN ANTONIO	TX	78228
AGUINAGA PATRICIA	2930 W ASHBY PL	SAN ANTONIO	TX	78228
AGUIRRE ALEJANDRO & MARIA	2007 N ELMENDORF	SAN ANTONIO	TX	78201
AGUIRRE RUDY & HORTENSIA	1251 WAVERLY	SAN ANTONIO	TX	78201
ALAMOMETRO PROPERTIES LLC	3219 W ASHBY PL	SAN ANTONIO	TX	78228
ALANIZ JUAN J & MARIANA	1046 WAVERLY	SAN ANTONIO	TX	78201
ALDRETE MARIA ANGELES & JOE B JR	422 E BANDERA RD	SAN ANTONIO	TX	78228
ALEJANDRO ARNOLD & MARY L	442 E BANDERA RD	SAN ANTONIO	TX	78228
ALEJOS LYDIA	2001 TEXAS AVE	SAN ANTONIO	TX	78228
ALFARO FAMILY TRUST	1814 WAVERLY	SAN ANTONIO	TX	78201
ALFARO VICTOR R & MARIA R	1810 WAVERLY	SAN ANTONIO	TX	78201
ALSTON ALONZO & MARLON ANDERSON	926 TEXAS AVE	SAN ANTONIO	TX	78201
ALVARADO FRANCISCO & ALMA	1818 WAVERLY	SAN ANTONIO	TX	78201
ALVARADO IDA	1247 KENTUCKY AVE	SAN ANTONIO	TX	78201
ALVARADO JUAN & LINDA	1946 W ASHBY PL	SAN ANTONIO	TX	78201
ALVARADO LOUIS A & VALERIE J	1001 WAVERLY	SAN ANTONIO	TX	78201
ALVAREZ FLEX M JR	1842 W CRAIG PL	SAN ANTONIO	TX	78201
ALVAREZ JOSE LUIS & MARIA	1822 KENTUCKY AVE	SAN ANTONIO	TX	78201
ALVAREZ JUAN & ROSA M	1023 WAVERLY	SAN ANTONIO	TX	78201
ALVAREZ LISA A	1606 KENTUCKY AVE	SAN ANTONIO	TX	78201
ALVAREZ, ANDRES M & JUANITA R	218 JOSEPHINE TOBIN	SAN ANTONIO	TX	78201
AMARO JULIO S	1935 CINCINNATI AVE	SAN ANTONIO	TX	78228
AMAYA ODILIA CRUZ	1043 KENTUCKY AVE	SAN ANTONIO	TX	78201
ANGUIANO JUAN A & JANIE	1710 KENTUCKY AVE	SAN ANTONIO	TX	78201
APOLINAR MARGARET	1939 CINCINNATI AVE	SAN ANTONIO	TX	78228
ARANDA CARMEN C	2729 W CRAIG PL	SAN ANTONIO	TX	78228
ARCHDIOCESE OF SAN ANTONIO	3109 W FRENCH PL	SAN ANTONIO	TX	78228
ARCHER VICTOR L & MILDRED	1919 TEXAS AVE	SAN ANTONIO	TX TV	78228
ARCINIEGA JOE F	2039 CINCINNATI AVE	SAN ANTONIO	TX	78228
ARCOS ROY F	825 TEXAS AVE	SAN ANTONIO	TX	78201

Property Owner	Prop	erty Address		
ARGUELLO JESUS M & YOLANDA	2923 W FRENCH PL	SAN ANTONIO	TX	78228
ARIZMENDI MARY LOUISE	3212 W ASHBY PL	SAN ANTONIO	TX	78228
AROCHA JUAN CARLOS F	1902 W CRAIG PL	SAN ANTONIO	TX	78201
ARREOLA SALVADOR R	1218 WAVERLY	SAN ANTONIO	TX	78201
ARREOLA SALVADOR R & ARREOLA MARIA MAGDALENA	1951 W ASHBY PL	SAN ANTONIO	TX	78201
ARTEAGA REYNALDO & JOSEFINA	2047 WAVERLY	SAN ANTONIO	TX	78228
ASSUMPTION SEMINARY	3016 W FRENCH PL	SAN ANTONIO	TX	78228
ASSUMPTION SEMINARY	2836 W WOODLAWN	SAN ANTONIO	TX	78228
ASSUMPTION SEMINARY	2836 W WOODLAWN	SAN ANTONIO	TX	78228
ASSUMPTION SEMINARY	2836 W WOODLAWN	SAN ANTONIO	TX	78228
ASSUMPTION SEMINARY	2600 W WOODLAWN	SAN ANTONIO	TX	78228
ASSUMPTION SEMINARY	2706 W WOODLAWN	SAN ANTONIO	TX	78228
AVALOS MIGUEL	1515 KENTUCKY AVE	SAN ANTONIO	TX	78201
AVERY STEPHEN I & RITA C	2119 N ELMENDORF	SAN ANTONIO	TX	78201
AYBAR LEONEL & DAISY	208 SAN ANTONIO AVE	SAN ANTONIO	TX	78201
AYERS LOWELL F & SYLVIA	2623 W FRENCH PL	SAN ANTONIO	TX	78201
AZUAJE RAFEAL & STELLA	1715 W CRAIG PL	SAN ANTONIO	TX	78201
BAGLEY ALICE G & ROGER A	1718 W WOODLAWN	SAN ANTONIO	TX	78201
BAJWA KULJINDER S	2423 N ZARZAMORA	SAN ANTONIO	TX	78201
BANDA YESSICA Y	2946 W ASHBY PL	SAN ANTONIO	TX	78228
BARAY EVELYN Z	1819 TEXAS AVE	SAN ANTONIO	TX	78228
BARBOSA CARMEN G FAMILY PARTNERSHIP LTD	2021 TEXAS AVE	SAN ANTONIO	TX	78228
BARNETTE PAUL W	2946 W FRENCH PL	SAN ANTONIO	TX	78228
BARRANCO ARTURO A	1946 CINCINNATI AVE	SAN ANTONIO	TX	78228
BARRERA FRED & WF	1818 W WOODLAWN	SAN ANTONIO	TX	78201
BARRERA JAVIER & REYES DIANA M	1823 CULEBRA RD	SAN ANTONIO	TX	78201
BARRERA RUBEN R & CARMEN M	1915 W CRAIG PL	SAN ANTONIO	TX	78201
BARRIENTES PEARLA A & VICTOR D RODRIGUEZ	3220 W ASHBY PL	SAN ANTONIO	TX	78228
BARRIENTES VANESSA E	1823 W FRENCH PL	SAN ANTONIO	TX	78201
BARRIOS JORGE H & BARRIOS ENRIQUE	1129 CULEBRA RD	SAN ANTONIO	TX	78201
BARROSO AARON D	930 TEXAS AVE	SAN ANTONIO	TX	78201
BARTLETT CRAIG	2935 W ASHBY PL	SAN ANTONIO	TX	78228
BEASLEY RICHARD L	1919 N ELMENDORF	SAN ANTONIO	TX	78201
BEISSNER MARK	124 ST CLOUD ST	SAN ANTONIO	TX	78228
BELFI INVESTMENT GROUP LLC	1601 WAVERLY	SAN ANTONIO	TX	78201
BENAVIDES DAVID & JOSEPHINE	622 JOSEPHINE TOBIN	SAN ANTONIO	TX	78201
BENJAMIN JOSEPH C	1701 WAVERLY	SAN ANTONIO	TX	78201
BENKE GERALDINE L & BETTY JO BAYER	1707 KENTUCKY AVE	SAN ANTONIO	TX	78201
BERMEA ROGELIO	1802 W FRENCH PL	SAN ANTONIO	TX	78201
BERTRAND NICK C & DIANE	1403 CULEBRA RD	SAN ANTONIO	TX	78201
BETANCOURT JOEL	3232 W FRENCH PL 1	SAN ANTONIO	TX	78228
BEXAR RENTAL PROPERTIES L P	1038 KENTUCKY AVE	SAN ANTONIO	TX	78201
BHAGAT ANSUYA GOPAL	2015 CULEBRA RD	SAN ANTONIO	TX	78201
BIRD RONALD C & CARLA	1406 TEXAS AVE	SAN ANTONIO	TX	78201
BIRRUETA MANUEL C & MARIA	205 SAN ANTONIO AVE	SAN ANTONIO	TX	78201
BLANCO CRISTOBAL & MARIA	1507 TEXAS AVE	SAN ANTONIO	TX	78201
BLOHM LIVING TRUST	2701 W CRAIG PL	SAN ANTONIO	TX	78228

Property Owner	Pro	perty Address		
BONO MARISA	2709 W CRAIG PL	SAN ANTONIO	TX	78228
BOOTH RESIDENCE SAN ANTONIO INC	W CINCINNATI AVE	SAN ANTONIO	TX	78201
BOTELLO ROGELIO V & ORALIA	2411 N ZARZAMORA	SAN ANTONIO	TX	78201
BRANHAM DAVID	3110 W FRENCH PL	SAN ANTONIO	TX	78228
BRIDGES LOUISE L & LEAL LOURDES ETAL	1507 CINCINNATI AVE	SAN ANTONIO	TX	78201
BRINK A M & AURELIA	2630 W ASHBY PL	SAN ANTONIO	TX	78201
BRISENO JOSE	1714 N HAMILTON AVE	SAN ANTONIO	TX	78201
BROWN SABRINA S	1807 WAVERLY	SAN ANTONIO	TX	78201
BRUN ALFONSO J & SONIA Y	2005 N ZARZAMORA	SAN ANTONIO	TX	78201
BURKS JANIE	851 TEXAS AVE	SAN ANTONIO	TX	78201
BURKS JIMMY D & CLEMENTINA	933 WAVERLY	SAN ANTONIO	TX	78201
BUTCHER MARIA L	1615 TEXAS AVE	SAN ANTONIO	TX	78201
CABRERA ADOLFO	2115 N ELMENDORF	SAN ANTONIO	TX	78201
CABRERA ADOLFO & ELVIRA R	2115 N ELMENDORF	SAN ANTONIO	TX	78201
CADENA DOROTHY MAXINE	1801 N HAMILTON AVE	SAN ANTONIO	TX	78201
CADENA HOMER JR & ANNIE A	1239 WAVERLY	SAN ANTONIO	TX	78201
CALDERON LAURA A	2007 W CRAIG PL	SAN ANTONIO	TX	78201
CALVO RICARDO T & JESSICA G REYNA	1846 TEXAS AVE	SAN ANTONIO	TX	78228
CAMPA RICARDO A	1905 TEXAS AVE	SAN ANTONIO	TX	78228
CAMPA RICARDO A	1901 TEXAS AVE	SAN ANTONIO	TX	78228
CAMPBELL FRANK D & JO NELL	2034 W WOODLAWN	SAN ANTONIO	TX	78201
CAMPOS ALICE L/E CHARLES & DIANE LUEVANO	3246 W ASHBY PL	SAN ANTONIO	TX	78228
CAMPOS PAUL & TRINIDAD	2515 W CRAIG PL	SAN ANTONIO	TX	78201
CAMPOS PHILIP & LUCILLE	2714 W CRAIG PL	SAN ANTONIO	TX	78228
CANTU GUILLERMO JR & BEATRIZ	1518 KENTUCKY AVE	SAN ANTONIO	TX	78201
CANTU ROBERT LOZANO	2942 W FRENCH PL	SAN ANTONIO	TX	78228
CANTU ROBERTO G & MARIA V	1051 WAVERLY	SAN ANTONIO	TX	78201
CAPRO INVESTMENTS LLC	408 PEACOCK	SAN ANTONIO	TX	78201
CARDENAS AURORA M	1524 CINCINNATI AVE	SAN ANTONIO	TX	78201
CARDENAS MARGARET S	1503 TEXAS AVE	SAN ANTONIO	TX	78201
CARDENAS MARY LAMB L/E CARDOSO REBECCA L	1615 CINCINNATI AVE	SAN ANTONIO	TX	78201
CARDONA JACINTO J & IRMA	1915 CINCINNATI AVE	SAN ANTONIO	TX	78228
CARMONA MARGARITA C c/o BRUCE ROBERTSON JR	2127 CINCINNATI AVE	SAN ANTONIO	TX	78228
CARMONA MARGARITA C c/o BRUCE ROBERTSON JR	2134 CINCINNATI AVE	SAN ANTONIO	TX	78228
CARMONA MARGARITA C c/o BRUCE ROBERTSON JR	2051 WAVERLY	SAN ANTONIO	TX	78228
CARMONA RAUL R	1830 W FRENCH PL	SAN ANTONIO	TX	78201
CARRANZA JANIE H	1935 W ASHBY PL	SAN ANTONIO	TX	78201
CARRION HECTOR R & ETAL c/o EDWARD CARRION	2018 W WOODLAWN	SAN ANTONIO	TX	78201
CASANOVA DAVID R	1609 KENTUCKY AVE	SAN ANTONIO	TX	78201
CASANOVA JOE R JR & BELEN Y	1303 KENTUCKY AVE	SAN ANTONIO	TX	78201
CASAREZ CARLOS & FLORENCE S	2014 TEXAS AVE	SAN ANTONIO	TX	78228
CASAREZ ROBERTO B & BASILIA	808 TEXAS AVE	SAN ANTONIO	TX	78201
CASIAS ANDRES	1844 W FRENCH PL	SAN ANTONIO	TX	78201
CASIAS THOMAS A & AUDREY	3116 W ASHBY PL	SAN ANTONIO	TX	78228
CASILLAS ABEL & CASILLAS RENE	1123 CULEBRA RD	SAN ANTONIO	TX	78201

Property Owner	Pr	operty Address		
CASILLAS JONAS CHARLES	910 TEXAS AVE	SAN ANTONIO	TX	78201
CASTANEDA HECTOR	1919 CINCINNATI AVE	SAN ANTONIO	TX	78228
CASTANEDA HECTOR N TRUST	1805 W CRAIG PL	SAN ANTONIO	TX	78201
CASTANEDA HECTOR N TRUST	1801 W CRAIG PL	SAN ANTONIO	TX	78201
CASTANO JULIA O	1840 W FRENCH PL	SAN ANTONIO	TX	78201
CASTELLANO ALFRED	1801 W FRENCH PL	SAN ANTONIO	TX	78201
CASTELLANO BERNARDO P & ESTELA	1142 WAVERLY	SAN ANTONIO	TX	78201
CASTELLANO JOSEPH A	1411 TEXAS AVE	SAN ANTONIO	TX	78201
CASTELLANOS ARTURO & MARIA G	1711 WAVERLY	SAN ANTONIO	TX	78201
CASTILLO ANTONIO S & LETICIA M	1042 TEXAS AVE	SAN ANTONIO	TX	78201
CASTILLO FRANK M & NORA V	2725 W CRAIG PL	SAN ANTONIO	TX	78228
CASTILLO JESSE & STELLA	250 JOSEPHINE TOBIN	SAN ANTONIO	TX	78201
CASTILLO JESSE & STELLA	1610 TEXAS AVE	SAN ANTONIO	TX	78201
CASTILLO JESSE & STELLA	1024 CINCINNATI AVE	SAN ANTONIO	TX	78201
CASTILLO JESSE & STELLA D	311 WILSON	SAN ANTONIO	TX	78228
CASTILLO JESSE & STELLA D	3001 WILLIAMS AVE	SAN ANTONIO	TX	78201
CASTILLO JESSE & STELLA D	234 JOSEPHINE TOBIN	SAN ANTONIO	TX	78201
CASTILLO JOEL & JULIETA	2402 W WOODLAWN	SAN ANTONIO	TX	78228
CASTILLO JOEL & JULIETA	2327 N ZARZAMORA	SAN ANTONIO	TX	78201
CASTILLO JOSE LUIS & MARIA ELIA	2123 CINCINNATI AVE	SAN ANTONIO	TX	78228
CASTILLON DOLORES M	430 JOSEPHINE TOBIN	SAN ANTONIO	TX	78201
CASTRO AURORA G	3106 W FRENCH PL	SAN ANTONIO	TX	78228
CASTRO JACQUELINE A & AURORA G CASTRO	3108 W FRENCH PL	SAN ANTONIO	TX	78228
CAVAZOS BALDOMERO JR	2003 CULEBRA RD	SAN ANTONIO	TX	78201
CAZARES IGNACIO JR	1235 WAVERLY	SAN ANTONIO	TX	78201
CELIS GEORGE	2211 CINCINNATI AVE	SAN ANTONIO	TX	78228
CERNA GERALD & NORMA	1938 W WOODLAWN	SAN ANTONIO	TX	78201
CERVANTES JAVIER	1206 WAVERLY	SAN ANTONIO	TX	78201
CERVANTES JUAN A & NORA C	3212 W FRENCH PL	SAN ANTONIO	TX	78228
CERVANTES MICHAEL RAY	3238 W ASHBY PL	SAN ANTONIO	TX	78228
CHAPA GLORIA D EMETERIA	1407 KENTUCKY AVE	SAN ANTONIO	TX	78201
CHARLES JOE & RITA RAMIREZ	1618 WAVERLY	SAN ANTONIO	TX	78201
CHAVEZ CONSUELO F	1914 CINCINNATI AVE	SAN ANTONIO	TX	78228
CHAVEZ GLORIA	1503 KENTUCKY AVE	SAN ANTONIO	TX	78201
CHAVEZ GUADALUPE	1510 KENTUCKY AVE	SAN ANTONIO	TX	78201
CHAVEZ JOE R & M GUADALUPE	2039 WAVERLY	SAN ANTONIO	TX	78228
CHAVIRA REBECCA	1323 WAVERLY	SAN ANTONIO	TX	78201
CHELSEA INVESTMENTS LLC	1840 TEXAS AVE	SAN ANTONIO	TX	78228
CHINCANCHAN BEZALEEL	319 GLENMORE	SAN ANTONIO	TX	78201
CIGARROA JOSE A & KIM N	3305 W ASHBY PL	SAN ANTONIO	TX	78228
CINCINNATI BUILDING LLC	1000 CINCINNATI AVE	SAN ANTONIO	TX	78201
CINCINNATI BUILDING LLC	CINCINNATI AVE	SAN ANTONIO	TX	78201
CINCINNATI BUILDING LLC ATT: RAMON CHARLES S		SAN ANTONIO	TX	78201
CIRILLI GUERINO	1746 W WOODLAWN	SAN ANTONIO	TX	78201
CIRILLI GUERINO	1746 W WOODLAWN	SAN ANTONIO	TX	78201

Property Owner	F	Property Address		
CITY OF SAN ANTONIO	GOODRICH AVE	SAN ANTONIO	TX	78201
CITY OF SAN ANTONIO	ALEXANDER	SAN ANTONIO	TX	78201
CITY OF SAN ANTONIO	2034 WAVERLY	SAN ANTONIO	TX	78201
CITY OF SAN ANTONIO	1954 KENTUCKY AVE	SAN ANTONIO	TX	78201
CITY OF SAN ANTONIO	138 JOSEPHINE TOBIN	SAN ANTONIO	TX	78201
CITY OF SAN ANTONIO	1107 CULEBRA RD	SAN ANTONIO	TX	78201
CITY OF SAN ANTONIO	1103 CINCINNATI AVE	SAN ANTONIO	TX	78201
CITY OF SAN ANTONIO	1035 WAVERLY	SAN ANTONIO	TX	78201
CITY OF SAN ANTONIO	1015 CINCINNATI AVE	SAN ANTONIO	TX	78201
CLYDE JACOB	2618 W ASHBY PL	SAN ANTONIO	TX	78201
COLLADO ARGELIA D EST OF	2014 W WOODLAWN	SAN ANTONIO	TX	78201
COLLAZO ESTHER N	1731 W CRAIG PL	SAN ANTONIO	TX	78201
CONDE ESTHER R & ZARAGOZA R FORE	3249 W ASHBY PL	SAN ANTONIO	TX	78228
CONGREGACION VIDA NUEVA	1323 KENTUCKY AVE	SAN ANTONIO	TX	78201
CONTRERAS FLORENTINO & ROSA	922 TEXAS AVE	SAN ANTONIO	TX	78201
CONTRERAS FLORENTINO & ROSA	918 TEXAS AVE	SAN ANTONIO	TX	78201
CORDOVA RAFAEL S	1847 TEXAS AVE	SAN ANTONIO	TX	78228
CORNELIUS JOHN HENRY	1947 TEXAS AVE	SAN ANTONIO	TX	78228
CORONA LIDIA L	1127 KENTUCKY AVE	SAN ANTONIO	TX	78201
CORONADO ROGACIANO M & DIANA D	1302 KENTUCKY AVE	SAN ANTONIO	TX	78201
CORREA IRMA V	1724 W CRAIG PL	SAN ANTONIO	TX	78201
CORREA IRMA V	1718 W CRAIG PL	SAN ANTONIO	TX	78201
CORTEZ HENRY	1027 WAVERLY	SAN ANTONIO	TX	78201
CORTINAS LOUIS C & ALICE	2706 W CRAIG PL	SAN ANTONIO	TX	78228
COULTRESS ISABEL NAVARRO	1915 WAVERLY	SAN ANTONIO	TX	78228
COUSINS STEPHENIA A	1826 W FRENCH PL	SAN ANTONIO	TX	78201
COX REBECCA & CYNTHIA LYNNE	1803 WAVERLY	SAN ANTONIO	TX	78201
COX TRUMAN E & DARLYNE D	2060 W WOODLAWN	SAN ANTONIO	TX	78201
CROUCH YOLANDA	932 WAVERLY	SAN ANTONIO	TX	78201
CRUZ BETTY J	1938 TEXAS AVE	SAN ANTONIO	TX	78228
CRUZ DAVID Z	1802 WAVERLY	SAN ANTONIO	TX	78201
CUELLAR JACOB & ISABEL	111 JOSEPHINE TOBIN	SAN ANTONIO	TX	78201
CUEVA MARIA DE JESUS	1226 KENTUCKY AVE	SAN ANTONIO	TX	78201
CUEVAS CYNTHIA	1339 CULEBRA RD	SAN ANTONIO	TX	78201
CURIEL MARY G	1806 KENTUCKY AVE	SAN ANTONIO	TX	78201
CURRIE LIVING TRUST	155 JOSEPHINE TOBIN	SAN ANTONIO	TX	78201
CUSTODY OF OUR LADY OF GUADALUPE INC	1118 KENTUCKY AVE	SAN ANTONIO	TX	78201
CUSTODY OF OUR LADY OF GUADALUPE INC	1104 KENTUCKY AVE	SAN ANTONIO	TX	78201
D & L PROPERTIES	1621 CULEBRA RD	SAN ANTONIO	TX	78201
DALLO DEBORAH AIDE	1110 WAVERLY	SAN ANTONIO	TX	78201
DALLO JOSE F & DEBORAH A	1420 KENTUCKY AVE	SAN ANTONIO	TX	78201
DAVALOS & ASSOC INC	1948 KENTUCKY AVE	SAN ANTONIO	TX	78228
DAVALOS & ASSOC INC	1940 KENTUCKY AVE	SAN ANTONIO	TX	78228
DAVALOS PAUL E	939 WAVERLY	SAN ANTONIO	TX	78201
DAVALOS PAUL E	1019 WAVERLY	SAN ANTONIO	TX	78201

Property Owner	Pro	perty Address		
DAVILA MICHAEL W	2424 W WOODLAWN	SAN ANTONIO	TX	78228
DAVILA MICHAEL W	2418 W WOODLAWN	SAN ANTONIO	TX	78228
DAVILA RAQUEL M & RODRIGUEZ JULIA R, ARTUR U TREVINO L/E	2510 W WOODLAWN	SAN ANTONIO	TX	78228
DAVILA VANESSA	1236 WAVERLY	SAN ANTONIO	TX	78201
DAVIS RICKEY	2846 W FRENCH PL	SAN ANTONIO	TX	78228
DE LA GARZA LORENZO & CANDALARIA	1942 CINCINNATI AVE	SAN ANTONIO	TX	78228
DE LA ROSA GILBERTO A & ISIDRA	1415 TEXAS AVE	SAN ANTONIO	TX	78201
DE LUNA HERMINIA	2634 W CRAIG PL	SAN ANTONIO	TX	78228
DELA GARZA LORENZO R & CANDELARIA	2915 W ASHBY PL	SAN ANTONIO	TX	78228
DELAORUZ MARIA I L/E PATRICIA D MALDONADO	1231 KENTUCKY AVE	SAN ANTONIO	TX	78201
DELACRUZ MARY MARGARET	2504 W CRAIG PL	SAN ANTONIO	TX	78201
DELAGARZA OSVALDO & LETICIA	206 JOSEPHINE TOBIN	SAN ANTONIO	TX	78201
DELAGARZA RACHEL & MALDONADO ROBERT	1522 TEXAS AVE	SAN ANTONIO	TX	78201
DELAGARZA SERVANDO & AMELIA	2719 W FRENCH PL	SAN ANTONIO	TX	78201
DELAHAYA CHRISTINA & DELAHAYA THERESA	2038 W WOODLAWN	SAN ANTONIO	TX	78201
DELEON DAVID	935 WAVERLY	SAN ANTONIO	TX	78201
DELEON ROSA JEANETTE	502 GERMANIA ST	SAN ANTONIO	TX	78228
DELGADO BENITO JR VERA M DELGADO L/E	814 TEXAS AVE	SAN ANTONIO	TX	78201
DELGADO ROGELIO & MAMIE G	902 WAVERLY	SAN ANTONIO	TX	78201
DELOSSANTOS PEDRO	121 JOSEPHINE TOBIN	SAN ANTONIO	TX	78201
DELOSSANTOS ROLAND R & IRENE C	2558 W WOODLAWN	SAN ANTONIO	TX	78228
DENA JOSE DANIEL & NORMA	923 CINCINNATI AVE	SAN ANTONIO	TX	78201
DEVALOS JOE G & JOSIE V	1722 TEXAS AVE	SAN ANTONIO	TX	78201
DEWO LLC	2119 CULEBRA RD	SAN ANTONIO	TX	78228
DIAB AHED YOUSEF & MAYADA	955 CINCINNATI AVE	SAN ANTONIO	TX	78201
DIAZ ALMA LEONOR & BOBBY MARTINEZ	1410 KENTUCKY AVE	SAN ANTONIO	TX	78201
DIAZ ANTONIO & JESUSITA	1818 W FRENCH PL	SAN ANTONIO	TX	78201
DIAZ AURORA A	2028 WAVERLY	SAN ANTONIO	TX	78228
DIAZ GLORIA C	2115 CINCINNATI AVE	SAN ANTONIO	TX	78228
DIAZ GLORIA G & JOANN	1714 CINCINNATI AVE	SAN ANTONIO	TX	78201
DIEBEL SHAWN & BRENDA	2115 N ELMENDORF	SAN ANTONIO	TX	78201
DISCALCED CARMELITE FATHERS- LITTLE FLOWER ELEM/MID	905 KENTUCKY AVE	SAN ANTONIO	TX	78201
DISCALCED CARMELITE FATHERS OF SAN ANTONIO	926 WAVERLY	SAN ANTONIO	TX	78201
DISCALCED CARMELITE FATHERS OF SAN ANTONIO	950 WAVERLY	SAN ANTONIO	TX	78201
DISCALCED CARMELITE FATHERS- OUR LADY OF MT CARMEL & ST	1715 N ZARZAMORA	SAN ANTONIO	TX	78201
DISCALCED CARMLITE FATHERS OF SAN ANTONIO	1111 CULEBRA RD	SAN ANTONIO	TX	78201
DISCALCED FATHERS OF S A	1119 CULEBRA RD	SAN ANTONIO	TX	78201
DIVINE REDEEMER UNITED PRESBYTERIAN CHURCH	2947 W FRENCH PL	SAN ANTONIO	TX	78228
DOLAN KEVIN F & VICTORIA G	2919 W ASHBY PL	SAN ANTONIO	TX	78228
DOMINGUEZ JOSE D	1015 WAVERLY	SAN ANTONIO	TX	78201
DOUGLAS ARMANDINA	1716 W CRAIG PL	SAN ANTONIO	TX	78201
DOVALINA MIGUEL ANGEL & OLGA V	1721 KENTUCKY AVE	SAN ANTONIO	TX	78201
DOWNING ROBERT F & LYDIA V	2022 CINCINNATI AVE	SAN ANTONIO	TX	78228
DREAM HOME RENOVATORS LLC	2325 N ELMENDORF	SAN ANTONIO	TX	78201
DULANEY CARMEN M	3032 W ASHBY PL	SAN ANTONIO	TX	78228

Property Owner	F	Property Address		
DURAN BONIFACIO & MARTHA A	1314 KENTUCKY AVE	SAN ANTONIO	TX	78201
DURAN FAMILY LIMITED PARTNERSHIP	1706 W CRAIG PL	SAN ANTONIO	TX	78201
EDEN RITA V	1939 TEXAS AVE	SAN ANTONIO	TX	78228
EGAN MIKE O & MARIA DE JESUS	930 CINCINNATI AVE	SAN ANTONIO	TX	78201
EHRLICH GLORIA ETAL	1912 KENTUCKY AVE	SAN ANTONIO	TX	78228
ELIZONDO IGNACIO F & GENOVEVA	1603 KENTUCKY AVE	SAN ANTONIO	TX	78201
ELIZONDO LISA ANN	1901 W CRAIG PL	SAN ANTONIO	TX	78201
ELIZONDO ROBERT A & ALICE L	1843 W CRAIG PL	SAN ANTONIO	TX	78201
ELIZONDO VIRGILIO	2027 W FRENCH PL	SAN ANTONIO	TX	78201
ELIZONDO WILLIAM R	2219 CINCINNATI AVE	SAN ANTONIO	TX	78228
ENG ROBERT & F K C	1708 W CRAIG PL	SAN ANTONIO	TX	78201
ENTRUST IRA ADMINSTRATION LLC	2028 W WOODLAWN	SAN ANTONIO	TX	78201
EPSTEIN MEYER EST OF c/o JEROME EPSTEIN ET AL	1016 KENTUCKY AVE	SAN ANTONIO	TX	78201
EPSTEIN MEYER EST OF c/o JEROME EPSTEIN ET AL	1014 KENTUCKY AVE	SAN ANTONIO	TX	78201
ESCALERA ARMANDO P	1910 W WOODLAWN	SAN ANTONIO	TX	78201
ESCOBEDO DOLORES M	2508 W CRAIG PL	SAN ANTONIO	TX	78201
ESCOBEDO JOSE F J & BERTHA	1221 KENTUCKY AVE	SAN ANTONIO	TX	78201
ESPINOZA ORALIA V	1931 W ASHBY PL	SAN ANTONIO	TX	78201
ESQUIVEL ERNEST & YOLANDA	1607 WAVERLY	SAN ANTONIO	TX	78201
ESSEX KATHLEEN J	2627 W CRAIG PL	SAN ANTONIO	TX	78228
ESTEBAN NELVIN A & JESSICA	1238 WAVERLY	SAN ANTONIO	TX	78201
ESTRADA AMADOR REY SR	2923 W ASHBY PL	SAN ANTONIO	TX	78228
ESTRADA CYNTHIA	1047 WAVERLY	SAN ANTONIO	TX	78201
ESTRADA FELIPE	1419 TEXAS AVE	SAN ANTONIO	TX	78201
ESTRADA TOMAS P & GUADALUPE	1922 W WOODLAWN	SAN ANTONIO	TX	78201
ESTRADA YOLANDA H	1521 CINCINNATI AVE	SAN ANTONIO	TX	78201
ESTRELLO ANTONIO & FRANCES	2303 W CRAIG PL	SAN ANTONIO	TX	78201
ET 1540 LLC c/o WEBER MARK	220 ALEXANDER	SAN ANTONIO	TX	78201
E-Z WASH INC	1818 CINCINNATI AVE	SAN ANTONIO	TX	78201
FARIAS DIANA PEREZ	2023 WAVERLY	SAN ANTONIO	TX	78228
FELAN JOSE & MARIA D	1311 KENTUCKY AVE	SAN ANTONIO	TX	78201
FERMIN LORENA P	1934 W CRAIG PL	SAN ANTONIO	TX	78201
FERNANDEZ ARTHUR	1406 KENTUCKY AVE	SAN ANTONIO	TX	78201
FERNANDEZ ARTHUR JR	1402 KENTUCKY AVE	SAN ANTONIO	TX	78201
FERNANDEZ DAVID G & GREGORY & LISA	3231 W ASHBY PL	SAN ANTONIO	TX	78228
FERNANDEZ JESSE DANIEL	3102 W FRENCH PL	SAN ANTONIO	TX	78228
FERNANDEZ RALPH & GUADALUPE	2405 N ELMENDORF	SAN ANTONIO	TX	78201
FERNANDEZ ROGER & JESSE DANIEL	3225 W ASHBY PL	SAN ANTONIO	TX	78228
FERNANDEZ RUDY C	2409 W CRAIG PL	SAN ANTONIO	TX	78201
FERNANDEZ SANDRA T	2843 W FRENCH PL	SAN ANTONIO	TX	78228
FERRAN ROSALIE L	1501 CINCINNATI AVE	SAN ANTONIO	TX	78201
FIGUEROA JUAN R	1910 CINCINNATI AVE	SAN ANTONIO	TX	78228
FLORES ALFREDO JR & LISA GONZALES	1926 TEXAS AVE	SAN ANTONIO	TX	78228
FLORES ANGELITA M	1122 KENTUCKY AVE	SAN ANTONIO	TX	78201
FLORES BERNABE G JR	1802 TEXAS AVE	SAN ANTONIO	TX	78228

Property Owner	Pro	perty Address		
FLORES BERNABE G JR	1806 TEXAS AVE	SAN ANTONIO	TX	78228
FLORES GREGORIO C & JESUSA R PENA	2603 W CRAIG PL	SAN ANTONIO	TX	78228
FLORES HONORIO C & JUANA R MENDEZ	1927 W ASHBY PL	SAN ANTONIO	TX	78201
FLORES HUMBERTO & LYDIA M	2235 CINCINNATI AVE	SAN ANTONIO	TX	78228
FLORES HUMBERTO R & IRMA	1947 CINCINNATI AVE	SAN ANTONIO	TX	78228
FLORES JESUS M & ELODIA M	1812 W WOODLAWN	SAN ANTONIO	TX	78201
FLORES JOSE G & REBECA P	1819 W FRENCH PL	SAN ANTONIO	TX	78201
FLORES JOSEPHINE	1710 WAVERLY	SAN ANTONIO	TX	78201
FLORES JUAN I	2037 TEXAS AVE	SAN ANTONIO	TX	78228
FLORES JUAN I	710 WILSON	SAN ANTONIO	TX	78201
FLORES JUAN R	1207 WAVERLY	SAN ANTONIO	TX	78201
FLORES JUANITA GARZA ET AL	2947 W ASHBY PL	SAN ANTONIO	TX	78228
FLORES MARK	1219 WAVERLY	SAN ANTONIO	TX	78201
FLORES OSWALD G & TOMASA G L/E	1230 KENTUCKY AVE	SAN ANTONIO	TX	78201
FLORES PATRICK F	3126 W ASHBY PL	SAN ANTONIO	TX	78228
FLORES WENCESLAO B & DELIA	1502 KENTUCKY AVE	SAN ANTONIO	TX	78201
FONSECA MERCEDES M	1938 W ASHBY PL	SAN ANTONIO	TX	78201
FONSECA MIGUEL A	2402 W CRAIG PL	SAN ANTONIO	TX	78201
FRANCESCO PHILIP	2835 W FRENCH PL	SAN ANTONIO	TX	78228
FREEMAN HENRIETTA & FREEMAN ROBERT	2316 W CRAIG PL	SAN ANTONIO	TX	78201
FREEMAN JOHN C & SYLVIA MORENO	701 ROUSE	SAN ANTONIO	TX	78201
FRETZ DAVID L	1922 W ASHBY PL	SAN ANTONIO	TX	78201
FUENTES MARY	2031 CINCINNATI AVE	SAN ANTONIO	TX	78228
FUNARI JUAN R & EULOGIA	1943 W ASHBY PL	SAN ANTONIO	TX	78201
FURMAN PROPERTIES INC	1943 CINCINNATI AVE	SAN ANTONIO	TX	78228
GALAVIZ LIBRADO I & JUANITA	914 CINCINNATI AVE	SAN ANTONIO	TX	78201
GALINDO NINO C & FELIPA	602 JOSEPHINE TOBIN	SAN ANTONIO	TX	78201
GALINDO NINO C & FELIPE G	2525 W FRENCH PL	SAN ANTONIO	TX	78201
GALLARDO DIANA	1131 KENTUCKY AVE	SAN ANTONIO	TX	78201
GALLARDO MANUEL C SR & EST OF MARGARITA G VEGA	1923 W FRENCH PL	SAN ANTONIO	TX	78201
GALLEGOS FERNANDO	1750 W CRAIG PL	SAN ANTONIO	TX	78201
GALLEGOS MANDI	1725 W CRAIG PL	SAN ANTONIO	TX	78201
GALVAN EMMETT B & MARY ALICE	2710 W CRAIG PL	SAN ANTONIO	TX	78228
GALVAN JOHN R & ANNA C	2718 W CRAIG PL	SAN ANTONIO	TX	78228
GALVAN LUIS A & MARIA E	1831 TEXAS AVE	SAN ANTONIO	TX	78228
GALVAN OLINDA E	2020 WAVERLY	SAN ANTONIO	TX	78228
GALVAN VICTORIA R	1906 TEXAS AVE	SAN ANTONIO	TX	78228
GAMBOA PAUL J & PETRA	918 CINCINNATI AVE	SAN ANTONIO	TX	78201
GAMEZ AURELIO G & YOLANDA	2015 W CRAIG PL	SAN ANTONIO	TX	78201
GAMEZ AURELIO GUILLERMO	1919 W CRAIG PL	SAN ANTONIO	TX	78201
GAONA CESAR V	1719 W CRAIG PL	SAN ANTONIO	TX	78201
GARAY JOE C & NORMA J	1814 W FRENCH PL	SAN ANTONIO	TX	78201
GARCIA ALFONSO & MARIA C	1917 WAVERLY	SAN ANTONIO	TX	78228
GARCIA ALFONSO D & SYLVIA	1709 TEXAS AVE	SAN ANTONIO	TX	78201
GARCIA ANGEL G & GUADALUPE	1941 WAVERLY	SAN ANTONIO	TX	78228

Property Owner	Pro	operty Address		
GARCIA ARMANDO JR	1836 W CRAIG PL	SAN ANTONIO	TX	78201
GARCIA ARMANDO JR	1836 W CRAIG PL	SAN ANTONIO	TX	78201
GARCIA BARBARA ANN	1611 KENTUCKY AVE	SAN ANTONIO	TX	78201
GARCIA BEATRIZ A & MARIA C	1928 W CRAIG PL	SAN ANTONIO	TX	78201
GARCIA BEATRIZ S	2831 W FRENCH PL	SAN ANTONIO	TX	78228
GARCIA CARLOS GONGORA	1926 W ASHBY PL	SAN ANTONIO	TX	78201
GARCIA DAVID C	1910 W CRAIG PL	SAN ANTONIO	TX	78201
GARCIA ELVIRA	911 TEXAS AVE	SAN ANTONIO	TX	78201
GARCIA ESTEPHAN	3237 W ASHBY PL	SAN ANTONIO	TX	78228
GARCIA FREDERICK P & HELEN D	2927 W ASHBY PL	SAN ANTONIO	TX	78228
GARCIA FREDERICK P JR & CRAIG BARTLETT	2626 W CRAIG PL	SAN ANTONIO	TX	78228
GARCIA FREDERICK P JR & CRAIG BARTLETT	2943 W ASHBY PL	SAN ANTONIO	TX	78228
GARCIA FREDERICK P SR & FREDERICK P JR	2822 W FRENCH PL	SAN ANTONIO	TX	78228
GARCIA HENRY A JR & ROXANNA	2938 W FRENCH PL	SAN ANTONIO	TX	78228
GARCIA HENRY H & MARIA I	1738 W CRAIG PL	SAN ANTONIO	TX	78201
GARCIA JANE S	125 JOSEPHINE TOBIN	SAN ANTONIO	TX	78201
GARCIA JOE R III & MARIA	2001 N ZARZAMORA	SAN ANTONIO	TX	78201
GARCIA JORGE	1705 N ELMENDORF	SAN ANTONIO	TX	78201
GARCIA JULIO SR L/E GARCIA JULIO SR	2619 W CRAIG PL	SAN ANTONIO	TX	78228
GARCIA MARGARET C EST OF c/o NORMA L MARTINEZ	1827 TEXAS AVE	SAN ANTONIO	TX	78228
GARCIA MARIA VICTORIA & ADAN	1123 KENTUCKY AVE	SAN ANTONIO	TX	78201
GARCIA MARY P	1510 CINCINNATI AVE	SAN ANTONIO	TX	78201
GARCIA MOSES M	1214 TEXAS AVE	SAN ANTONIO	TX	78201
GARCIA PEDRO C & ERNESTINE	1939 W CRAIG PL	SAN ANTONIO	TX	78201
GARCIA RICHARD & PATSY	1918 W WOODLAWN	SAN ANTONIO	TX	78201
GARCIA RICHARD & SUSAN	1915 W ASHBY PL	SAN ANTONIO	TX	78201
GARCIA ROBERTO U & EDNA G	2002 TEXAS AVE	SAN ANTONIO	TX	78228
GARCIA RODOLFO JR EST OF c/o GARCIA GLORIA H & ANGELICA H	2013 WAVERLY	SAN ANTONIO	TX	78228
GARCIA SAMUEL	817 TEXAS AVE	SAN ANTONIO	TX	78201
GARCIA STEPHEN C & ALMA C	1915 N HAMILTON AVE	SAN ANTONIO	TX	78201
GARCIA STEPHEN C & ALMA C	1850 W FRENCH PL	SAN ANTONIO	TX	78201
GARCIA TAMMY & LOUIS	210 JOSEPHINE TOBIN	SAN ANTONIO	TX	78201
GARCIA TILLIE	2511 W CRAIG PL	SAN ANTONIO	TX	78201
GARCIA VELIA ALMENDAREZ	2741 W CRAIG PL	SAN ANTONIO	TX	78228
GARRICK RICHARD C III	1525 CINCINNATI AVE	SAN ANTONIO	TX	78201
GARZA ANTONIO JR & CAROLINA	1603 CINCINNATI AVE	SAN ANTONIO	TX	78201
GARZA ANTONIO S	1714 W CRAIG PL	SAN ANTONIO	TX	78201
GARZA ARMANDINA	1718 CINCINNATI AVE	SAN ANTONIO	TX	78201
GARZA AURORA	1418 WAVERLY	SAN ANTONIO	TX	78201
GARZA CARLOS JAVIER & MARIA E	2018 CINCINNATI AVE	SAN ANTONIO	TX	78228
GARZA DANIEL	1213 KENTUCKY AVE	SAN ANTONIO	TX	78201
GARZA ELENA C	927 WAVERLY	SAN ANTONIO	TX	78201
GARZA ELMA JEAN	1906 W CRAIG PL	SAN ANTONIO	TX	78201
GARZA ESTHER	1720 KENTUCKY AVE	SAN ANTONIO	TX	78201
GARZA GRACIELA G	1331 CULEBRA RD	SAN ANTONIO	TX	78201

Property Owner	Pro	perty Address		
GARZA HELEN T	2742 W CRAIG PL	SAN ANTONIO	TX	78228
GARZA HERBERT	1511 CINCINNATI AVE	SAN ANTONIO	TX	78201
GARZA JESSE	1954 TEXAS AVE	SAN ANTONIO	TX	78228
GARZA JOHN A & SHIRLEY A	2146 CINCINNATI AVE	SAN ANTONIO	TX	78228
GARZA JOHN A & SHIRLEY I	2148 CINCINNATI AVE	SAN ANTONIO	TX	78228
GARZA JOHN A & SHIRLEY I	2206 CINCINNATI AVE	SAN ANTONIO	TX	78228
GARZA JUAN REYNALDO EST OF	1239 CULEBRA RD	SAN ANTONIO	TX	78201
GARZA KATHLEEN M	1235 CULEBRA RD	SAN ANTONIO	TX	78201
GARZA LUIS P & MARIA V	103 EMORY	SAN ANTONIO	TX	78228
GARZA MARY L	1943 TEXAS AVE	SAN ANTONIO	TX	78228
GARZA NOE G & VIRGINIA A	2017 WAVERLY	SAN ANTONIO	TX	78228
GARZA RAQUEL	1749 W CRAIG PL	SAN ANTONIO	TX	78201
GARZA RICARDO E JR & NORMA G	3015 W ASHBY PL	SAN ANTONIO	TX	78228
GARZA ROBERT & SYLVIA J	1823 KENTUCKY AVE	SAN ANTONIO	TX	78201
GARZA ROSE MARIE F	1706 TEXAS AVE	SAN ANTONIO	TX	78201
GARZA VERONICA	706 WILSON	SAN ANTONIO	TX	78201
GASCA BALTAZAR G	1135 KENTUCKY AVE	SAN ANTONIO	TX	78201
GEE MAE	948 CINCINNATI AVE	SAN ANTONIO	TX	78201
GEE MAE	944 CINCINNATI AVE	SAN ANTONIO	TX	78201
GIL REYES R & SIMONA L	938 WAVERLY	SAN ANTONIO	TX	78201
GILLIS PATRICIA ANN	2323 N ELMENDORF	SAN ANTONIO	TX	78201
GODINA NICK V & LEANDRA	1303 WAVERLY	SAN ANTONIO	TX	78201
GODOY MARK STANLEY	1934 TEXAS AVE	SAN ANTONIO	TX	78228
GODSEY JAMES III ETAL	1623 CINCINNATI AVE	SAN ANTONIO	TX	78201
GOMEZ CARMEN L	1828 W CRAIG PL	SAN ANTONIO	TX	78201
GOMEZ ELIZABETH R & RUBEN Q	1844 W WOODLAWN	SAN ANTONIO	TX	78201
GOMEZ GONZALO A JR	2126 CINCINNATI AVE	SAN ANTONIO	TX	78228
GOMEZ HERVEY & ENRIQUETA	2035 WAVERLY	SAN ANTONIO	TX	78228
GOMEZ JOSE H ARCHBISHOP c/o ARCHDIOCESE OF SA		SAN ANTONIO	TX	78228
GOMEZ JOSE H ARCHBISHOP c/o ARCHDIOCESE OF SA		SAN ANTONIO	TX	78228
GOMEZ JOSE H ARCHBISHOP c/o ARCHDIOCESE OF SA			TX	78228
GOMEZ JOSE H ARCHBISHOP c/o ARCHDIOCESE OF SA		SAN ANTONIO	TX	78228
GOMEZ LEO Q	2034 CINCINNATI AVE	SAN ANTONIO	TX	78228
GOMEZ LYDIA NORIEGA	1910 W ASHBY PL	SAN ANTONIO	TX	78201
GOMEZ MARIA C/S DAVID & ELOISA G MARTINEZ	2015 CINCINNATI AVE	SAN ANTONIO	TX	78228
GOMEZ MIGUEL & ALEIDA G	2503 W CRAIG PL	SAN ANTONIO	TX	78201
GOMEZ MIGUEL O	2024 W WOODLAWN	SAN ANTONIO	TX	78201
GOMEZ RAFAEL T JR & ESTELA	1927 TEXAS AVE	SAN ANTONIO	TX	78228
GOMEZ SANTOS & LAURA MONICA	2003 N ELMENDORF	SAN ANTONIO	TX	78201
GOMEZ VICTOR G III & RITA A	2939 W ASHBY PL	SAN ANTONIO	TX	78228
GONZALES ALFRED & GLORIA F	2101 CINCINNATI AVE	SAN ANTONIO	TX	78228
GONZALES ALFREDO R & CONCEPCION N	1738 W WOODLAWN	SAN ANTONIO	TX	78201
GONZALES CECILIA T	1933 WAVERLY	SAN ANTONIO	TX	78228
GONZALES CONNIE C & DAVID SOTO	1842 W WOODLAWN	SAN ANTONIO	TX	78201
GONZALES ELPIDIA G & ABELARDO M JR & BERTA	1806 WAVERLY	SAN ANTONIO	TX	78201

Property Owner	Prone	erty Address		
GONZALES EMMA B	1205 KENTUCKY AVE	SAN ANTONIO	TX	78201
GONZALES ESTELLA B	1411 WAVERLY	SAN ANTONIO	TX	78201
GONZALES GILBERT & CONSUELO	1218 TEXAS AVE	SAN ANTONIO	TX	78201
GONZALES GILBERT A & CONSUELO C	710 ADAES	SAN ANTONIO	TX	78201
GONZALES HENRY G & CONCEPCION	2321 N ELMENDORF	SAN ANTONIO	TX	78201
GONZALES JOE C JR	1915 W ASHBY PL	SAN ANTONIO	TX	78201
GONZALES JULIA J	1923 W ASHBY PL	SAN ANTONIO	TX	78201
GONZALES MARIANA V	1519 WAVERLY	SAN ANTONIO	TX	78201
GONZALES NORMA M	3022 W ASHBY PL	SAN ANTONIO	TX	78228
GONZALES RAY	2027 W CRAIG PL	SAN ANTONIO	TX	78201
GONZALES REBECCA ROSE	214 ALEXANDER	SAN ANTONIO	TX	78201
GONZALES SYLVIA ANN	214 JOSEPHINE TOBIN	SAN ANTONIO	TX	78201
GONZALEZ AGUSTIN G & MARY	2417 W CRAIG PL	SAN ANTONIO	TX	78201
GONZALEZ CARLOS & DOLORES FLORES GONZALEZ	1810 W WOODLAWN	SAN ANTONIO	TX	78201
GONZALEZ DANIEL	2042 W CRAIG PL	SAN ANTONIO	TX	78201
GONZALEZ ELIZABETH V & RODOLFO Z	1819 KENTUCKY AVE	SAN ANTONIO	TX	78201
GONZALEZ LUIS M & HERLINDA	1718 WAVERLY	SAN ANTONIO	TX	78201
GONZALEZ NICOLAS & WF	1238 KENTUCKY AVE	SAN ANTONIO	TX	78201
GONZALEZ PABLO G JR & ELIDA S	1822 W WOODLAWN	SAN ANTONIO	TX	78201
GONZALEZ PAULINE B	1839 W CRAIG PL	SAN ANTONIO	TX	78201
GONZALEZ ROBERT C & GINA C	1522 WAVERLY AVE	SAN ANTONIO	TX	78201
GONZALEZ YVONNE	2054 W WOODLAWN	SAN ANTONIO	TX	78201
GORENA DANIEL C & CECILIA L c/o ELOMA PARKS ALBRIGHT	2922 W FRENCH PL	SAN ANTONIO	TX	78228
GOSSARD JASON & KELI	1506 TEXAS AVE	SAN ANTONIO	TX	78201
GRAHAM EDWARD LEE	1918 W ASHBY PL	SAN ANTONIO	TX	78201
GRANADO DOMINGO T JR & PATSY G	1143 WAVERLY	SAN ANTONIO	TX	78201
GREGURICH THOMAS M	141 JOSEPHINE TOBIN	SAN ANTONIO	TX	78201
GREGURICH THOMAS M	137 JOSEPHINE TOBIN	SAN ANTONIO	TX	78201
GUARDADO ANDRES	1515 CULEBRA RD	SAN ANTONIO	TX	78201
GUARDADO ANDRES	1511 CULEBRA RD	SAN ANTONIO	TX	78201
GUARDADO ANDRES & MARTHA C	1505 CULEBRA RD	SAN ANTONIO	TX	78201
GUARNERO RUTH H	1918 CINCINNATI AVE	SAN ANTONIO	TX	78228
GUERRA ANGEL & MARI ESTRADA	222 ALEXANDER	SAN ANTONIO	TX	78201
GUERRA DOLORES RIOJAS	1422 TEXAS AVE	SAN ANTONIO	TX	78201
GUERRA EDWARD C & JANET J	1710 N HAMILTON AVE	SAN ANTONIO	TX	78201
GUERRA HERLINDA	925 WAVERLY	SAN ANTONIO	TX	78201
GUERRA JUAN J & ELSA ANN	1922 W CRAIG PL	SAN ANTONIO	TX	78201
GUERRERO GILBERT R & EMILIA	1729 N ELMENDORF	SAN ANTONIO	TX	78201
GUERRERO GLORIA F	1950 CINCINNATI AVE	SAN ANTONIO	TX	78228
GUERRERO HENRY D	1006 KENTUCKY AVE	SAN ANTONIO	TX	78201
GUERRERO MARK	3120 W ASHBY PL	SAN ANTONIO	TX	78228
GUEVARA ANITA M	2015 N ELMENDORF	SAN ANTONIO	TX	78201
GUEVARA JERRY Z	2410 W CRAIG PL	SAN ANTONIO	TX	78201
GUEVARA KRYSTLE & MERAZ JUAN	2631 W CRAIG PL	SAN ANTONIO	TX	78228
GUEVARA RICHARD A	2406 W CRAIG PL	SAN ANTONIO	TX	78201
GUILLEN JOSE JESUS & MARIA GUADALUPE	1311 CULEBRA RD	SAN ANTONIO	TX	78201

Property Owner	Prop	perty Address		
GUITERREZ MARIELUZ	1803 KENTUCKY AVE	SAN ANTONIO	TX	78201
GUTIERREZ DAVID & LORENA	1832 W WOODLAWN	SAN ANTONIO	TX	78201
GUTIERREZ GEORGE & JUANITA	1239 KENTUCKY AVE	SAN ANTONIO	TX	78201
GUTIERREZ MARIA LUISA	1126 KENTUCKY AVE	SAN ANTONIO	TX	78201
GUTIERREZ MATILDE	2643 W CRAIG PL	SAN ANTONIO	TX	78228
GUTIERREZ RAMIRO & ALMA G	2522 W WOODLAWN	SAN ANTONIO	TX	78228
GUTIERREZ RAMIRO & ALMA	2210 CINCINNATI AVE	SAN ANTONIO	TX	78228
GUTIERREZ RAMIRO & ALMA C	2027 CINCINNATI AVE	SAN ANTONIO	TX	78228
GUZMAN ANGELA	1923 TEXAS AVE	SAN ANTONIO	TX	78228
GUZMAN LEO A	2943 W FRENCH PL	SAN ANTONIO	TX	78228
HAGER CORNELIUS & ALICE E	3051 W ASHBY PL	SAN ANTONIO	TX	78228
HAHN RACHEL H c/o ESTHER HAHN MACIAS	222 JOSEPHINE TOBIN	SAN ANTONIO	TX	78201
HAMIL MARTHA	1726 W WOODLAWN	SAN ANTONIO	TX	78201
HARTMANN ROBERT	104 EPWORTH	SAN ANTONIO	TX	78228
HARTMANN ROBERT	104 EPWORTH	SAN ANTONIO	TX	78228
HENDRIX CARROLL D & ALICE	1402 TEXAS AVE	SAN ANTONIO	TX	78201
HERNANDEZ ALBERT S EUFEMIA B	1811 W FRENCH PL	SAN ANTONIO	TX	78201
HERNANDEZ ALFRED S & MARIA	2001 W FRENCH PL	SAN ANTONIO	TX	78201
HERNANDEZ ALFREDO	107 EMORY	SAN ANTONIO	TX	78228
HERNANDEZ ANTONIO J	119 EMORY	SAN ANTONIO	TX	78228
HERNANDEZ FRED Z & FLORINE P	2811 W FRENCH PL	SAN ANTONIO	TX	78228
HERNANDEZ HECTOR S & MARTHA A	705 ROUSE	SAN ANTONIO	TX	78201
HERNANDEZ HUMBERTO R & CAROLINA D	2630 W CRAIG PL	SAN ANTONIO	TX	78228
HERNANDEZ HUMBERTO R ET AL	517 EMORY	SAN ANTONIO	TX	78228
HERNANDEZ ISIDRO A & ELSA MARIA & ISIDRO A JR	1405 TEXAS AVE	SAN ANTONIO	TX	78201
HERNANDEZ ISIDRO A & VIRGINIA ET AL	1401 TEXAS AVE	SAN ANTONIO	TX	78201
HERNANDEZ JAIME & RAFAEL	2123 CULEBRA RD	SAN ANTONIO	TX	78228
HERNANDEZ JESUS R & OPHELIA	3202 W FRENCH PL	SAN ANTONIO	TX	78228
HERNANDEZ JOE L	3230 W FRENCH PL	SAN ANTONIO	TX	78228
HERNANDEZ JOHN R & MARY LOU	2405 W CRAIG PL	SAN ANTONIO	TX	78201
HERNANDEZ JUAN R & BLANCA	850 TEXAS AVE	SAN ANTONIO	TX	78201
HERNANDEZ JUAN T & ARGENTINA V	1519 TEXAS AVE	SAN ANTONIO	TX	78201
HERNANDEZ LETICIA D	608 JOSEPHINE TOBIN	SAN ANTONIO	TX	78201
HERNANDEZ LILLIAN P	2026 W CRAIG PL	SAN ANTONIO	TX	78201
HERNANDEZ LUZ Y	2019 W CRAIG PL	SAN ANTONIO	TX	78201
HERNANDEZ MANUELA H	1318 TEXAS AVE	SAN ANTONIO	TX	78201
HERNANDEZ MARCELA R	1302 WAVERLY	SAN ANTONIO	TX	78201
HERNANDEZ MARIA H	1515 WAVERLY	SAN ANTONIO	TX	78201
HERNANDEZ MARTIN & JOSEPHINE	1711 W CRAIG PL	SAN ANTONIO	TX	78201
HERNANDEZ MARTIN A	2030 W CRAIG PL	SAN ANTONIO	TX	78201
HERNANDEZ MELISSA & ELMA HERNANDEZ	928 WAVERLY	SAN ANTONIO	TX	78201
HERNANDEZ MICHAEL	3054 W ASHBY PL	SAN ANTONIO	TX	78228
HERNANDEZ ROLANDO & SAMUEL A & CARLOS F ETAL		SAN ANTONIO	TX	78228
HERNANDEZ ROSA G & GUTIERREZ LUIS	1050 WAVERLY	SAN ANTONIO	TX	78201
HERNANDEZ ROSENDO & ANITA CEPEDA	1315 KENTUCKY AVE	SAN ANTONIO	TX	78201
HERNANDEZ SIMON G	1814 KENTUCKY AVE	SAN ANTONIO	TX	78201

Property Owner	Prop	erty Address		
HERNANDEZ THERESA L/E NORMA ALICE CALDERON	818 TEXAS AVE	SAN ANTONIO	TX	78201
ETAL HERRERA CARMEN & GLORIA HERRERA	3117 W FRENCH PL	SAN ANTONIO	TX	78228
HERRERA DANNY F & DIANA M	1909 WAVERLY	SAN ANTONIO	TX	78228
HERRERA FRANCES MARIE	3111 W FRENCH PL	SAN ANTONIO	TX	78228
HERRERA GLORIA A	1710 W WOODLAWN	SAN ANTONIO	TX	78201
HERRERA GUADALUPE CARDENAS	2117 N ELMENDORF	SAN ANTONIO	TX	78201
HERRERA JO ANN	2421 W CRAIG PL	SAN ANTONIO	TX	78201
HERRERA PERFECTO & ANGELICA	2121 N ELMENDORF	SAN ANTONIO	TX	78201
HERRERA VIRGINIA W	2131 CINCINNATI AVE	SAN ANTONIO	TX	78228
HETTLER CAROLYN R & NAVA CLARA	1914 W CRAIG PL	SAN ANTONIO	TX	78201
HIBRON SAMUEL JOSE ANGEL	934 CINCINNATI AVE	SAN ANTONIO	TX	78201
HIGGINS RON	1727 W CRAIG PL	SAN ANTONIO	TX	78201
HIKEM AZIZ	2022 W WOODLAWN	SAN ANTONIO	TX	78201
HINOJOSA IVAN C & ANGELINA	1310 WAVERLY	SAN ANTONIO	TX	78201
HINOJOSA RAMON R & ANTONIA G	1140 KENTUCKY AVE	SAN ANTONIO	TX	78201
HOEPER GERTRUDE EST OF c/o JOHN C HOEPER	2047 W CRAIG PL	SAN ANTONIO	TX	78201
HOFFMAN ENRIQUE & MARTHA L	1143 KENTUCKY AVE	SAN ANTONIO	TX	78201
HOGAN GEORGE E	1403 KENTUCKY AVE	SAN ANTONIO	TX	78201
HOOPER THERESA L	2746 W CRAIG PL	SAN ANTONIO	TX	78228
HOUSING & URBAN DEVELOPMENT	1810 KENTUCKY AVE	SAN ANTONIO	TX	78201
HOWARD JUSTIN & CHRISTIN	1317 WAVERLY	SAN ANTONIO	TX	78201
HUERTER JOACHIM J	841 TEXAS AVE	SAN ANTONIO	TX	78201
HUIZAR IGNACIO Z & OLIVIA	1906 CINCINNATI AVE	SAN ANTONIO	TX	78228
HUYSMAN HILARIE A	3050 W ASHBY PL	SAN ANTONIO	TX	78228
IBARRA MARY M	2015 W FRENCH PL	SAN ANTONIO	TX	78201
IBARRA MICHAEL & JUANITA	2014 W CRAIG PL	SAN ANTONIO	TX	78201
IGLESIA PENTECOSTAL UNIDA DEL NOMBRE DE JESUS CHURCH	937 CINCINNATI AVE	SAN ANTONIO	TX	78201
IGLESIAS JUANA LEONOR	1322 WAVERLY	SAN ANTONIO	TX	78201
ILTIS VERA c/o ILTIS ENTERPRISES	1139 CULEBRA RD	SAN ANTONIO	TX	78201
ISAAC JUAN C	2705 W CRAIG PL	SAN ANTONIO	TX	78228
JACINTO MODESTO & MARIA D	1743 W CRAIG PL	SAN ANTONIO	TX	78201
JADE PROPERTIES	1813 WAVERLY	SAN ANTONIO	TX	78201
JARAMILLO JUAN J & JANIE S	616 JOSEPHINE TOBIN	SAN ANTONIO	TX	78201
JARAMILLO JUAN J & JANIE S	612 JOSEPHINE TOBIN	SAN ANTONIO	TX	78201
JARAMILLO JUAN J & JANIE S	2516 W CRAIG PL	SAN ANTONIO	TX	78201
JARAMILLO MARY S	1918 W CRAIG PL	SAN ANTONIO	TX	78201
JAUREGUI EMILIO	2019 W FRENCH PL	SAN ANTONIO	TX	78201
JAUREGUI JR FRANK M	215 EPWORTH	SAN ANTONIO	TX	78228
JAYDEN SRB LLC	1815 CULEBRA RD	SAN ANTONIO	TX	78201
JIMENEZ ANTONIO VALLE & DIANE LEE	2138 CINCINNATI AVE	SAN ANTONIO	TX	78228
JIMENEZ CECILIA & JOSE A	2009 WAVERLY	SAN ANTONIO	TX	78228
JIMENEZ FRANK JR & MINNIE	1702 TEXAS AVE	SAN ANTONIO	TX	78201
JOHNSTON SANDRA P ELIAS, ALICE P	2626 W ASHBY PL	SAN ANTONIO	TX	78201
JONES HARVEY B	1211 WAVERLY	SAN ANTONIO	TX	78201
JORDAN THOMAS P & ANA P	2642 W CRAIG PL	SAN ANTONIO	TX	78228
JORGE MARY J	2418 W CRAIG PL	SAN ANTONIO	TX	78201

Property Owner		Property Address		
JORRIE MARILYN c/o RELIANCE PROPERTIES	3315 W ASHBY PL	SAN ANTONIO	TX	78228
JORRIE MARILYN c/o RELIANCE PROPERTIES	600 E BANDERA RD	SAN ANTONIO	TX	78228
JUAREZ BENITO & YOLANDA B	1721 CULEBRA RD	SAN ANTONIO	TX	78201
JUAREZ ROSA MATILDE	1930 W ASHBY PL	SAN ANTONIO	TX	78201
KAPLAN LOU R	117 JOSEPHINE TOBIN	SAN ANTONIO	TX	78201
KEE CYNTHIA V	1906 W WOODLAWN	SAN ANTONIO	TX	78201
KELLEY BARBARA	2519 W FRENCH PL	SAN ANTONIO	TX	78201
KEO HAM ROM	2926 W FRENCH PL	SAN ANTONIO	TX	78228
KLEIN MARTHA M	2031 W CRAIG PL	SAN ANTONIO	TX	78201
KLEYPAS CALVIN L	1707 CULEBRA RD	SAN ANTONIO	TX	78201
KOENIG ANNETTE	236 ALEXANDER	SAN ANTONIO	TX	78201
KOSKO PETER J	3243 W ASHBY PL	SAN ANTONIO	TX	78228
KRAUSSE SEVERA	2038 WAVERLY	SAN ANTONIO	TX	78228
KRUEGER DOROTHY KATHRYN	1838 W FRENCH PL	SAN ANTONIO	TX	78201
LA TRINIDAD ASAMBLEA DE DIOS OF SAN ANTONIO	1310 TEXAS AVE	SAN ANTONIO	TX	78201
LAFARGUE JOSEPHINE	1138 WAVERLY	SAN ANTONIO	TX	78201
LARA HOPE G	2111 CINCINNATI AVE	SAN ANTONIO	TX	78228
LARA JUAN & TINA	918 WAVERLY	SAN ANTONIO	TX	78201
LARQUE MABLE M	2941 W FRENCH PL	SAN ANTONIO	TX	78228
LAVOIE JAMES L	2930 W FRENCH PL	SAN ANTONIO	TX	78228
LEDESMA RICARDO T & SYLVIA	1714 WAVERLY	SAN ANTONIO	TX	78201
LEIJA OLGA R & JOSE F	1950 TEXAS AVE	SAN ANTONIO	TX	78228
LEMUS ANA R	3110 W ASHBY PL	SAN ANTONIO	TX	78228
LEMUS ANA R & CRISTINA J	2130 CINCINNATI AVE	SAN ANTONIO	TX	78228
LEMUS ERNESTO J & ANA R	3112 W ASHBY PL	SAN ANTONIO	TX	78228
LEMUS EVA DEL CID	2116 HICKORY ST	SAN ANTONIO	TX	78228
LEMUS JUAN MANUEL ET AL	2111 HICKORY ST	SAN ANTONIO	TX	78228
LEON ABEL M & ANNA MARIA	1809 W FRENCH PL	SAN ANTONIO	TX	78201
LEYJA IGNACIO R & DELIA	2018 TEXAS AVE	SAN ANTONIO	TX	78228
LEYVA MARY W EST OF c/o ROBERT C LEYVA SR	1622 CINCINNATI AVE	SAN ANTONIO	TX	78201
LINARES AMPARO	1314 TEXAS AVE	SAN ANTONIO	TX	78201
LIRA LEONOR	1953 WAVERLY	SAN ANTONIO	TX	78228
LITOFSKY ANA & MICHAEL	1130 WAVERLY	SAN ANTONIO	TX	78201
LOERA IRENE C	2023 W FRENCH PL	SAN ANTONIO	TX	78201
LONG ARTHUR D & L	2931 W ASHBY PL	SAN ANTONIO	TX	78228
LONGORIA GRACE	1226 WAVERLY	SAN ANTONIO	TX	78201
LOPEZ ARTURO S & JESUSITA	901 CINCINNATI AVE	SAN ANTONIO	TX	78201
LOPEZ AURELIO N & VICENTE N	2002 CINCINNATI AVE	SAN ANTONIO	TX	78228
LOPEZ CARLOS A & LOUISA S HERNANDEZ	935 CINCINNATI AVE	SAN ANTONIO	TX	78201
LOPEZ CONSUELO G & SANTOS G	3057 W ASHBY PL	SAN ANTONIO	TX	78228
LOPEZ EDWARD E	1102 WAVERLY	SAN ANTONIO	TX	78201
LOPEZ FELICE M	2618 W CRAIG PL	SAN ANTONIO	TX	78228
LOPEZ FELIPE B & EVARISTA	2309 W CRAIG PL	SAN ANTONIO	TX	78201
LOPEZ FMLY LIVING REV TRST c/o DANIEL & ANNELI ESE LOPEZ TR	937 WAVERLY	SAN ANTONIO	TX	78201
LOPEZ GILBERT & MAGDALENA	1734 W CRAIG PL	SAN ANTONIO	TX	78201
LOPEZ HORACIO	1131 WAVERLY	SAN ANTONIO	TX	78201

Property Owner	Pro	operty Address		
LOPEZ JO ANN	2802 W FRENCH PL	SAN ANTONIO	TX	78228
LOPEZ JO ANN	2610 W ASHBY PL	SAN ANTONIO	TX	78201
LOPEZ JOSE T & VICTORIA	1930 CINCINNATI AVE	SAN ANTONIO	TX	78228
LOPEZ MANUEL & ROBINSON JEANETTE	1906 KENTUCKY AVE	SAN ANTONIO	TX	78228
LOPEZ RAFAEL & DORA	2617 W FRENCH PL	SAN ANTONIO	TX	78201
LOSOYA LARRY	1901 W FRENCH PL	SAN ANTONIO	TX	78201
LOZA RUDY G & OLIVIA V	1930 KENTUCKY AVE	SAN ANTONIO	TX	78228
LOZANO AMPARO SALINAS	1111 WAVERLY	SAN ANTONIO	TX	78201
LOZANO ANGELICA GUTIERREZ & LOZANO MICHAEL J	702 WILSON	SAN ANTONIO	TX	78201
LOZANO EDMUNDO B	2415 N ELMENDORF	SAN ANTONIO	TX	78201
LOZANO FERNANDO JR & ANNIE	3215 W ASHBY PL	SAN ANTONIO	TX	78228
LUNA AUGUSTIN M & CHRISTINA M	1828 TEXAS AVE	SAN ANTONIO	TX	78228
LUNA MIGUEL A & DIANA G	3114 W ASHBY PL	SAN ANTONIO	TX	78228
MACHADO THERESA ANN	2032 WAVERLY	SAN ANTONIO	TX	78228
MACIAS ARTURO E ETAL	1146 KENTUCKY AVE	SAN ANTONIO	TX	78201
MACIAS SARAH	2019 WAVERLY	SAN ANTONIO	TX	78228
MADRIGAL EDDIE A	1042 KENTUCKY AVE	SAN ANTONIO	TX	78201
MALDONADO FRANCISCO J	2114 CINCINNATI AVE	SAN ANTONIO	TX	78228
MALDONADO JEANETTE A	1103 WAVERLY	SAN ANTONIO	TX	78201
MALDONADO JESSE & ADELINA	1210 WAVERLY	SAN ANTONIO	TX	78201
MALDONADO RAUL & PAT	1514 TEXAS AVE	SAN ANTONIO	TX	78201
MANDUJANO MARIO & GUADALUPE A	2018 W CRAIG PL	SAN ANTONIO	TX	78201
MANGEL MARIA E PENA	2935 W FRENCH PL	SAN ANTONIO	TX	78228
MANGEL MARK A & ALMA	2918 W FRENCH PL	SAN ANTONIO	TX	78228
MANGEL ROGER P	2927 W FRENCH PL	SAN ANTONIO	TX	78228
MARCHUK ROSIE A	216 ALEXANDER	SAN ANTONIO	TX	78201
MARIN CORRINE S	837 TEXAS AVE	SAN ANTONIO	TX	78201
MARIN LOUIS SR & MARY JANE	3046 W ASHBY PL	SAN ANTONIO	TX	78228
MAROTTA H A JR & WIFE	2003 CINCINNATI AVE	SAN ANTONIO	TX	78228
MARQUEZ CESAR R & BERTHA A	919 CINCINNATI AVE	SAN ANTONIO	TX	78201
MARTINEZ CARLOS	1621 KENTUCKY AVE	SAN ANTONIO	TX	78201
MARTINEZ CAROL JEAN	2205 N ELMENDORF	SAN ANTONIO	TX	78201
MARTINEZ CAROLINA L	1602 TEXAS AVE	SAN ANTONIO	TX	78201
MARTINEZ DANIEL V & ZERTUCH ANGELA M	2842 W FRENCH PL	SAN ANTONIO	TX	78228
MARTINEZ DUSTIN	530 E BANDERA RD	SAN ANTONIO	TX	78228
MARTINEZ DUSTIN G	3259 W ASHBY PL	SAN ANTONIO	TX	78228
MARTINEZ EDNA	1806 N HAMILTON AVE	SAN ANTONIO	TX	78201
MARTINEZ ERLINDA A	2602 W CRAIG PL	SAN ANTONIO	TX	78228
MARTINEZ FLORENCIO G & ANA	3224 W ASHBY PL	SAN ANTONIO	TX	78228
MARTINEZ GEORGE L & PAMELA	212 ALEXANDER	SAN ANTONIO	TX	78201
MARTINEZ GLORIA R	2614 W ASHBY PL	SAN ANTONIO	TX	78201
MARTINEZ GUADALUPE V	1518 WAVERLY AVE	SAN ANTONIO	TX	78201
MARTINEZ JUAN	1315 CULEBRA RD	SAN ANTONIO	TX	78201
MARTINEZ JULIO C & LORENA S	1927 CINCINNATI AVE	SAN ANTONIO	TX	78228
MARTINEZ LYDIA GARCIA CELIA C GARCIA L/E	1126 WAVERLY	SAN ANTONIO	TX	78201
MARTINEZ M C	1915 W FRENCH PL	SAN ANTONIO	TX	78201

Property Owner	Prop	erty Address		
MARTINEZ MARIA C	1622 TEXAS AVE	SAN ANTONIO	TX	78201
MARTINEZ MARIA DE JESUS	1321 WAVERLY	SAN ANTONIO	TX	78201
MARTINEZ MARIO & GUADALUPE	1810 W FRENCH PL	SAN ANTONIO	TX	78201
MARTINEZ NATIVIDAD	2622 W CRAIG PL	SAN ANTONIO	TX	78228
MARTINEZ RENE & BASTI	1306 KENTUCKY AVE	SAN ANTONIO	TX	78201
MARTINEZ RICARDO A & PATRICIA G	1414 WAVERLY	SAN ANTONIO	TX	78201
MARTINEZ ROSARIO H & JOSUE' M	2733 W CRAIG PL	SAN ANTONIO	TX	78228
MARTINEZ STEVE E & DIANA P	1502 CINCINNATI AVE	SAN ANTONIO	TX	78201
MARTINEZ TONY O & BEATRICE	2046 CINCINNATI AVE	SAN ANTONIO	TX	78228
MARTINEZ VALENTIN J & BARBARA T	2540 W WOODLAWN	SAN ANTONIO	TX	78228
MARVIN MILLER PROPERTIES LTD	2202 CINCINNATI AVE	SAN ANTONIO	TX	78228
MATA GERARDO B	1942 W ASHBY PL	SAN ANTONIO	TX	78201
MATA MARIO M & CARMEN A	2715 W FRENCH PL	SAN ANTONIO	TX	78201
MATA SERAFIN	1711 CULEBRA RD	SAN ANTONIO	TX	78201
MATURINO JOSEPH B	1422 WAVERLY	SAN ANTONIO	TX	78201
MCCLURE CATHLEEN COTTER	210 S JOSEPHINE TOBIN	SAN ANTONIO	TX	78201
MEDEL PEDRO JR & VIRGINIA H	839 TEXAS AVE	SAN ANTONIO	TX	78201
MEDINA CARLOS J ETAL	838 TEXAS AVE	SAN ANTONIO	TX	78201
MEDINA CURTIS & MARGARITA J	2011 W CRAIG PL	SAN ANTONIO	TX	78201
MEDINA DANIEL C DBA ALAMO ELECTRIC MOTOR CO	1323 CULEBRA RD	SAN ANTONIO	TX	78201
MEDINA DANIEL C DBA ALAMO ELECTRIC MOTOR CO	1319 CULEBRA RD	SAN ANTONIO	TX	78201
MEDINA JUAN JOSE JR	1222 WAVERLY	SAN ANTONIO	TX	78201
MEDINA MARY E	1510 TEXAS AVE	SAN ANTONIO	TX	78201
MEDINA YVONNE	1814 W WOODLAWN	SAN ANTONIO	TX	78201
MEDRANO HORTENSE C	3251 W ASHBY PL	SAN ANTONIO	TX	78228
MEDRANO HORTENSE C	3255 W ASHBY PL	SAN ANTONIO	TX	78228
MEDRANO IRMA	2215 CINCINNATI AVE	SAN ANTONIO	TX	78228
MELENDEZ OSCAR & ESPERANZA V	1242 KENTUCKY AVE	SAN ANTONIO	TX	78201
MENCHACA RICHARD G	1936 KENTUCKY AVE	SAN ANTONIO	TX	78228
MENDEZ ADAM G	1823 TEXAS AVE	SAN ANTONIO	TX	78228
MENDEZ DANIEL L & TRACY E	1611 WAVERLY	SAN ANTONIO	TX	78201
MENDEZ MARJORIE M	1406 WAVERLY	SAN ANTONIO	TX	78201
MENDEZ NELLIE REYES	1717 TEXAS AVE	SAN ANTONIO	TX	78201
MENDEZ RAUL H & MARIA E	1802 KENTUCKY AVE	SAN ANTONIO	TX	78201
MENDEZ RUBEN & MARGARITA	926 CINCINNATI AVE	SAN ANTONIO	TX	78201
MENDIOLA ADAM V & LUCINDA	3047 W ASHBY PL	SAN ANTONIO	TX	78228
MENDIOLA HENRY	1714 KENTUCKY AVE	SAN ANTONIO	TX	78201
MENDOZA CRUZ M	1724 CINCINNATI AVE	SAN ANTONIO	TX	78201
MENDOZA DAVID E & FELICITAS	2942 W ASHBY PL	SAN ANTONIO	TX	78228
MENDOZA JULIO C & NADIA M	1723 TEXAS AVE	SAN ANTONIO	TX	78201
MENDOZA NIOTOR R.A. AROULA	818 WILSON	SAN ANTONIO	TX	78201
MENDOZA VICTOR P & ARCILIA	2717 W CRAIG PL	SAN ANTONIO	TX	78228
MERCADO BENITO A & ALICE	1930 TEXAS AVE	SAN ANTONIO	TX	78228
MEXICAN AMERICAN CULTURAL CENTER INC	315 GERMANIA ST	SAN ANTONIO	TX	78228
MEXICAN-AMERICAN CULTURAL CENTER INC	3108 W ASHBY PL	SAN ANTONIO	TX	78228
MEZA EDWARD R & MARY LOUISE	1807 KENTUCKY AVE	SAN ANTONIO	TX	78201

Property Owner	Pro	perty Address		
MEZA JAIME G & ROSANDRA T	1926 CINCINNATI AVE	SAN ANTONIO	TX	78228
MEZA JOE	1938 CINCINNATI AVE	SAN ANTONIO	TX	78228
MEZA JOE T	1449 CULEBRA RD	SAN ANTONIO	TX	78201
MEZA LILLIE	1823 WAVERLY	SAN ANTONIO	TX	78201
MILLER CURTIS CHARLES	822 TEXAS AVE	SAN ANTONIO	TX	78201
MILLER ELVA F	2215 N ELMENDORF	SAN ANTONIO	TX	78201
MILNES THOMAS & MARGARITA	2315 W CRAIG PL	SAN ANTONIO	TX	78201
MIRAN VICKY R	2010 TEXAS AVE	SAN ANTONIO	TX	78228
MIRANDA ALEXANDER	934 TEXAS AVE	SAN ANTONIO	TX	78201
MIRANDA FERMIN & DELIA B	1504 KENTUCKY AVE	SAN ANTONIO	TX	78201
MIRANDA MARIA FELIX	3027 W ASHBY PL	SAN ANTONIO	TX	78228
MIRELES GEORGE E & YOLANDA	2815 W FRENCH PL	SAN ANTONIO	TX	78228
MIRELES GEORGE E II	2520 W CRAIG PL	SAN ANTONIO	TX	78201
MIRELES MANUEL & GRECULA MONIQUE	2010 W CRAIG PL	SAN ANTONIO	TX	78201
MISSION PLUMBING TEXAS INC	1803 CULEBRA RD	SAN ANTONIO	TX	78201
MOCZYGEMBA RUDOLPH & MARIA F	3214 W FRENCH PL	SAN ANTONIO	TX	78228
MOLINA ADAM	3031 W ASHBY PL	SAN ANTONIO	TX	78228
MOLINA DAVID M	938 CINCINNATI AVE	SAN ANTONIO	TX	78201
MONCIVAIS DIANA M	2006 CINCINNATI AVE	SAN ANTONIO	TX	78228
MONIER OSCAR BRYAN JR	2414 W CRAIG PL	SAN ANTONIO	TX	78201
MONREAL EDUARDO	1503 WAVERLY	SAN ANTONIO	TX	78201
MONSALVO HOPE H	202 BANDERA RD	SAN ANTONIO	TX	78228
MONTALVO DELIA G	1412 KENTUCKY AVE	SAN ANTONIO	TX	78201
MONTELONGO ROSE MARY	123 EMORY	SAN ANTONIO	TX	78228
MONTIEL DOMINGO & CHINCANCHAN ANA M	230 JOSEPHINE TOBIN	SAN ANTONIO	TX	78201
MONTOYA JESSE	1947 WAVERLY	SAN ANTONIO	TX	78228
MONTOYA JUAN E	1839 TEXAS AVE	SAN ANTONIO	TX	78228
MORA ROGERS V	1822 W FRENCH PL	SAN ANTONIO	TX	78201
MORALES CARMEN MACIAS	2203 N ELMENDORF	SAN ANTONIO	TX	78201
MORALES DANIEL & LUCILLE E	1419 KENTUCKY AVE	SAN ANTONIO	TX	78201
MORALES ELISEO G & ORALIA	1118 WAVERLY	SAN ANTONIO	TX	78201
MORALES ISAAC & MARIA CAMPOS	2007 CINCINNATI AVE	SAN ANTONIO	TX	78228
MORALES JOE C	114 ALEXANDER	SAN ANTONIO	TX	78201
MORALES MARIA CUADALURE	1618 TEXAS AVE	SAN ANTONIO	TX	78201
MORALES MARIA GUADALUPE	1811 WAVERLY	SAN ANTONIO	TX	78201
MORALES ROLANDO	2235 CINCINNATI AVE	SAN ANTONIO	TX	78228
MORAS SONIA & PEDRO F JR	1707 WAVERLY	SAN ANTONIO	TX	78201
MORENO ALBERTO I	1010 KENTUCKY AVE	SAN ANTONIO	TX	78201
MORENO LUCIU E	1822 TEXAS AVE	SAN ANTONIO	TX	78228
MORENO MARIE	1951 TEXAS AVE	SAN ANTONIO	TX	78228
MORENO MARIE	218 ALEXANDER	SAN ANTONIO	TX	78201
MORENO MARIO & BLANCA M MORENO MARY JANE	2622 W ASHBY PL 3026 W ASHBY PL	SAN ANTONIO SAN ANTONIO	TX TX	78201 78228
MORENO MARY JANE MORENO RUDOLPH	1523 KENTUCKY AVE		TX	78228 78201
MORSE JAMES E & ALICIA	1841 W FRENCH PL	SAN ANTONIO SAN ANTONIO	TX	
	1710 TEXAS AVE			78201 78201
MOSER LILLIAN Z	IT TO TEAMS AVE	SAN ANTONIO	TX	78201

MUELLER CHARLES E MUNGIA AGUSTIN & JEANNETTE L MUNIZ CONUELO A LIVING TRUST MUNIZ CONSUELO A TRUSTEE MUNIZ ENCARNACION P & ALICE MUNOZ JESSE MUNOZ MARGARITO B & MARIA R MUNOZ RAMON P & MARIA M & MARIA A MUNOZ MUNOZ SAN ANTONIO TX 7820 TX 7820	1
MUNGIA AGUSTIN & JEANNETTE L MUNIZ CONUELO A LIVING TRUST MUNIZ CONSUELO A TRUSTEE MUNIZ ENCARNACION P & ALICE MUNOZ JESSE MUNOZ MARGARITO B & MARIA R 1507 KENTUCKY AVE SAN ANTONIO TX 7820 1506 WAVERLY SAN ANTONIO TX 7822 1931 TEXAS AVE SAN ANTONIO TX 7822 1818 KENTUCKY AVE SAN ANTONIO TX 7822	1
MUNIZ CONUELO A LIVING TRUST MUNIZ CONSUELO A TRUSTEE MUNIZ ENCARNACION P & ALICE MUNOZ JESSE MUNOZ MARGARITO B & MARIA R 1506 WAVERLY SAN ANTONIO TX 7820 7820 TX 7820	
MUNOZ JESSE 1931 TEXAS AVE SAN ANTONIO TX 7822 MUNOZ MARGARITO B & MARIA R 1818 KENTUCKY AVE SAN ANTONIO TX 7820	
MUNOZ MARGARITO B & MARIA R 1818 KENTUCKY AVE SAN ANTONIO TX 7820	8
	8
MUNOZ RAMON P & MARIA M & MARIA A MUNOZ 3203 W FRENCH PL SAN ANTONIO TX 7822	1
	8
MURGUIA CATALINA ODE 1906 W ASHBY PL SAN ANTONIO TX 7820	1
NAJERA ROSALBA Z 901 WAVERLY SAN ANTONIO TX 7820	1
NANEZ JOANN B 1307 CULEBRA RD SAN ANTONIO TX 7820	1
NARVAIZ ADAM 2215 N ZARZAMORA SAN ANTONIO TX 7820	1
NAVARIJO RAUL & ROSARIO 931 CINCINNATI AVE SAN ANTONIO TX 7820	1
NAVARRO SUSIE 2546 W WOODLAWN SAN ANTONIO TX 7822	8
NETARDUS CLEMENT J 1523 TEXAS AVE SAN ANTONIO TX 7820	1
NIEBLA ARMANDO A 302 E BANDERA RD SAN ANTONIO TX 7822	8
NIETO ROSALINDA 2041 TEXAS AVE SAN ANTONIO TX 7822	8
NOLL PATRICIA A 2458 W WOODLAWN SAN ANTONIO TX 7822	8
NOLL PATRICIA A 722 EMORY SAN ANTONIO TX 7822	8
NUNEZ PAUL R & MARIA D 2639 W CRAIG PL SAN ANTONIO TX 7822	8
NUNEZ PERFECTO & WIFE 2758 W CRAIG PL SAN ANTONIO TX 7822	8
O CON JOSE C 1307 KENTUCKY AVE SAN ANTONIO TX 7820	1
OAKLEY INCORPORATED 401(K) PLAN 511 EMORY SAN ANTONIO TX 7822	8
OCHOA FRANCISCO 1915 W FRENCH PL SAN ANTONIO TX 7820	1
OCHOA GUILLERMO A 2401 W CRAIG PL SAN ANTONIO TX 7820	1
OCURA GENARO & MARIA 1319 KENTUCKY AVE SAN ANTONIO TX 7820	1
OLGUIN GUADALUPE S & AURORA 2118 CINCINNATI AVE SAN ANTONIO TX 7822	8
OLIVARRI MAECHAL & MARIA M 1146 WAVERLY SAN ANTONIO TX 7820	1
ONEALRUTH LOUISE 2054 CINCINNATI AVE SAN ANTONIO TX 7822	8
ONTIVEROS JONAS & SANJUANA 1716 KENTUCKY AVE SAN ANTONIO TX 7820	1
ONTIVEROS MIKE 1938 W CRAIG PL SAN ANTONIO TX 7820	1
ORTEGA BRIGIDA R 1812 TEXAS AVE SAN ANTONIO TX 7822	8
ORTENSIE KENNETH & MARY 2519 W CRAIG PL SAN ANTONIO TX 7820	1
ORTIZ AMPARO 1243 WAVERLY SAN ANTONIO TX 7820	1
ORTIZ DONNA MARIE 1815 TEXAS AVE SAN ANTONIO TX 7822	8
ORTIZ PEDRO V & ANITA 942 WAVERLY SAN ANTONIO TX 7820	1
OVALLE NORTHWEST II LLC 534 E BANDERA RD SAN ANTONIO TX 7822	8
OVALLE OLIVIA H ET AL 2102 CINCINNATI AVE SAN ANTONIO TX 7822	8
OZUNA GEORGE & ANDREA 1203 WAVERLY SAN ANTONIO TX 7820	1
PACHECANO JOHN C & VELIA L 1507 WAVERLY SAN ANTONIO TX 7820	1
PADRON RUFINO & MARIA G 822 WILSON SAN ANTONIO TX 7820	1
PAKRAVAN ALICE 1251 KENTUCKY AVE SAN ANTONIO TX 7820	1
PALACIOS ELSIE H 1610 WAVERLY SAN ANTONIO TX 7820	1
PANTOJA ROSA MARIA & DIANA D GARCIA 1850 TEXAS AVE SAN ANTONIO TX 7822	8
PAREDES JOSIE 1307 WAVERLY SAN ANTONIO TX 7820	1
PASTEN MARIA E 1927 WAVERLY SAN ANTONIO TX 7822	8
PASTRANO MAGDALENA 1926 W WOODLAWN SAN ANTONIO TX 7820	1

Property Owner		Property Address		
PASTRANO VIRGINIA H & FLORES DELIA HERNANDEZ		SAN ANTONIO	TX	78201
PECHE LARRY DORIA & LAURA ARCE PECHE	1914 W WOODLAWN	SAN ANTONIO	TX	78201
PENA ELVIRA G	2522 W ASHBY PL	SAN ANTONIO	TX	78201
PENA GARIZELA & SERVANDO PENA	1201 KENTUCKY AVE	SAN ANTONIO	TX	78201
PENA GEORGE	1722 W WOODLAWN	SAN ANTONIO	TX	78201
PENA JOE D JR L/E & KAY MATTHEWS	2939 W FRENCH PL	SAN ANTONIO	TX	78228
PENA JORGE	2518 W WOODLAWN	SAN ANTONIO	TX	78228
PENA LARRY V	1347 CULEBRA RD	SAN ANTONIO	TX	78201
PENA LARRY V	1343 CULEBRA RD	SAN ANTONIO	TX	78201
PENA MARIA A NAVA TRUSTEE	1246 KENTUCKY AVE	SAN ANTONIO	TX	78201
PENA SOCORRO T	1829 W CRAIG PL	SAN ANTONIO	TX	78201
PERALES ROSE E	927 CINCINNATI AVE	SAN ANTONIO	TX	78201
PEREIDA CLAUDIA	1139 KENTUCKY AVE	SAN ANTONIO	TX	78201
PEREZ ALICIA T	3019 W ASHBY PL	SAN ANTONIO	TX	78228
PEREZ ELIDA	2003 N ZARZAMORA	SAN ANTONIO	TX	78201
PEREZ GEORGE & MARIA DEL CARMEN	1921 N ELMENDORF	SAN ANTONIO	TX	78201
PEREZ HERIBERTO & IMELDA	1418 TEXAS AVE	SAN ANTONIO	TX	78201
PEREZ JEFFREY E	2915 W FRENCH PL	SAN ANTONIO	TX	78228
PEREZ JUANA	1511 WAVERLY	SAN ANTONIO	TX	78201
PEREZ LUIS R & JULIANA A PEREZ MANUEL	1218 KENTUCKY AVE 1955 TEXAS AVE	SAN ANTONIO SAN ANTONIO	TX TX	78201 78228
PEREZ MANUEL F & MARILU	2014 CINCINNATI AVE	SAN ANTONIO	TX	78228
PEREZ ROBERTO FLORES	2047 CINCINNATI AVE	SAN ANTONIO	TX	78228
PEREZ TERESA F & AMPARO L	1107 WAVERLY	SAN ANTONIO	TX	78201
PEREZ VERONICA BARRAGAN	1415 WAVERLY	SAN ANTONIO	TX	78201
PINA FLORA	1703 KENTUCKY AVE	SAN ANTONIO	TX	78201
POORE JAMES E & REBECCA M	2530 W WOODLAWN	SAN ANTONIO	TX	78228
PORTALES BRENDA	1802 N HAMILTON AVE	SAN ANTONIO	TX	78201
PORTALES MARIA VICTORIA	1132 KENTUCKY AVE	SAN ANTONIO	TX	78201
PRADO BERTHA G	2938 W ASHBY PL	SAN ANTONIO	TX	78228
PREMIER ANTIQUE STUCCO LLC	1437 CULEBRA RD	SAN ANTONIO	TX	78201
PRIDDY GLORIA CONNOLLY	2010 N ELMENDORF	SAN ANTONIO	TX	78201
PRIETO DAMIAN & MERCEDES	416 PEACOCK	SAN ANTONIO	TX	78201
PROSPECT HILL LODGE # 1247 A F & A M	3238 W FRENCH PL	SAN ANTONIO	TX	78228
PUENTE BEATRICE R & RAYMOND S RAMIREZ ET AL	1327 CULEBRA RD	SAN ANTONIO	TX	78201
PUENTE GILBERTO & ESTHER	1937 WAVERLY	SAN ANTONIO	TX	78228
PUENTE JOSE S	2434 W WOODLAWN	SAN ANTONIO	TX	78228
PUENTE MARCOS & LINDSEY	2006 W WOODLAWN	SAN ANTONIO	TX	78201
PUENTE ROBERT P & WIFE	3004 W ASHBY PL	SAN ANTONIO	TX	78228
PUENTES LLINDA JEAN & ALBERTO III	1711 KENTUCKY AVE	SAN ANTONIO	TX	78201
QUEVEDO IRIS YVETTE	1407 WAVERLY	SAN ANTONIO	TX	78201
QUINONEZ ELIAS M	2623 W CRAIG PL	SAN ANTONIO	TX	78228
QUINTERO ALEJANDRO	2051 CINCINNATI AVE	SAN ANTONIO	TX	78228
QUINTERO EDWARD M & BEATRICE T	1614 TEXAS AVE	SAN ANTONIO	TX	78201
RAMIREZ ADRIAN SR & ELIA M	1246 WAVERLY	SAN ANTONIO	TX	78201
RAMIREZ DANIEL	202 S JOSEPHINE TOB	IN SAN ANTONIO	TX	78201

Property Owner	Pro	perty Address		
RAMIREZ ELVIRA	1231 WAVERLY	SAN ANTONIO	TX	78201
RAMIREZ ELVIRA Y	1923 W CRAIG PL	SAN ANTONIO	TX	78201
RAMIREZ HOMERO & PATRICIA	2043 W CRAIG PL	SAN ANTONIO	TX	78201
RAMIREZ JOE & CRUZ EST OF	849 TEXAS AVE	SAN ANTONIO	TX	78201
RAMIREZ JOHN A	618 E BANDERA RD	SAN ANTONIO	TX	78228
RAMIREZ JUSTO	1624 KENTUCKY AVE	SAN ANTONIO	TX	78201
RAMIREZ LEE GARCIA	1042 KENTUCKY AVE	SAN ANTONIO	TX	78201
RAMIREZ LOUIS Y	1923 CINCINNATI AVE	SAN ANTONIO	TX	78228
RAMIREZ MACARIO (MAC) M	1931 W FRENCH PL	SAN ANTONIO	TX	78201
RAMIREZ MARIA & TIMOTEO	1713 TEXAS AVE	SAN ANTONIO	TX	78201
RAMIREZ RAFAEL S JR	1106 WAVERLY	SAN ANTONIO	TX	78201
RAMIREZ RAYMOND S & CARRIE RITA JIMENEZ ET AL	1243 CULEBRA RD	SAN ANTONIO	TX	78201
RAMIREZ SANTIAGO G	904 WAVERLY	SAN ANTONIO	TX	78201
RAMIREZ TONY C/S	2001 WAVERLY	SAN ANTONIO	TX	78228
RAMIREZ YVETTE	1800 W WOODLAWN	SAN ANTONIO		78226 78201
			TX	
RAMON ALE LARDED A & FLOIGE	202 JOSEPHINE TOBIN	SAN ANTONIO SAN ANTONIO	TX	78201
RAMON ALEJARDRO A & ELOISE	2635 W CRAIG PL		TX	78228
RAMON CESAR A & GLORIA M	1410 TEXAS AVE	SAN ANTONIO	TX	78201
RAMON PETRA R	2219 N ELMENDORF	SAN ANTONIO	TX	78201
RAMOS DIANA CARREON	1815 W CRAIG PL	SAN ANTONIO	TX	78201
RAMOS EDGAR M & HERRERA DIANA E	111 EMORY	SAN ANTONIO	TX	78228
RAMOS MARTIN JR	2122 CINCINNATI AVE	SAN ANTONIO	TX	78228
RAMOS MIRIAM ARICETA OLIVA	2952 W FRENCH PL	SAN ANTONIO	TX	78228
RAMOS MIRIAM ARICETA OLIVA	2948 W FRENCH PL	SAN ANTONIO	TX	78228
RAMOS MIRIAM ARICETA OLIVA	439 GERMANIA ST	SAN ANTONIO	TX	78228
RAMOS REBECCA C	1830 W WOODLAWN	SAN ANTONIO	TX	78201
RANGEL ESTHER	1924 W CRAIG PL	SAN ANTONIO	TX	78201
RANGEL GENEVIEVE EST OF c/o ESTRELLITA R ECHTER-HOFF	1210 KENTUCKY AVE	SAN ANTONIO	TX	78201
RANGEL GLORIA JEAN	2907 W FRENCH PL	SAN ANTONIO	TX	78228
RANGEL RAUL R & TOMMIE O	1918 KENTUCKY AVE	SAN ANTONIO	TX	78228
RAYMOND LIVING TRUST, RAYMOND PAUL L & RAQUEL GUTIERREZ	1935 TEXAS AVE	SAN ANTONIO	TX	78228
RAZURI LUCINDA R	2022 TEXAS AVE	SAN ANTONIO	TX	78228
REIL PAULINE L	2839 W FRENCH PL	SAN ANTONIO	TX	78228
REINA REYNALDO R	2312 W CRAIG PL	SAN ANTONIO	TX	78201
REINA RONALD F ETAL	1135 CULEBRA RD	SAN ANTONIO	TX	78201
RENAUD LEANDRO	1151 CULEBRA RD	SAN ANTONIO	TX	78201
RESENDEZ RAMIRO	1115 KENTUCKY AVE	SAN ANTONIO	TX	78201
RETA BETTY J & ROSEMARY CAULDER & RAYMOND P	1215 WAVERLY	SAN ANTONIO	TX	78201
RODRIGUEZ				
REYES ADAM	1715 CULEBRA RD	SAN ANTONIO	TX	78201
REYES CLAUDIA	1214 WAVERLY	SAN ANTONIO	TX	78201
REYES MARIA & IVAN	2711 W FRENCH PL	SAN ANTONIO	TX	78201
REYES PHILLIP Q & CONNIE M	2011 CINCINNATI AVE	SAN ANTONIO	TX	78228
REYES SYLVIA P	1615 WAVERLY	SAN ANTONIO	TX	78201
REYNA ISABEL H	1115 WAVERLY	SAN ANTONIO	TX	78201
REYNA LOUIS P & STELLA L	2023 CINCINNATI AVE	SAN ANTONIO	TX	78228
REYNA PROPERTIES L P	1934 CINCINNATI AVE	SAN ANTONIO	TX	78228

Property Owner	Pr	operty Address		
REYNA PROPERTIES L P	511 WILSON	SAN ANTONIO	TX	78228
REYNA PROPERTIES L P	1911 CINCINNATI AVE	SAN ANTONIO	TX	78228
REYNA PROPERTIES L P	842 TEXAS AVE	SAN ANTONIO	TX	78201
REYNA RAYMOND & SYLVIA	2438 W WOODLAWN	SAN ANTONIO	TX	78228
REYNA RODOLFO P	1250 KENTUCKY AVE	SAN ANTONIO	TX	78201
REYNAGA MARIA G	2413 W CRAIG PL	SAN ANTONIO	TX	78201
REYNOLDS HAROLD W	106 VOLLUM AVE	SAN ANTONIO	TX	78201
RICE RANDOLPH K & CANALES AMERICO R	1506 CINCINNATI AVE	SAN ANTONIO	TX	78201
RICO GUADALUPE U	2011 N ELMENDORF	SAN ANTONIO	TX	78201
RIOS DANIEL & JUDY	1117 KENTUCKY AVE	SAN ANTONIO	TX	78201
RIOS IRMA	218 JOSEPHINE TOBIN	SAN ANTONIO	TX	78201
RIOS RAUL A	1923 CULEBRA RD	SAN ANTONIO	TX	78201
RIVAS BELISARIO P & GABRIELA G AGUILAR	1308 WAVERLY	SAN ANTONIO	TX	78201
RIVERA LIBRADO M & ALICIA L	1719 WAVERLY	SAN ANTONIO	TX	78201
RIVERA MANUEL S & CYNTHIA R HERNANDEZ	1324 KENTUCKY AVE	SAN ANTONIO	TX	78201
RIVERA NIDIA ESTRADA	105 EPWORTH	SAN ANTONIO	TX	78228
RIVERA VENANCIO G & MAGDALENA	1947 W ASHBY PL	SAN ANTONIO	TX	78201
ROBALIN ELIZABETH M EST OF	1247 CULEBRA RD	SAN ANTONIO	TX	78201
ROBINSON ROBIN L	1414 TEXAS AVE	SAN ANTONIO	TX	78201
ROBLEDO SIMON & ANGELINA	2035 W CRAIG PL	SAN ANTONIO	TX	78201
ROBLES GARY & MONICA G	106 ALEXANDER	SAN ANTONIO	TX	78201
ROBLES VICTORIA C	110 ALEXANDER	SAN ANTONIO	TX	78201
ROBOLLOSO SOFIA H	2014 WAVERLY	SAN ANTONIO	TX	78228
ROCHA EDDIE & MARIA E	1135 WAVERLY	SAN ANTONIO	TX	78201
ROCHA LUIS A	815 GOODRICH AVE	SAN ANTONIO	TX	78201
ROCHA RAUL R & LORETTA C	2023 W CRAIG PL	SAN ANTONIO	TX	78201
RODRIGUEZ ROBERTO C & KARINA P	1835 TEXAS AVE	SAN ANTONIO	TX	78228
RODRIGUEZ ABEL L & RAQUEL V	1627 TEXAS AVE	SAN ANTONIO	TX	78201
RODRIGUEZ ANGELA G	1834 W WOODLAWN	SAN ANTONIO	TX	78201
RODRIGUEZ AUGUSTINE JR	1128 KENTUCKY AVE	SAN ANTONIO	TX	78201
RODRIGUEZ CARLOS M & WIFE	1921 W ASHBY PL	SAN ANTONIO	TX	78201
RODRIGUEZ E G & MINERVA G	1613 KENTUCKY AVE	SAN ANTONIO	TX	78201
RODRIGUEZ ERNEST	1606 TEXAS AVE	SAN ANTONIO	TX	78201
RODRIGUEZ ERNESTO & WF	1423 KENTUCKY AVE	SAN ANTONIO	TX	78201
RODRIGUEZ FRANCESCA M EST OF	1310 KENTUCKY AVE	SAN ANTONIO	TX	78201
RODRIGUEZ FRANCISCO J & MARIA ISABEL	1734 W WOODLAWN	SAN ANTONIO	TX	78201
RODRIGUEZ HECTOR V & BEATRIZ	1620 KENTUCKY AVE	SAN ANTONIO	TX	78201
RODRIGUEZ JAMES A	1243 KENTUCKY AVE	SAN ANTONIO	TX	78201
RODRIGUEZ JESUS & PATRICIA	501 WILSON	SAN ANTONIO	TX	78228
RODRIGUEZ JESUS G & PATRICIA C	1611 CULEBRA RD	SAN ANTONIO	TX	78201
RODRIGUEZ JOE	214 WILSON	SAN ANTONIO	TX	78201
RODRIGUEZ JOE & MAURICIA G	1815 KENTUCKY AVE	SAN ANTONIO	TX	78201
RODRIGUEZ JOHATHAN & ANNETTE GARZA LOPEZ	2807 W FRENCH PL	SAN ANTONIO	TX	78228
RODRIGUEZ JUAN & RODRIGUEZ DELLA D	1119 WAVERLY	SAN ANTONIO	TX	78201
RODRIGUEZ JUAN C & ANA MARIA	2010 WAVERLY	SAN ANTONIO	TX	78228
RODRIGUEZ JUAN V	1522 KENTUCKY AVE	SAN ANTONIO	TX	78201

Property Owner	Prop	erty Address		
RODRIGUEZ LETICIA	1314 WAVERLY	SAN ANTONIO	TX	78201
RODRIGUEZ LILLIAN	1614 WAVERLY	SAN ANTONIO	TX	78201
RODRIGUEZ MARTIN G & DIANA	2035 CINCINNATI AVE	SAN ANTONIO	TX	78228
RODRIGUEZ MARTIN JR & JENNIFER P	2019 CINCINNATI AVE	SAN ANTONIO	TX	78228
RODRIGUEZ NORMA G & ELIZONDA MICHAEL A	1700 KENTUCKY AVE	SAN ANTONIO	TX	78201
RODRIGUEZ OFELIA	1622 WAVERLY	SAN ANTONIO	TX	78201
RODRIGUEZ OSCAR & MODESTA S	946 WAVERLY	SAN ANTONIO	TX	78201
RODRIGUEZ RAMONA V	3228 W ASHBY PL	SAN ANTONIO	TX	78228
RODRIGUEZ RAYMOND G	1234 KENTUCKY AVE	SAN ANTONIO	TX	78201
RODRIGUEZ RAYMUNDO & HUERTA HERIBERTO A	3007 W ASHBY PL	SAN ANTONIO	TX	78228
RODRIGUEZ VENTURA BEN & CARMEN MOLINA RODRIGUEZ	1431 CULEBRA RD	SAN ANTONIO	TX	78201
RODRIGUEZ VIOLANDA E	2607 W CRAIG PL	SAN ANTONIO	TX	78228
RODRIGUEZ YVONNE P	1709 N ELMENDORF	SAN ANTONIO	TX	78201
ROJAS MARIA C	2039 W CRAIG PL	SAN ANTONIO	TX	78201
ROMO RENE H & ANNA MARIE	2311 N ELMENDORF	SAN ANTONIO	TX	78201
ROSALES BETTY ANN	2819 W FRENCH PL	SAN ANTONIO	TX	78228
ROSALES JESSE E & EVA	2818 W FRENCH PL	SAN ANTONIO	TX	78228
ROSAS DAVID H	915 TEXAS AVE	SAN ANTONIO	TX	78201
ROSAS LIDIA V & GUADALUPE A MUNOZ JR	1423 WAVERLY	SAN ANTONIO	TX	78201
RUBIO ERNEST V & ROSALINDA	3234 W ASHBY PL	SAN ANTONIO	TX	78228
RUIZ DAVID B & CYNTHIA ANN	1512 KENTUCKY AVE	SAN ANTONIO	TX	78201
RUIZ GLORIA	2002 W WOODLAWN	SAN ANTONIO	TX	78201
RUIZ JOHN N & MARISSA A	1707 TEXAS AVE	SAN ANTONIO	TX	78201
RUIZ MONICA & MONICA MAXINE	2042 W WOODLAWN	SAN ANTONIO	TX	78201
RUIZ SANDRA A & LUIS R II	2736 W CRAIG PL	SAN ANTONIO	TX	78228
RUIZ ZULEMA A	2002 W CRAIG PL	SAN ANTONIO	TX	78201
SAAVEDRA BERTHA	2005 WAVERLY	SAN ANTONIO	TX	78228
SAENZ LOUIS JR & LUCILLE P	1957 WAVERLY	SAN ANTONIO	TX	78228
SAENZ MARIA E	1950 W ASHBY PL	SAN ANTONIO	TX	78201
SAENZ OLIVIA ROCHA	1409 KENTUCKY AVE	SAN ANTONIO	TX	78201
SAENZ VALENTIN O & MATILDE	2119 CINCINNATI AVE	SAN ANTONIO	TX	78228
SAENZ VIRGINIA DIANNA	2410 W WOODLAWN	SAN ANTONIO	TX	78228
SAIZ RAYMOND	3030 W ASHBY PL	SAN ANTONIO	TX	78228
SALAS CHARON	2823 W FRENCH PL	SAN ANTONIO	TX	78228
SALAS SHARON	821 TEXAS AVE	SAN ANTONIO	TX	78201
SALAS SYLVIA CARMONA	1038 TEXAS AVE	SAN ANTONIO	TX	78201
SALAS SYLVIA CARMONA	1038 TEXAS AVE	SAN ANTONIO	TX	78201
SALAS SYLVIA CARMONA	1038 TEXAS AVE	SAN ANTONIO	TX	78201
SALAZAR ANTONIO T & ROSA M	905 WAVERLY	SAN ANTONIO	TX	78201
SALAZAR FLAVIO C & CONNIE P HERNANDEZ SALAZAR HECTOR W	1227 WAVERLY 3010 W ASHBY PL	SAN ANTONIO SAN ANTONIO	TX TX	78201 78228
SALAZAR ROBERTO & GUADALUPE SALDANA AURORA P	1921 N ZARZAMORA 3252 W ASHBY PL	SAN ANTONIO SAN ANTONIO	TX TX	78201 78228
SALDANA MARIA C	1810 W CRAIG PL	SAN ANTONIO	TX	78201
SALDANA MARIA C SALDANA TESTAMENTARY TR	1822 W CRAIG PL	SAN ANTONIO	TX	78201 78201
SALDANA TESTAMENTARY TR	1818 W CRAIG PL	SAN ANTONIO	TX	78201
ONLUNING TESTAINENTANT IN	1010 W CRAIG FL	SAIN AINTOINIO	1 ^	10201

Property Owner	Pr	operty Address		
SALGADO PEDRO L & ELSA	1935 WAVERLY	SAN ANTONIO	TX	78228
SALINAS EDUARDO & CONSUELO	1803 TEXAS AVE	SAN ANTONIO	TX	78228
SALINAS EDUARDO & CONSUELO	1805 TEXAS AVE	SAN ANTONIO	TX	78228
SALINAS EDUARDO & CONSUELO MORENO	1706 KENTUCKY AVE	SAN ANTONIO	TX	78201
SALINAS JESSE A & JACINTA R	2611 W CRAIG PL	SAN ANTONIO	TX	78228
SALMON YOLANDA	1523 WAVERLY	SAN ANTONIO	TX	78201
SALVATION ARMY INC	2918 W ASHBY PL	SAN ANTONIO	TX	78228
SALVATION ARMY INC	519 WILSON	SAN ANTONIO	TX	78228
SALVATION ARMY INC	W ASHBY	SAN ANTONIO	TX	78201
SALVATION ARMY INC	2809 W ASHBY	SAN ANTONIO	TX	78201
SALVATION ARMY INC	2806 W ASHBY	SAN ANTONIO	TX	78201
SALVATION ARMY INC	2710 W ASHBY PL	SAN ANTONIO	TX	78201
SALVATION ARMY INC	2709 W ASHBY PL	SAN ANTONIO	TX	78201
SALVATION ARMY INC	2603 W ASHBY PL	SAN ANTONIO	TX	78201
SAN ANTONIO HOUSING DEVELOPMENT CORP	1706 CINCINNATI AVE	SAN ANTONIO	TX	78201
SAN ANTONIO ISD	1930 WAVERLY	SAN ANTONIO	TX	78228
SAN ANTONIO ISD	1016 KENTUCKY AVE	SAN ANTONIO	TX	78201
SAN ANTONIO ISD	1014 WAVERLY	SAN ANTONIO	TX	78201
SAN ANTONIO ISD	1014 KENTUCKY AVE	SAN ANTONIO	TX	78201
SAN ANTONIO ISD	1012 KENTUCKY AVE	SAN ANTONIO	TX	78201
SAN ANTONIO RIVER AUTHORITY	1042 WAVERLY	SAN ANTONIO	TX	78201
SANCHEZ AMELIA L	1606 WAVERLY	SAN ANTONIO	TX	78201
SANCHEZ ANGELITA & MOSIAC LAND TRUST	1914 TEXAS AVE	SAN ANTONIO	TX	78228
SANCHEZ CARLOS M	1123 WAVERLY 1	SAN ANTONIO	TX	78201
SANCHEZ CARLOS M	1123 WAVERLY	SAN ANTONIO	TX	78201
SANCHEZ EVA	830 TEXAS AVE	SAN ANTONIO	TX	78201
SANCHEZ FERNANDO E & LYDIA	1521 CULEBRA RD	SAN ANTONIO	TX	78201
SANCHEZ JESUS JR	2025 TEXAS AVE	SAN ANTONIO	TX	78228
SANCHEZ MARTIN J & ROSA N	1834 TEXAS AVE	SAN ANTONIO	TX	78228
SANCHEZ MARTIN JAIME	1913 N ZARZAMORA	SAN ANTONIO	TX	78201
SANCHEZ MARTIN THOMAS	1222 KENTUCKY AVE	SAN ANTONIO	TX	78201
SANCHEZ OLIVIA Z	2043 CINCINNATI AVE	SAN ANTONIO	TX	78228
SANCHEZ SYLVIA ANN	1910 TEXAS AVE 1746 W CRAIG PL	SAN ANTONIO	TX	78228
SANCHEZ VINCENT III SANDOVAL CHRISTOPHER R SR & DORIS F	2139 CINCINNATI AVE	SAN ANTONIO SAN ANTONIO	TX TX	78201 78228
SANTOS PETE & LILIA	2005 TEXAS AVE	SAN ANTONIO	TX	78228
SANTOS PETE & LILIA SANTOS YOLANDA MARIE & RICHARD P HOLGIN	1206 KENTUCKY AVE	SAN ANTONIO	TX	78228 78201
SARABIA JOSE LUIS & ORALIA	1519 KENTUCKY AVE	SAN ANTONIO	TX	78201
SARN PHAN & YEONG HAY	2814 W FRENCH PL	SAN ANTONIO	TX	78228
SARN PHON RATHANAK & SREYRATH THEK	2730 W CRAIG PL	SAN ANTONIO	TX	78228
SCHMID JOSEPH & MARY B	3014 W ASHBY PL	SAN ANTONIO	TX	78228
SCHMIDTZENSKY ROBERT WAYNE	1602 WAVERLY	SAN ANTONIO	TX	78201
SCHUBACK PHIL B	1619 CINCINNATI AVE	SAN ANTONIO	TX	78201
SECURITY NATIONAL BANK	120 ST CLOUD	SAN ANTONIO	TX	78228
SECURITY NATIONAL BANK c/o SOUTHTRUST BANK	100 ST CLOUD	SAN ANTONIO	TX	78228
SEGOVIA ROGER O & ELVA HERNANDEZ	1214 KENTUCKY AVE	SAN ANTONIO	TX	78201
			•	

Property Owner	Pro	operty Address		
SEPULVEDA GENARO O & SOVIEDA	2922 W ASHBY PL	SAN ANTONIO	TX	78228
SERRANO MARISELA	1322 TEXAS AVE	SAN ANTONIO	TX	78201
SERRATO AURORA & PEDRO & FELIPA A VASQUEZ	2507 W CRAIG PL	SAN ANTONIO	TX	78201
SERVIN MARCO A & JOSEFINA A	1005 WAVERLY	SAN ANTONIO	TX	78201
SHEPPARD YOLANDA A	1847 W CRAIG PL	SAN ANTONIO	TX	78201
SIECZYNSKI JERZY F	1806 W CRAIG PL	SAN ANTONIO	TX	78201
SIGMOR #531	1419 CULEBRA RD	SAN ANTONIO	TX	78201
SILVA CARLOS	2017 TEXAS AVE	SAN ANTONIO	TX	78228
SILVA DOMINGO R & MARIA C	1223 WAVERLY	SAN ANTONIO	TX	78201
SILVA MANUEL S & EVANGELINA	1242 WAVERLY	SAN ANTONIO	TX	78201
SILVA MAYO & ADRIANA	1727 WAVERLY	SAN ANTONIO	TX	78201
SILVA ROSALINDA FARIAS ETAL	2043 WAVERLY	SAN ANTONIO	TX	78228
SMITH ELIZABETH CAROLINA	1722 WAVERLY	SAN ANTONIO	TX	78201
SMITH KENNETH M	2143 CINCINNATI AVE	SAN ANTONIO	TX	78228
SMITH KENNETH M	2151 CINCINNATI AVE	SAN ANTONIO	TX	78228
SMITH KENNETH M	2200 CINCINNATI AVE	SAN ANTONIO	TX	78228
SOLIS DOLORES R	1934 W WOODLAWN	SAN ANTONIO	TX	78201
SOSA LAURA J	1202 WAVERLY	SAN ANTONIO	TX	78201
SOTO ARGELIA	832 TEXAS AVE	SAN ANTONIO	TX	78201
SOTO CYNTHIA D	434 JOSEPHINE TOBIN	SAN ANTONIO	TX	78201
SOTO HAZEL	1924 CINCINNATI AVE	SAN ANTONIO	TX	78228
SOUTHTRUST BANK	100 ST CLOUD	SAN ANTONIO	TX	78228
SPECKMAN DAVID L	2613 W FRENCH PL	SAN ANTONIO	TX	78201
SPECKMAN DAVID L	2609 W FRENCH PL	SAN ANTONIO	TX	78201
STARIN ELVIRA	1924 KENTUCKY AVE	SAN ANTONIO	TX	78228
STATE OF TEXAS	E BANDERA RD	SAN ANTONIO	TX	78228
STATE OF TEXAS	E BANDERA RD	SAN ANTONIO	TX	78228
STATE OF TEXAS	TEXAS AVE	SAN ANTONIO	TX	78201
STATE OF TEXAS	E BANDERA RD	SAN ANTONIO	TX	78201
STATE OF TEXAS	2038 WAVERLY	SAN ANTONIO	TX	78201
STAUDT CATHERINE	207 EPWORTH	SAN ANTONIO	TX	78228
STELLEMA KATHLEEN	165 JOSEPHINE TOBIN	SAN ANTONIO	TX	78201
STEPHENS WALTER W & I	1922 TEXAS AVE 1	SAN ANTONIO	TX	78228
STEPHENS WALTER W & I	1922 TEXAS AVE	SAN ANTONIO	TX	78228
SUAREZ JOSE Y & MARTINEZ ROMANA	1114 WAVERLY	SAN ANTONIO	TX	78201
SUNBELT BUSINESS & MARKETING CONSULTANTS INC		SAN ANTONIO	TX	78201
SUNIGA MARTHA N	2430 W WOODLAWN	SAN ANTONIO	TX	78228
SWAALEY LARRY J	2038 W CRAIG PL	SAN ANTONIO	TX	78201
SWEET MILDRED	1742 W WOODLAWN	SAN ANTONIO	TX	78201
TAMAYO VERONICA	2910 W ASHBY PL	SAN ANTONIO	TX	78228
TAMEZ BAYMOND & ESTEFANA	2403 N ZARZAMORA	SAN ANTONIO	TX	78201
TAMEZ RAYMOND & ESTEFANA	1717 KENTUCKY AVE	SAN ANTONIO	TX	78201
TAPIN MANUEL B	1147 WAVERLY	SAN ANTONIO	TX	78201
TARIN MANUEL B	1419 WAVERLY	SAN ANTONIO	TX	78201
TELLEZ CONSUELO D	2034 W CRAIG PL	SAN ANTONIO	TX	78201
TELLEZ CONSUELO P	2022 W CRAIG PL	SAN ANTONIO	TX	78201

Property Owner		Property Address		
TELLEZ JOSE R	1515 TEXAS AVE	SAN ANTONIO	TX	78201
TENIENTE JULIO RICHARD & ORALIA O	1139 WAVERLY	SAN ANTONIO	TX	78201
TERRAZAS EUDELIA C	2752 W CRAIG PL	SAN ANTONIO	TX	78228
TERRAZAS FRANCISCO M	1147 KENTUCKY AVE	SAN ANTONIO	TX	78201
TERRY WALTER D & ANNIE M	2737 W CRAIG PL	SAN ANTONIO	TX	78228
TERRY WALTER D & ANNIE MAE	2552 W WOODLAWN	SAN ANTONIO	TX	78228
TEXAS TRANSPORTATION COMMISS	622 E BANDERA RD	SAN ANTONIO	TX	78228
TEY EDNA	1609 TEXAS AVE	SAN ANTONIO	TX	78201
THE SARAH ROBERTS FRENCH HOME	1315 TEXAS AVE	SAN ANTONIO	TX	78201
THEALL CHRISTOPHER C	1830 TEXAS AVE	SAN ANTONIO	TX	78228
TILLMAN DEAN F	2030 CINCINNATI AVE	SAN ANTONIO	TX	78228
TIMPE DOUGLAS & VICTORIA	1804 N HAMILTON AVE	SAN ANTONIO	TX	78201
TOBIAS ANTHONY	1209 KENTUCKY AVE	SAN ANTONIO	TX	78201
TORRALVA MARY ANN	1902 CINCINNATI AVE	SAN ANTONIO	TX	78228
TORRALVA TERESA	1715 WAVERLY	SAN ANTONIO	TX	78201
TORRES CHARLES R	2926 W ASHBY PL	SAN ANTONIO	TX	78228
TORRES JOE DEJESUS & MARIA ELENA	2803 W FRENCH PL	SAN ANTONIO	TX	78228
TORRES JOSE & ELVIRA G	1122 WAVERLY	SAN ANTONIO	TX	78201
TORRES RALPH G & ORALIA V	1402 WAVERLY	SAN ANTONIO	TX	78201
TORREZ JULIAN M	1127 WAVERLY	SAN ANTONIO	TX	78201
TOVAR CECILIA	1143 CULEBRA RD	SAN ANTONIO	TX	78201
TOVAR CECILIA	1131 CULEBRA RD	SAN ANTONIO	TX	78201
TOVAR GLORIA C A/K/A CONSUELO	909 WAVERLY	SAN ANTONIO	TX	78201
TOVAR GUADALUPE P	1423 TEXAS AVE	SAN ANTONIO	TX	78201
TOWNSEND MICHAEL J & DIANE C	1931 CINCINNATI AVE	SAN ANTONIO	TX	78228
TREJO IRMA	1318 KENTUCKY AVE	SAN ANTONIO	TX	78201
TREJO LUI S	917 WAVERLY	SAN ANTONIO	TX	78201
TRENCHARD KATHLEEN	105 JOSEPHINE TOBIN	SAN ANTONIO	TX	78201
TREVINO ADOLFO M JR	617 GOODRICH AVE	SAN ANTONIO	TX	78201
TREVINO ADOLFO M JR	1502 WAVERLY	SAN ANTONIO	TX	78201
TREVINO ALFONSO R & CARMEN C	2013 TEXAS AVE	SAN ANTONIO	TX	78228
TREVINO ARMANDO C & MARIA E	2006 TEXAS AVE	SAN ANTONIO	TX	78228
TREVINO ARTHUR S & GUADALUPE G	2026 CINCINNATI AVE	SAN ANTONIO	TX	78228
TREVINO BERNADETTE	2500 W WOODLAWN	SAN ANTONIO	TX	78228
TREVINO BERNICE P	2436 W WOODLAWN	SAN ANTONIO	TX	78228
TREVINO CECILIA FLORES ETAL	3226 W FRENCH PL	SAN ANTONIO	TX	78228
TREVINO DORA A	1610 CINCINNATI AVE	SAN ANTONIO	TX	78201
TREVINO JOE F & EDELMIRA	2038 CINCINNATI AVE	SAN ANTONIO	TX	78228
TREVINO JUAN A & M LETICIA	WAVERLY	SAN ANTONIO	TX	78201
TREVINO JUAN A & M LETICIA	916 WAVERLY	SAN ANTONIO	TX	78201
TREVINO JUAN A & MARIA L	912 WAVERLY	SAN ANTONIO	TX	78201
TREVINO JUAN JOSE & MARTHA	1403 WAVERLY	SAN ANTONIO	TX	78201
TREVINO RAYMOND D & MARTHA	1134 WAVERLY	SAN ANTONIO	TX	78201
TRISTAN JAMES & JOANNE	2241 CINCINNATI AVE	SAN ANTONIO	TX	78228
TRISTAN JAMES & JOANNE	502 E BANDERA RD	SAN ANTONIO	TX	78228
TRISTAN JAMES & JOANNE	1603 TEXAS AVE	SAN ANTONIO	TX	78201

Property Owner		Property Address		
TRUJILLO ESTHER C	2050 W WOODLAWN	SAN ANTONIO	TX	78201
TUCKER TIMOTHY E & LYDIA T	1943 W FRENCH PL	SAN ANTONIO	TX	78201
UGARTE VIRGINIA	2046 W WOODLAWN	SAN ANTONIO	TX	78201
ULBRICH ZILLAH C ET AL	1730 W WOODLAWN	SAN ANTONIO	TX	78201
UNKNOWN	2713 W CRAIG PL	SAN ANTONIO	TX	78228
UNKNOWN	1247 WAVERLY	SAN ANTONIO	TX	78201
URDIALES CALEB & CASTELLEJA MARISOL	1610 KENTUCKY AVE	SAN ANTONIO	TX	78201
URDIALES RAUL A JR & GUADALUPE C	1902 TEXAS AVE	SAN ANTONIO	TX	78228
URESTI PATRICK R & IRENE L	1718 TEXAS AVE	SAN ANTONIO	TX	78201
URESTI PATRICK R & IRENE L	1714 TEXAS AVE	SAN ANTONIO	TX	78201
URIAS GILBERT Y & GLORIA Q	2702 W CRAIG PL	SAN ANTONIO	TX	78228
URIEGAS MARY A	2826 W FRENCH PL	SAN ANTONIO	TX	78228
URRABAZO MARTHA	1902 W WOODLAWN	SAN ANTONIO	TX	78201
USRP FUNDING 2001-A LP	2107 CULEBRA RD	SAN ANTONIO	TX	78228
VALAGUE JOE C & REBECCA E	2834 W FRENCH PL	SAN ANTONIO	TX	78228
VALDES YOLANDA S	1202 KENTUCKY AVE	SAN ANTONIO	TX	78201
VALDEZ ARTURO H & ELVIRA V	2721 W CRAIG PL	SAN ANTONIO	TX	78228
VALDEZ BERNARDO ETAL	1303 CULEBRA RD	SAN ANTONIO	TX	78201
VALDEZ ESTELLA P ET AL	1619 KENTUCKY AVE	SAN ANTONIO	TX	78201
VALDEZ ISABEL	2638 W CRAIG PL	SAN ANTONIO	TX	78228
VALDEZ MARIA E	1913 TEXAS AVE	SAN ANTONIO	TX	78228
VALDEZ MARIA ELENA c/o MARIA ELENA SEPULVEDA	1824 W WOODLAWN	SAN ANTONIO	TX	78201
VALDEZ MARY JANE	2914 W FRENCH PL	SAN ANTONIO	TX	78228
VALDIVIA LUIS	1802 CINCINNATI AVE	SAN ANTONIO	TX	78201
VALENCIA ANITA ESTER & MARIO I	2025 W FRENCH PL	SAN ANTONIO	TX	78201
VALERA YOLANDA M	2010 CINCINNATI AVE	SAN ANTONIO	TX	78228
VALLEJO SONIA A	2142 CINCINNATI AVE	SAN ANTONIO	TX	78228
VALVO MARCIA	1823 W CRAIG PL	SAN ANTONIO	TX	78201
VANDERVORT ALBERT & REGINA	1935 W CRAIG PL	SAN ANTONIO	TX	78201
VARGAS BARTOLO & SANDRA C	2211 N ELMENDORF	SAN ANTONIO	TX	78201
VARGAS DAVID & ALICE R	1946 TEXAS AVE	SAN ANTONIO	TX	78228
VASQUEZ ADAN JR	1219 KENTUCKY AVE	SAN ANTONIO	TX	78201
VASQUEZ ELODIA MORENO	2050 CINCINNATI AVE		TX	78228
VASQUEZ GUILLERMO & SONIA D	1811 TEXAS AVE	SAN ANTONIO	TX	78228
VASQUEZ JOE A	1703 TEXAS AVE	SAN ANTONIO	TX	78201
VASQUEZ JOSE A & MARCARITA	1715 KENTUCKY AVE	SAN ANTONIO	TX	78201
VASQUEZ JUAN & CYNTHIA	2512 W CRAIG PL	SAN ANTONIO	TX	78201
VASQUEZ JUAN & CYNTHIA	3018 W ASHBY PL	SAN ANTONIO	TX	78228
VASQUEZ RAYMUNDO & ZULEMA S	209 SAN ANTONIO AVI		TX	78201
VASQUEZ TOMASA VASQUEZ WILLIAM G & ELOISA	1818 TEXAS AVE 1623 WAVERLY	SAN ANTONIO SAN ANTONIO	TX TX	78228
				78201 78201
VASQUEZ WILLIAM G & ELOISA VAUGHN CHRISTOPHER & BRENDA	1251 CULEBRA RD 1902 W ASHBY PL	SAN ANTONIO SAN ANTONIO	TX TX	78201 78201
VAZQUEZ ELISEO	1219 CULEBRA RD	SAN ANTONIO SAN ANTONIO	TX	78201 78201
VAZQUEZ ELISEO VAZQUEZ ELISEO	1215 CULEBRA RD 1	SAN ANTONIO SAN ANTONIO	TX	78201 78201
VAZQUEZ ELISEO VAZQUEZ JUANITA & LORENZO A VAZQUEZ	1511 KENTUCKY AVE	SAN ANTONIO	TX	78201 78201
VALGOLZ JUNINIA & LONENZU A VAZQUEZ	ISTI KLINTOOKT AVE	JAN ANTONIO	1 /	10201

Property Owner	Pro	operty Address		
VEGA EMMA T	2010 W WOODLAWN	SAN ANTONIO	TX	78201
VEGA MARIA N	1514 CINCINNATI AVE	SAN ANTONIO	TX	78201
VELA CARLOS V & DELIA B	2029 TEXAS AVE	SAN ANTONIO	TX	78228
VELA JOSE A	1838 TEXAS AVE	SAN ANTONIO	TX	78228
VELA RICARDO G & NINFA V	2033 TEXAS AVE	SAN ANTONIO	TX	78228
VELASQUEZ CICERO R SR	2906 W FRENCH PL	SAN ANTONIO	TX	78228
VELASQUEZ JORGE G	814 WILSON	SAN ANTONIO	TX	78201
VELEZ JUAN A	2223 N ELMENDORF	SAN ANTONIO	TX	78201
VELIZ HOMERO & BENITA	941 WAVERLY	SAN ANTONIO	TX	78201
VENEGAS JOSE R & MARIA D HERNANDEZ	2934 W ASHBY PL	SAN ANTONIO	TX	78228
VILLALOBOS YOLANDA A & VICTOR M	828 TEXAS AVE	SAN ANTONIO	TX	78201
VILLALON CONCEPION & MARCOS JR	2606 W CRAIG PL	SAN ANTONIO	TX	78228
VILLALON MARCO JR & CONCEPTION VILLALON	3154 W FRENCH PL	SAN ANTONIO	TX	78228
VILLALON MARCOS & CONCEPCION	2615 W CRAIG PL	SAN ANTONIO	TX	78228
VILLALON MARCOS JR & CONCEPCION	3114 W FRENCH PL	SAN ANTONIO	TX	78228
VILLALON MARCOS JR & CONCEPCION	2614 W CRAIG PL	SAN ANTONIO	TX	78228
VILLALON MARCOS JR & CONCEPCION	2542 W WOODLAWN	SAN ANTONIO	TX	78228
VILLALON MARCUS JR & CONCEPTION	3218 W FRENCH PL	SAN ANTONIO	TX	78228
VILLALON XAVIER	2838 W FRENCH PL	SAN ANTONIO	TX	78228
VILLAREAL JOE	2610 W CRAIG PL	SAN ANTONIO	TX	78228
VILLAREAL OLIVIA G & ELIEZER U	2003 W CRAIG PL	SAN ANTONIO	TX	78201
VILLARREAL ELEAZAR	520 E BANDERA RD	SAN ANTONIO	TX	78228
VILLARREAL ESTELLA G	934 TEXAS AVE	SAN ANTONIO	TX	78201
VILLARREAL MANUEL G & MARY G	2911 W FRENCH PL	SAN ANTONIO	TX	78228
VILLARREAL MAURO L & MARICELA	2042 CINCINNATI AVE	SAN ANTONIO	TX	78228
VILLARREAL RUDY R & JOYCE FMLY LP	1227 KENTUCKY AVE	SAN ANTONIO	TX	78201
VILLARREAL SYLVIA C	1911 W CRAIG PL	SAN ANTONIO	TX	78201
VISION UNLIMITED CHURCH	922 WAVERLY	SAN ANTONIO	TX	78201
WAID MARTA TOVAR	911 WAVERLY	SAN ANTONIO	TX	78201
WALLACE MARIA TERESA	102 ALEXANDER	SAN ANTONIO	TX	78201
WAMSLEY GLORIA RAMIREZ	2314 W CRAIG PL	SAN ANTONIO	TX	78201
WEAVER ROY ANDREW JR	1511 TEXAS AVE	SAN ANTONIO	TX	78201
WEBER MARK D	224 ALEXANDER	SAN ANTONIO	TX	78201
WILEY THOMAS C & CHANDA DAY	1927 W CRAIG PL	SAN ANTONIO	TX	78201
WILLARS ROBERT	1318 WAVERLY	SAN ANTONIO	TX	78201
WILSON LARRY & OLGA	1951 CINCINNATI AVE	SAN ANTONIO	TX	78228
WOOD WILLIAM E & MARTHA L	1751 W CRAIG PL	SAN ANTONIO	TX	78201
WOODLAWN PARK LLC	2015 N ZARZAMORA	SAN ANTONIO	TX	78201
WOODS EVA R	430 E BANDERA RD	SAN ANTONIO	TX	78228
WRIGHT JAMES EDWARD & LISA MARIE	246 JOSEPHINE TOBIN	SAN ANTONIO	TX	78201
WRIGHT KATHERINE M	131 JOSEPHINE TOBIN	SAN ANTONIO	TX	78201
XIMENES ROBERT A	2830 W FRENCH PL	SAN ANTONIO	TX	78228
YBARRA DAVID	1814 TEXAS AVE	SAN ANTONIO	TX	78228 78201
YENNE REBECCA R YORK LEO L	1230 WAVERLY 2903 W ASHBY PL	SAN ANTONIO SAN ANTONIO	TX TX	78201 78228
YZAGUIRRE MARY			TX	78228 78201
I LAGUIRRE IVIAR I	1822 WAVERLY	SAN ANTONIO	IA	78201

Property Owner	Pro	perty Address		
ZAMARRIPA ARMIDA & JOSE	1504 WAVERLY	SAN ANTONIO	TX	78201
ZAMORA AMANCIO C & ROSA G	2135 CINCINNATI AVE	SAN ANTONIO	TX	78228
ZAMORA LEOPOLDO S & MARIA J	1851 TEXAS AVE	SAN ANTONIO	TX	78228
ZAMORA RAUL G & DOLORES	910 CINCINNATI AVE	SAN ANTONIO	TX	78201
ZAMORA VICK G & HELEN B	1702 WAVERLY	SAN ANTONIO	TX	78201
ZAPATA BIANCA M	1742 W CRAIG PL	SAN ANTONIO	TX	78201
ZAPATA JOSE A & DIANA	1939 W ASHBY PL	SAN ANTONIO	TX	78201
ZAPEDA INVESTMENTS LLC	1410 WAVERLY	SAN ANTONIO	TX	78201
ZATARAIN ERNEST	1718 N HAMILTON AVE	SAN ANTONIO	TX	78201
ZATARAIN JOHN & ELSIE	1722 N HAMILTON AVE	SAN ANTONIO	TX	78201
ZATARAIN JOHN S JR & WF	1811 KENTUCKY AVE	SAN ANTONIO	TX	78201
ZAVALA PEDRO III & TUESDAE ANN	1832 W CRAIG PL	SAN ANTONIO	TX	78201
ZEPEDA BELINDA	3039 W ASHBY PL	SAN ANTONIO	TX	78228
ZEPEDA DAVID ELISEO	1600 CINCINNATI AVE	SAN ANTONIO	TX	78201
ZERTUCHE JOSE CLAUDIO	3104 W FRENCH PL	SAN ANTONIO	TX	78228

APPENDIX E NCD MEETING SCHEDULE













NCD Meeting Schedule

Public Meetings

First Public Meeting October 21, 2009 Fenwick Elementary School

Second Public Meeting February 25, 2010 Fenwick Elementary School

Third Public Meeting August 30, 2010 Fenwick Elementary School

Planning Team Meetings

 October 5, 2009
 May 26, 2010
 August 11, 2010

 December 17, 2009
 June 2, 2010
 August 18, 2010

 January 21, 2010
 June 19, 2010
 August 25, 2010

March 4, 2010 June 23, 2010 September 16, 2010 March 31, 2010 July 1, 2010 September 22, 2010

May 5, 2010 July 14, 2010

May 17, 2010 August 5, 2010

Zoning Commission Meetings

Briefing: October 19, 2010

Consideration: November 2, 2010

City Council Meeting

November 18, 2010

ATTACHMENT 1

Zoning Commission Documentation

ZONING COMMISSION MINUTES

November 16, 2010

11. **ZONING CASE NUMBER Z2011010 (Council District 1 and 7):** A request for a change in zoning from multiple zoning districts to multiple zoning districts to add the Woodlawn Lake Neighborhood Conservation District-8 on multiple lots generally bound by Woodlawn Street to the north, Zarzamora Street to the east, Culebra Road to the south, and Bandera Road and St. Cloud Street to the west. Staff recommends approval.

Gary Edenburn, Case Manager, presented item.

The following citizen(s) appeared to speak:

Alejandro Soto, President of Woodlawn Lake Community Association, stated they are in support of this request. They feel this would help protect and preserve their neighborhood.

Alonzo Austin, stated he is new to the neighborhood and would like this case be continued to have more time to review how this would affect the neighborhood.

Annette Lopez, stated she is in opposition of this request. She expressed concerns with the notification process as they were never notified of the previous neighborhood meeting and feels this case needs to be further reviewed.

<u>Sylvia Villarreal</u>, stated she is also in opposition of this request. She also stated she was never invite nor notified of the numerous neighborhood meetings.

<u>Eduardo Salinas</u>, stated he is in opposition. He stated he was never aware of the neighborhood associations or meetings. He expressed concerns with how this would affect their property values.

<u>Pamela Martinez</u>, stated she lives within the proposed boundaries and attended the neighborhood meetings and does recall that at the end of each meeting this proposal was announced and was encourage to participate. She stated she supports this proposal as this would help protect their neighborhood.

November 16, 2010

6

Staff stated there were 1704 notices mailed out to the surrounding property owners, 11 returned in opposition and 14 returned in favor and Monticello Neighborhood Association is in support and Jefferson Neighborhood Association submitted a letter expressing their support. Staff received 5 calls expressing support and 3 calls expressing opposition.

COMMISSION ACTION

The motion was made by Commissioner Christian seconded by Commissioner Martinez to recommend approval.

AYES: Tiller, Ornelas, Christian, Cole, Myers, Anguiano, Martinez

NAY: None

THE MOTION CARRIED

12. There being no further business, the meeting was adjourned at 2:57 p.m.

APPROVED:

Billy Tiller, Vice Chair

ATEST:

Executive Secretary

ATTACHMENT 2

City Council Ordinance

SG/cla 11/18/2010 # Z-7 CASE NO. Z2011010

AN ORDINANCE 2010-11-18-1006

AMENDING THE OFFICIAL ZONING MAP OF THE CITY OF SAN ANTONIO BY AMENDING CHAPTER 35, UNIFIED DEVELOPMENT CODE, SECTION 35-304, OF THE CITY CODE OF SAN ANTONIO, TEXAS BY CHANGING THE ZONING DISTRICT BOUNDARY.

WHEREAS, the Neighborhood Conservation District Overlay Districts are provided for in Chapter 35-335 of the Unified Development Code; and

WHEREAS, the Woodlawn Lake Area Neighborhood Conservation District 8 (NCD-8) was identified and initiated pursuant to the Near Northwest Community Plan, adopted in February 2004; and

WHEREAS, the Woodlawn Lake Area Neighborhood Conservation District 8 (NCD-8) satisfies the designation criteria of Chapter 35-335 (b) in that it contains a minimum of one block face (all the lots on one side of a block); at least 75% of the land was improved at least 25 years ago, and is presently improved; and it possesses distinctive features which create a cohesive identifiable setting, character or association; and

WHEREAS, the Woodlawn Lake Area Neighborhood Conservation District Plan was developed, and all property owners within the proposed district were afforded the opportunity to participate in drafting the Neighborhood Conservation District Plan, which shall be approved as part of the zoning ordinance creating the Woodlawn Lake Area Neighborhood Conservation District; and

WHEREAS, the Zoning Commission, in a public hearing on November 16, 2010, recommended approval of the Woodlawn Lake Area Neighborhood Conservation District 8 (NCD-8); and

WHEREAS, a public hearing was held regarding this amendment to the Official Zoning Map at which time parties in interest and citizens were given an opportunity to be heard; and

WHEREAS, the Zoning Commission has submitted a final report to the City Council regarding this amendment to the Official Zoning Map of the City of San Antonio; NOW THEREFORE,

BE IT ORDAINED BY THE CITY COUNCIL OF THE CITY OF SAN ANTONIO:

SECTION 1. The Neighborhood Conservation Plan for the Woodlawn Lake Area Neighborhood Conservation District 8 (NCD-8) is hereby approved and adopted. The Neighborhood Conservation Plan for the Woodlawn Lake Area Neighborhood Conservation District 8 (NCD-8) is attached hereto and incorporated herein for all purposes as **ATTACHMENT** "A".

SECTION 2. Chapter 35, Unified Development Code, Section 35-304, Official Zoning Map, of the City Code of San Antonio, Texas is amended by adding the zoning overlay district [Neighborhood Conservation District 8 (NCD-8)] to approximately 527 acres of property located within the boundaries described below:

Page 104 November, 2010

SG/cla 11/18/2010 # Z-7

CAN No

LECAL

CASE NO. Z2011010

Beginning at the intersection of the centerline of Saint Cloud Road and the centerline of West Woodlawn Street;

Thence following the centerline of West Woodlawn Street southeast to the intersection of the centerline of West Woodlawn Street and the centerline of North Zarzamora Street;

Thence following the centerline of Zarzamora Street southwest to the intersection of the centerline of Zarzamora Street and the centerline of Culebra Road;

Thence following the centerline of Culebra Road northwest to the intersection of the centerline of Culebra Road and the centerline of Bandera Road;

Thence following the centerline of Bandera Road northwest to the intersection of the centerline of Bandera Road and the centerline of Saint Cloud Road;

Thence following the centerline of Saint Cloud Road north to the intersection of the centerline of Saint Cloud Road and the centerline of West Woodlawn Street, including property more specifically described as follows:

CAN_No	LEGAL	
02064-033-0110	NCB 2064 BLK 33 L	OT 11 &12 AT 1905 CULEBRA
01974-032-0261	NCB 1974 BLK 32	LOT S 60 FT OF 25 & 26
01974-032-0250	NCB 1974 BLK 32	LOT W 47.56 FT OF N 112.94 FT OF 25
01986-005-0270	NCB 1986 BLK 51	LOT 27 & W 5 FT OF 28
01974-032-0100	NCB 1974 BLK 32	LOT 10
01974-032-0090	NCB 1974 BLK 32	LOT 9
01989-028-0190	NCB 1989 BLK 28	LOT 19
02025-016-0160	NCB 2025 BLK 16	LOT 16
01989-028-0070	NCB 1989 BLK 28	LOT 7
01983-051-0010	NCB 1983 BLK 51	LOT 1
02015-020-0180	NCB 2015 BLK 20	LOT 18
01982-013-0220	NCB 1982 BLK 13	LOT 22 E 2.32 FT OF 21 & W 11.35 FT OF 23
02007-018-0130	NCB 2007 BLK 18	LOT 13 AND W14.67 FT OF 14
02070-012-0150	NCB 2070 BLK 12	LOT 15
06920-000-0160	NCB 6920 BLK 01	LOT 16
02001-024-0180	NCB 2001 BLK 24	LOT 18
06922-000-0150	NCB 6922 BLK L	OT 15
02010-022-0060	NCB 2010 BLK 22	LOT E 30.02 FT OF 6 & W 27.98 FT OF 7
02026-008-0220	NCB 2026 BLK 81	LOT 22
02039-015-0130	NCB 2039 BLK 15	LOT S 130.45 FT OF 13
08337-015-0260	NCB 8337 BLK 15	LOT 26 & E 10 FT OF 25
02053-010-0150	NCB 2053 BLK 10	LOT 15
08332-003-0051	NCB 8332 BLK 31	LOT SE IRR 30 FT OF 3 & SW IRR 37.50 FT OF 4
08332-003-0020	NCB 8332 BLK 31	LOT E 50 FT OF I
08331-002-0210	NCB 8331 BLK 21	LOT E 51.56 FT OF S 155.6 FT OF A
02062-039-0030	NCB 2062 BLK 39	LOT 3

SG/cla 11/18/2010 # Z-7

```
02062-039-0040
                 NCB 2062 BLK 39 LOT 4
                 NCB 2042 BLK 9 LOT 20
02042-009-0200
02062-039-0020
                 NCB 2062 BLK 39 LOT 2
02056-016-0120
                 NCB 2056 BLK 16 LOT 12
                 NCB 2015 BLK 20 LOT 15
02015-020-0150
02042-009-0010
                NCB 2042 BLK 9 LOT 1&2
01977-006-0170
                NCB 1977 BLK 6 LOT 17
01988-002-0141
                 NCB 1988 BLK 2 LOT N 115.6 OF 13 & N 115.6 OF THE W 33.25 OF 14
02063-040-0010
                NCB 2063 BLK 40 LOT 1
                NCB 2042 BLK 9 LOT 6, E 10 FT OF 7
02042-009-0060
02065-032-0050
                 NCB 2065 BLK 32 LOT 5&6
02010-022-0350
                 NCB 2010 BLK 22 LOT 35
02053-010-0060
                NCB 2053 BLK 10 LOT S 93.4 FT OF 11
                 NCB 2064 BLK 33 LOT 4
02064-033-0040
02010-022-0340
                 NCB 2010 BLK 22 LOT 34
                 NCB 1980 BLK 6 LOT E 41.7 FT OF 20 & W 18.3 FT OF 21
01980-006-0200
                NCB 8341 BLK 10 LOT 21
08341-010-0210
06921-000-0240
                 NCB 6921 BLK LOT 24
02009-021-0200
                 NCB 2009 BLK 21 LOT 20 AT 2039 CINCINNATI
02025-016-0070
                 NCB 2025 BLK 16 LOT 7&8
01981-012-0250
                 NCB 1981 BLK 12 LOT 25 AND 26
                 NCB 8334 BLK 19 LOT 12, E 23.34 FT OF 11 & N 95.3 FT OF W 12.49 FT OF 13
08334-019-0120
01987-003-0200
                 NCB 1987 BLK 3 LOT 20
02056-016-0220
                 NCB 2056 BLK 16 LOT 22
02001-024-0130
                 NCB 2001 BLK 24 LOT 13
                 NCB 6922 BLK LOT 17
06922-000-0170
08336-016-0010
                 NCB 8336 BLK 16 LOT ALL BLOCK
08345-003-0110
                 NCB 8345 BLK 3 LOT 11 THRU 15 & 21 THRU 30
08345-003-0060
                 NCB 8345 BLK 3 LOT 6 THRU 10
08340-009-0060
                 NCB 8340 BLK 9 LOT 6 THRU 15
                 NCB 8342 BLK 11 LOT 30 (ASSUMPTION SEMINARY SUBD) NEW FOR 2007 PER PLAT 9569/223
08342-011-0300
                 FILED4-24-06
                 NCB 8340 BLK 9 P-100, P-101, P-102, P-103, NCB 8341 BLK 10 LOT 1-12, 22-30, PTS OF 13-15, NCB
08340-009-1001
                 8343 BLK 5 LOT PT OF 1, NCB 8344 BLK 4 LOT 1-15, 16-28, PTS OF 29-30
02059-026-0090
                 NCB 2059 BLK 26 LOT 9
02002-007-0190
                 NCB 2002 BLK 7 LOT 19
                 NCB 1975 BLK 1 LOT N 50 FT OF 11 & 12
01975-001-0121
01984-046-0060
                 NCB 1984 BLK 46 LOT 6
01974-032-0040
                 NCB 1974 BLK 32 LOT 4
01974-032-0220
                 NCB 1974 BLK 32 LOT 22
                 NCB 1974 BLK 32 LOT N 112.94 FT OF 26 & E 3.72 FT OF N 112.94 FT OF 25
01974-032-0263
02010-022-0010
                 NCB 2010 BLK 22 LOT 1 & W 12.63 FT OF 2
                 NCB 6920 BLK 0 LOT 22
06920-000-0220
                 NCB 2008 BLK 17 LOT 3 & W 21.67 FT OF 4
02008-017-0030
06920-000-0020
                 NCB 6920 BLK 0 LOT 2
01975-001-0200
                 NCB 1975 BLK 1 LOT E 37.5 FT OF 20
                 NCB 2065 BLK 32 LOT 7&8 /C/
02065-032-0070
01976-004-0040
                 NCB 1976 BLK 4 LOT 4
                NCB 8334 BLK 19 LOT E 30.67 FT OF 10 & W 20 FT OF 11
08334-019-0100
                 NCB 1989 BLK 28 LOT 6
01989-028-0060
02072-004-0070
                NCB 2072 BLK 4 LOT 7
                 NCB 2042 BLK 9 LOT 19
02042-009-0190
02007-018-0200
                 NCB 2007 BLK 18 LOT 20, E 1.36 FT OF 19 & W 13.31 FT OF 21
                 NCB 2042 BLK 9 LOT S 72.15 FT OF 25 AND 26
02042-009-0260
                 NCB 8340 BLK 9 LOT 31
08340-009-0310
                 NCB 2035 BLK 30 LOT 12
02035-030-0120
01985-044-0120
                 NCB 1985 BLK 44 LOT 12
                 NCB 2034 BLK 35 LOT 12
02034-035-0120
02061-034-0110
                 NCB 2061 BLK 34 LOT 11
```

Page 106 November, 2010

SG/cla 11/18/2010 # Z-7

```
02001-024-0260
                NCB 2001 BLK 24 LOT N 100 FT OF 25 & 26
02069-017-0010
                NCB 2069 BLK 17 LOT 1&2
08338-014-0060
                NCB 8338 BLK 14 LOT E 26.02 FT OF W 29.33 FT OF 6, & N 7.5FT OF FORMER ALLEY
02071-011-0170
                 NCB 2071 BLK 11 LOT 17
02063-040-0090
                NCB 2063 BLK 40 LOT 9&10
02036-027-0050
                NCB 2036 BLK 27 LOT 5
01976-004-0220
                NCB 1976 BLK 4 LOT B
02030-029-0110
                 NCB 2030 BLK 29 LOT 11
01980-006-0300
                NCB 1980 BLK 6 LOT 30 & E 11.67 FT OF 29
01980-006-0270
                 NCB 1980 BLK 6 LOT 27 E 1.68 FT OF 26 & W 14.99 FT OF 28
                 NCB 2011 BLK 49 LOT 13 (CATHERINE BOOTH SUBD) NEW FOR 2007 PER PLAT 9570/11 FILED
02011-049-0130
                 4-27-06
01974-032-0270
                NCB 1974 BLK 32 LOT 27
08337-015-0050
                NCB 8337 BLK 15 LOT 5&6
02014-041-0020
                 NCB 2014 BLK 41 LOT 2
02013-042-0070
                NCB 2013 BLK 42 LOT 7
02071-011-0140
                NCB 2071 BLK 11 LOT S 52.16 FT OF 14 & 15
02033-038-0110
                NCB 2033 BLK 38 LOT 11
02025-016-0010
                NCB 2025 BLK 16 LOT N 52.55 FT OF 1, 2 & 3 AT 2005 N ZARZAMORA
                NCB 2025 BLK 16 LOT W 45.56 FT OF S 107.66 FT OF 13
02025-016-0131
02043-012-0090
                NCB 2043 BLK 12 LOT 9
02031-036-0100
                NCB 2031 BLK 36 LOT 6 & E 25 FT OF 5
02002-007-0031
                NCB 2002 BLK 7 LOT W 46.5 FT OF EAST 127 FT OF 15
02002-007-0032
                NCB 2002 BLK 7 LOT W 41 FT OF 15
02054-013-0010
                NCB 2054 BLK 13 LOT 1, 2 AND 3
02039-015-0100
                NCB 2039 BLK 15 LOT 10
01977-006-0020
                NCB 1977 BLK 6 LOT 2
                NCB 6923 BLK LOT 2
06923-000-0020
                NCB 6921 BLK LOT 26 W 42.5 FT OF 27
06921-000-0260
                NCB 6921 BLK LOT 28 E 7.75 FT OF 27
06921-000-0280
01977-006-0240
                NCB 1977 BLK 6 LOT 24
08334-019-0041
                NCB 8334 BLK 19 LOT 4, N IRR OF E 29.48 FT OF 3 & W 17.33 FT OF 5
09825-000-0050
                NCB 9825 BLK LOT 5
01981-012-0100
                NCB 1981 BLK 12 LOT E 18.35 OF 10 & W 41.65 OF 11
02066-025-0020
                NCB 2066 BLK 25 LOT 2
02008-017-0050
                NCB 2008 BLK 17 LOT 5 & E 21.66 FT OF 4
02042-009-0133
                NCB 2042 BLK 9 LOT W 39 FT OF S IRR 137.23 FT OF 13
02031-036-0080
                NCB 2031 BLK 36 LOT N 55.6 FT OF 4 & N 55.6 FT OF W 25 FT OF 5
02029-028-0010
                NCB 2029 BLK 28 LOT 1&2
02030-029-0120
                NCB 2030 BLK 29 LOT 12
02013-042-0030
                NCB 2013 BLK 42 LOT 3&4
                NCB 2010 BLK 22 LOT 40
02010-022-0400
                NCB 8331 BLK 2 LOT 16
08331-002-0160
08335-020-0410
                NCB 8335 BLK 20 LOT 41
08331-002-0040
                NCB 8331 BLK 2 LOT 4
06922-000-0160
                NCB 6922 BLK LOT 16
02001-024-0190
                NCB 2001 BLK 24 LOT 19
02001-024-0090
                NCB 2001 BLK 24 LOT 9
                NCB 1977 BLK 6 LOT 28
01977-006-0280
02060-031-0110
                NCB 2060 BLK 31 LOT 11
                NCB 2057 BLK 19 LOT 12
02057-019-0120
08330-001-0030
                NCB 8330 BLK 1 LOT 3 AT 2014 TEXAS AVE
02043-012-0240
                NCB 2043 BLK 12 LOT 24
02001-024-0150
                NCB 2001 BLK 24 LOT 15
08335-020-0050
                NCB 8335 BLK 20 LOT 5&6
                NCB 2072 BLK 4 LOT 6
02072-004-0060
02042-009-0230
                NCB 2042 BLK 9 LOT E 7 FT OF 23 & W IRR 36 FT OF 24
02010-022-0390
                NCB 2010 BLK 22 LOT 39
01975-001-0020
                NCB 1975 BLK 1 LOT S 121.94 FT OF 2
```

SG/cla 11/18/2010 # Z-7

```
01975-001-0010
                NCB 1975 BLK 1 LOT S 121.94 FT OF 1
02001-024-0160
                NCB 2001 BLK 24 LOT 16
01989-028-0010 NCB 1989 BLK 28 LOT 1 & 2
02054-013-0140
02029-028-0100
                NCB 2054 BLK 13 LOT 14
                NCB 2029 BLK 28 LOT 10
02034-035-0100
                NCB 2034 BLK 35 LOT 10
02041-014-0140
                NCB 2041 BLK 14 LOT 14
01980-006-0210
                NCB 1980 BLK 6 LOT E 25.03 FT OF 21 & W 34.97 FT OF 22
02034-035-0040
                NCB 2034 BLK 35 LOT 4
                NCB 2039 BLK 15 LOT 14, N 25 FT OF 13 & W 45 FT OF 15 & W 45 OF N 25 FT OF 12
02039-015-0140
02026-008-0071
                NCB 2026 BLK 8 LOT 7 THRU 11 & W 5 FT OF 12 & P-104
02041-014-0131
                NCB 2041 BLK 14 LOT 13
                NCB 2039 BLK 15 LOT 18
02039-015-0180
                 NCB 6923 BLK LOT 26 & E 45 FT OF 25 2009-MERGED PIDS 385575 & 395574 PER OWNER
                REQUEST CR#19002. JF/GIS/6-6-08
06923-000-0260
01989-028-0260
                NCB 1989 BLK 28 LOT S IRR 44 FT OF 25 & 26
                NCB 1979 BLK 7 LOT 15 & E 24.81 FT OF 14
01979-007-0150
                NCB 8335 BLK 20 LOT 42
08335-020-0420
02014-041-0120
                NCB 2014 BLK 41 LOT 12
08337-015-0080
                NCB 8337 BLK 15 LOT 8
08337-015-0070
                NCB 8337 BLK 15 LOT 7
                NCB 2063 BLK 40 LOT 13
02063-040-0130
02039-015-0090
                NCB 2039 BLK 15 LOT 9
08334-019-0280
                NCB 8334 BLK 19 LOT 28 CELIS SUBD
                NCB 1976 BLK 4 LOT 11
01976-004-0110
02056-016-0250
                NCB 2056 BLK 16 LOT 25
                NCB 8338 BLK 14 LOT 12, E 16.45 FT OF 11 & N 7.5 FT OF FORMER ALLEY
08338-014-0110
08334-019-0050
                NCB 8334 BLK 19 LOT E 26.01 FT OF 5 & W 35.99 FT OF 6
                NCB 2058 BLK 23 LOT 11
02058-023-0110
02060-031-0020
                NCB 2060 BLK 31 LOT 2
06920-000-0100
                NCB 6920 BLK 0 LOT 10
02059-026-0120
                NCB 2059 BLK 26 LOT 12 AT 1503 KENTUCKY
02066-025-0040
                NCB 2066 BLK 25 LOT 4
06922-000-0190
                NCB 6922 BLK LOT 19
                NCB 2038 BLK 20 LOT S 114.45 FT OF W 50 FT OF A3
02038-020-0070
06923-000-0030
                NCB 6923 BLK LOT 3
02038-020-0030
               NCB 2038 BLK 20 LOT A2
08338-014-0231
                NCB 8338 BLK 14 LOT 23 EXC N 3.2 FT
02026-008-0100
                NCB 2026 BLK 8 LOT P-105 PREVIOULY PART OF ALLEY
02026-008-0120
                NCB 2026 BLK 8 LOT E 20 FT OF 12 & LOT 13
                NCB 2026 BLK 8 LOT 14 THRU 19 & P-101
02026-008-0140
                NCB 1974 BLK 32 LOT 29
01974-032-0290
01974-032-0300
                NCB 1974 BLK 32 LOT 30
                NCB 6926 BLK LOT I
06926-000-0010
06925-000-0012
                NCB 6925 BLK LOT W 18 FT OF 1
                NCB 2028 BLK 21 LOT A2
02028-021-0020
02027-000-0010
                NCB 2027 BLK LOT A1
02014-041-0080
                NCB 2014 BLK 41 LOT 8
02042-009-0090
                NCB 2042 BLK 9 LOT 9
02002-007-0013
                NCB 2002 BLK 7 LOT 1 THRU 13
02072-004-0010
                NCB 2072 BLK 4 LOT 1-2-3
                NCB 2003 BLK LOT ALL OF BLK WOODLAWN LAKE PARK
02003-000-0010
                NCB 2013 BLK 42 LOT 10
02013-042-0100
                NCB 1977 BLK 6 LOT 29
01977-006-0290
                NCB 1974 BLK 32 LOT 8
01974-032-0080
                NCB 8337 BLK 15 LOT 18 & 19
08337-015-0180
02057-019-0070
                NCB 2057 BLK 19 LOT 7
02042-009-0210
                NCB 2042 BLK 9 LOT 21
02042-009-0211
                NCB 2042 BLK 9 LOT 22
```

Page 108 November, 2010

SG/cla 11/18/2010 # Z-7

```
06920-000-0150
                NCB 6920 BLK 0 LOT 15
06921-000-0170 NCB 6921 BLK LOT 17
02054-013-0070 NCB 2054 BLK 13 LOT 7
02068-018-0060
                NCB 2068 BLK 18 LOT 6
01989-028-0210
                NCB 1989 BLK 28 LOT 21
01989-028-0200 NCB 1989 BLK 28 LOT 20
02042-009-0080 NCB 2042 BLK 9 LOT 8, W 40 FT OF 7
                NCB 1981 BLK 12 LOT E 28.34 OF 13 & W 31.66 OF 14
01981-012-0120
06923-000-0230
                NCB 6923 BLK LOT 23
02001-024-0200
                NCB 2001 BLK 24 LOT 20
02033-038-0120
                NCB 2033 BLK 38 LOT 12
01977-006-0180 NCB 1977 BLK 6 LOT 18 EXC NW TRI 22 FT
02052-008-0180
06922-000-0050
                NCB 2052 BLK 8 LOT 18
                 NCB 6922 BLK LOT 5 E 1 FT OF 4
02062-039-0060
                NCB 2062 BLK 39 LOT 6
                NCB 1986 BLK 5 LOT 5&6 & E 13 FT OF 7
01986-005-0050
02069-017-0330
                NCB 2069 BLK 17 LOT 33
02070-012-0090
                NCB 2070 BLK 12 LOT 9 & 10
02063-040-0050
                NCB 2063 BLK 40 LOT 5
                NCB 1986 BLK 5 LOT 23, 24, 25 & W 5 FT OF 22
01986-005-0230
02070-012-0200 NCB 2070 BLK 12 LOT 20
02070-012-0210
                NCB 2070 BLK 12 LOT 21 THRU 24
                NCB 2067 BLK 24 LOT 14 D AND L PROPERTIES SUBD
02067-024-0140
02054-013-0220
                NCB 2054 BLK 13 LOT 22
02067-024-0010
                NCB 2067 BLK 24 LOT 1&2
06926-000-0020
                NCB 6926 BLK LOT 2
06926-000-0030
                NCB 6926 BLK LOT 3 W 10 FT OF 4
                 NCB 2042 BLK 9 LOT 5
02042-009-0050
02043-012-0120
                NCB 2043 BLK 12 LOT 12
                NCB 1979 BLK 7 LOT 10, E 31.66 FT OF 9 & W 3.01 OF 11 OR C
01979-007-0100
01979-007-0110
                NCB 1979 BLK 7 LOT E 40.32 FT OF 11 & W 27.18 FT OF 12
01980-006-0130
                NCB 1980 BLK 6 LOT 13 & E 21.67 FT OF 12
02056-016-0180
                 NCB 2056 BLK 16 LOT 18
02007-018-0010
                NCB 2007 BLK 18 LOT 1 & W 12.63 FT OF 2
02056-016-0080
                NCB 2056 BLK 16 LOT 8 & E 13 FT OF 9
01983-051-0290
                NCB 1983 BLK 51 LOT 29
06920-000-0030
02007-018-0270
                NCB 6920 BLK 0 LOT 3
                 NCB 2007 BLK 18 LOT 27 AND E14.67 FT OF 26
01977-006-0131
                NCB 1977 BLK 6 LOT N 60.45 FT OF 13 & 14
02035-030-0010
                NCB 2035 BLK 30 LOT 1&2
01983-051-0040
01977-006-0230
                NCB 1983 BLK 51 LOT S 130.4 FT OF 4
                 NCB 1977 BLK 6 LOT 23
02029-028-0090
                NCB 2029 BLK 28 LOT 9
02043-012-0100
                NCB 2043 BLK 12 LOT 10
01981-012-0160
                NCB 1981 BLK 12 LOT 16 & W 21.67 FT OF 17
01986-005-0100
                 NCB 1986 BLK 5 LOT 10 AND 11
01980-006-0010
                 NCB 1980 BLK 6 LOT 1 & W 16.67 FT OF 2
01982-013-0040
                NCB 1982 BLK 13 LOT 4, E 14.99 FT OF 3 & W 1.68 FT OF 5
02043-012-0230
                 NCB 2043 BLK 12 LOT 23
02052-008-0260
                 NCB 2052 BLK 8 LOT 26
02015-020-0060
                 NCB 2015 BLK 20 LOT 6
02033-038-0010
                 NCB 2033 BLK 38 LOT 1
06926-000-0170
                 NCB 6926 BLK LOT N IRR 98.02' OF 17,18 & N 112.12' 34' OF 19
02015-020-0120
                 NCB 2015 BLK 20 LOT 12 AND 13
02069-017-0030
                NCB 2069 BLK 17 LOT 3, 4, 5 & 6
02067-024-0040
                 NCB 2067 BLK 24 LOT 4
02001-024-0220
                 NCB 2001 BLK 24 LOT 22
06925-000-0030
                 NCB 6925 BLK LOT 3 W 15 FT OF 4
08335-020-0440
                 NCB 8335 BLK 20 LOT 44
```

```
02031-036-0070
                NCB 2031 BLK 36 LOT 3
02002-007-0030
                NCB 2002 BLK 7 LOT E 80.5 FT OF 15
02072-004-0140 NCB 2072 BLK 4 LOT 14- THRU 26
02052-008-0200
                NCB 2052 BLK 8 LOT 20
02052-008-0140
                NCB 2052 BLK 8 LOT 14
02072-004-0040 NCB 2072 BLK 4 LOT 4
02072-004-0050 NCB 2072 BLK 4 LOT 5
02052-008-0010
               NCB 2052 BLK 8 LOT 1 TO 13
01981-012-0180
                NCB 1981 BLK 12 LOT 18 & E 21.66 FT OF 17
02007-018-0250
                NCB 2007 BLK 18 LOT E 29.34 FT OF 25 & W 28.66 FT OF 26
02042-009-0040
                NCB 2042 BLK 9 LOT 4
01989-028-0220
               NCB 1989 BLK 28 LOT 22 AT 1716 CRAIG W
02061-034-0070
                NCB 2061 BLK 34 LOT 7
06921-000-0090
                NCB 6921 BLK LOT 9
01988-002-0230
                NCB 1988 BLK 2 LOT N 59 FT OF 23 & 24
02009-021-0060
                NCB 2009 BLK 21 LOT 6 & W 21.66 FT OF 7
                NCB 1989 BLK 28 LOT 27
01989-028-0270
                                            (CRAIG HERNANDEZ SUBD) PLAT 9566/150
02068-018-0030
                NCB 2068 BLK 18 LOT 3
06921-000-0190
                NCB 6921 BLK LOT 19
02025-016-0190
                NCB 2025 BLK 16 LOT 19
06926-000-0110
                NCB 6926 BLK LOT 11 & W 25 FT OF 12
02060-031-0120
                NCB 2060 BLK 31 LOT 12
01976-004-0210
                NCB 1976 BLK 4 LOT A
01975-001-0110
                NCB 1975 BLK | LOT | E 58.5 OF S 131.35 OF 11
                NCB 1987 BLK 3 LOT 9 AND 10
01987-003-0090
08334-019-0200
                NCB 8334 BLK 19 LOT 20 W 13.66 FT OF 21
01989-028-0240
                NCB 1989 BLK 28 LOT 24
01977-006-0250
                NCB 1977 BLK 6 LOT 25
02071-011-0221
                NCB 2071 BLK 11 LOT S 6.5 FT OF 22
02071-011-0232
                NCB 2071 BLK 11 LOT S 6.5 FT OF W 34 FT OF 23
01976-004-0180
                NCB 1976 BLK 4 LOT 18
                NCB 1983 BLK 51 LOT 28
01983-051-0280
02056-016-0060
                NCB 2056 BLK 16 LOT 6
02001-024-0080
                NCB 2001 BLK 24 LOT 8
02035-030-0110
                NCB 2035 BLK 30 LOT 11
01979-007-0210
                NCB 1979 BLK 7 LOT E 24.98 FT OF 21 & W 35.02 FT OF 22
02056-016-0170
                NCB 2056 BLK 16 LOT 17
02007-018-0230
                NCB 2007 BLK 18 LOT 24, E .68 FT OF 23 & W 13.99 FT OF 25
                NCB 2042 BLK 9 LOT SW TRI 10 FT OF 11, S IRR 110 OF 12 & E IRR 11 OF S IRR 110 OF 13
02042-009-0121
02029-028-0080
                NCB 2029 BLK 28 LOT 8
                NCB 1976 BLK 4 LOT 15
01976-004-0150
02014-041-0040
                NCB 2014 BLK 41 LOT 4, 5 EXC W 17 FT OF S 133 FT & N 17.37 FT OF 6
01978-045-0060
                NCB 1978 BLK 45 LOT 6
02002-007-0210
                NCB 2002 BLK 7 LOT 21
02032-037-0010
                NCB 2032 BLK 37 LOT 1, 2 AND 3
06922-000-0210
                NCB 6922 BLK LOT 21 W 30 FT OF 22
02057-019-0100
                NCB 2057 BLK 19 LOT 10
01987-003-0120
                NCB 1987 BLK 3 LOT N IRR 162.86' OF 12
                NCB 2067 BLK 24 LOT 5
02067-024-0050
02067-024-0060
                NCB 2067 BLK 24 LOT 6
08337-015-0230
                NCB 8337 BLK 15 LOT 23 AND E 18.67 FT OF 22
08337-015-0100
                NCB 8337 BLK 15 LOT 10 & 11, 12
01975-001-0040
                08337-015-0240
                NCB 8337 BLK 15 LOT 24 & W 33 33 FT OF 25
09825-000-0120
                NCB 9825 BLK LOT 12
01982-013-0160
                NCB 1982 BLK 13 LOT 16 AND 17
02014-041-0010
                NCB 2014 BLK 41 LOT 1
06920-000-0110
                NCB 6920 BLK 0 LOT 11
06922-000-0080
                NCB 6922 BLK LOT 8
```

Page 110 November, 2010

SG/cla 11/18/2010 # Z-7

```
NCB 2070 BLK 12 LOT 19
02070-012-0190
06923-000-0130
                NCB 6923 BLK LOT 13
06923-000-0120
                NCB 6923 BLK LOT 12
01979-007-0300
                NCB 1979 BLK 7 LOT 30 & E 11.62 FT OF 29
02001-024-0070
                NCB 2001 BLK 24 LOT 7
                NCB 8334 BLK 19 LOT 19 & E 1.67 FT OF 18
08334-019-0190
02010-022-0320
                NCB 2010 BLK 22 LOT 32
01975-001-0220
                NCB 1975 BLK 1 LOT N 131 FT & S 5035FT OF W 18FT OF 22
01989-028-0050
                NCB 1989 BLK 28 LOT 5
02061-034-0040
                NCB 2061 BLK 34 LOT 4
08331-002-0120
                NCB 8331 BLK 2 LOT 12
01983-051-0241
                NCB 1983 BLK 51 LOT 24 & N 34.05 FT OF 3 & 4
02039-015-0020
                NCB 2039 BLK 15 LOT 2
02007-018-0160
                NCB 2007 BLK 18 LOT 16 & W 12.63 FT OF 17
02039-015-0050
                NCB 2039 BLK 15 LOT S 134.01 FT OF 5
02069-017-0320
                NCB 2069 BLK 17 LOT 32
                NCB 8335 BLK 20 LOT 1&2
08335-020-0010
02066-025-0060
                NCB 2066 BLK 25 LOT 6
02015-020-0170
                NCB 2015 BLK 20 LOT 17
01984-046-0220
                NCB 1984 BLK 46 LOT 22
01982-013-0190
                NCB 1982 BLK 13 LOT E 29.66 FT OF 19 & W 27.33 FT OF 20
01985-044-0070
                NCB 1985 BLK 44 LOT 7
01984-046-0020
                NCB 1984 BLK 46 LOT S 100 FT OF 1 & 2
02015-020-0210
                NCB 2015 BLK 20 LOT 21
02009-021-0320
                NCB 2009 BLK 21 LOT 32
02001-024-0110
                NCB 2001 BLK 24 LOT 11
02010-022-0330
                NCB 2010 BLK 22 LOT 33
02025-016-0230
                NCB 2025 BLK 16 LOT 23
01985-044-0011
                NCB 1985 BLK 44 LOT I & W 93.65 FT OF 2 & 3
01985-044-0060
                NCB 1985 BLK 44 LOT 6 & W 1/2 OF 5
02054-013-0080
                NCB 2054 BLK 13 LOT 8
01988-002-0050
                NCB 1988 BLK 2 LOT 5, 6 & 7
01989-028-0140
                NCB 1989 BLK 28 LOT 14
01974-032-0062
                NCB 1974 BLK 32 LOT 6
01981-012-0110
                NCB 1981 BLK 12 LOT 12 & E 1.68 OF 11 & W 14.99 OF 13
01981-012-0090
                NCB 1981 BLK 12 LOT E 35.02 OF 9 & W 24.98 OF 10
06920-000-0190
                NCB 6920 BLK 0 LOT 19
                NCB 6925 BLK LOT E 35 FT OF 4 & W 30 FT OF 5
06925-000-0040
06922-000-0130
                NCB 6922 BLK LOT 13
02025-016-0220
                NCB 2025 BLK 16 LOT 22 AND E12.22 FT OF 21
01977-006-0040
                NCB 1977 BLK 6 LOT 4
01976-004-0050
                NCB 1976 BLK 4 LOT 5
01974-032-0050
                NCB 1974 BLK 32 LOT 5 AT 1719 W CRAIG
02001-024-0230
                NCB 2001 BLK 24 LOT 23
                NCB 6923 BLK LOT 22
06923-000-0220
02032-037-0100
                NCB 2032 BLK 37 LOT 10
06923-000-0170
                NCB 6923 BLK LOT 17
                NCB 1988 BLK 2 LOT W 13.75 FT OF E 26.75 FT OF N 115.6 FT OF 14
01988-002-0142
01988-002-0140
                NCB 1988 BLK 2 LOT N 115.6 FT OF E 13 FT OF 14 & N 115.6 FT OF 15
02060-031-0100
                NCB 2060 BLK 31 LOT 10
01987-003-0130
                NCB 1987 BLK 3 LOT N IRR 163.86' OF 13
                NCB 1982 BLK 13 LOT E 16 FT OF 20 & W 41.1 FT OF 21
01982-013-0200
02015-020-0200
                NCB 2015 BLK 20 LOT 20
                NCB 1987 BLK 3 LOT 18
01987-003-0180
02026-008-0240
                NCB 2026 BLK 8 LOT 24 & P-102
08337-015-0210
                NCB 8337 BLK 15 LOT E 25.34 FT OF 21 & W 24.66 FT OF 22
02007-018-0220
                NCB 2007 BLK 18 LOT E 15.35 FT OF 22 & W42.65 FT OF 23
02007-018-0170
                NCB 2007 BLK 18 LOT E 30.7 FT OF 17 & W 27.3 FT OF 18
                NCB 1982 BLK 13 LOT E 24.98 FT OF 6 & W 35.02 FT OF 7
01982-013-0060
```

```
02007-018-0090
                NCB 2007 BLK 18 LOT 9, E 0.68 FT OF 8 & W 13.99 FT OF 10
02008-017-0060
                NCB 2008 BLK 17 LOT 6&7
01989-028-0170
                NCB 1989 BLK 28 LOT E 49.28 FT OF 17
01986-005-0120
                NCB 1986 BLK 5 LOT 12 AND 13 & E 8 FT OF 14
02025-016-0020
                NCB 2025 BLK 16 LOT S 52.55 FT OF 1, 2 & 3
02071-011-0290
                NCB 2071 BLK 11 LOT 29 (J GARCIA SUBD) NEW FOR 2007 PER PLAT 95670/64 FILED 5-12-06
01979-007-0240
06920-000-0200
                NCB 1979 BLK 7 LOT E 34.97 FT OF 24 & W 25.03 FT OF 25
                NCB 6920 BLK 0 LOT 20
02054-013-0060
                NCB 2054 BLK 13 LOT 6
02029-028-0130 NCB 2029 BLK 28 LOT N 120 FT OF 4
02038-020-0020
                NCB 2038 BLK 20 LOT E 50 FT OF W 150 FT OF N 164.4 FT OF BLK
01976-004-0100
01976-004-0160
                NCB 1976 BLK 4 LOT 10
                NCB 1976 BLK 4 LOT 16
02001-024-0040
                NCB 2001 BLK 24 LOT 4
08330-001-0060
                NCB 8330 BLK 1 LOT 6
06922-000-0250
                NCB 6922 BLK LOT 25
                NCB 2025 BLK 16 LOT 4 & E 25.64 FT OF 5
02025-016-0040
02041-014-0250
                NCB 2041 BLK 14 LOT 25
02001-024-0140
                NCB 2001 BLK 24 LOT 14
01977-006-0150
               NCB 1977 BLK 6 LOT 15
09825-000-0060
                NCB 9825 BLK LOT 6
01980-006-0160
                NCB 1980 BLK 6 LOT 16 & W 11.62 FT OF 17
02014-041-0060
                NCB 2014 BLK 41 LOT S 133 OF 6 & S 133 OF W 17 OF 5
02013-042-0010
                NCB 2013 BLK 42 LOT 1&2
01989-028-0230
                NCB 1989 BLK 28 LOT 23
02031-036-0060
                NCB 2031 BLK 36 LOT 2
02058-023-0020
                NCB 2058 BLK 23 LOT 2
06921-000-0100
                NCB 6921 BLK LOT 10
02056-016-0040
                NCB 2056 BLK 16 LOT 4
02043-012-0080
                NCB 2043 BLK 12 LOT 8
01987-003-0190
                NCB 1987 BLK 3 LOT 19
02064-033-0010
                NCB 2064 BLK 33 LOT 1
02070-012-0080
                NCB 2070 BLK 12 LOT 8
01981-012-0050
                NCB 1981 BLK 12 LOT E 41.7 FT OF 5 & W 18.3 FT OF 6
02014-041-0030
                NCB 2014 BLK 41 LOT 3
                NCB 6922 BLK LOT 1
06922-000-0010
08331-002-0013
                NCB 8331 BLK 2 LOT E 40 FT OF N 105.6 FT OF 1
08331-002-0012
                NCB 8331 BLK 2 LOT W 35.11 OF N 105.6 OF 1
08332-003-0060
                NCB 8332 BLK 3 LOT N 70 FT OF 3
02071-011-0100
02071-011-0090
                NCB 2071 BLK 11 LOT 10
                 NCB 2071 BLK 11 LOT SW TRI 18 FT OF 8 & W IRR 35.96 FT OF 9
06925-000-0130
                NCB 6925 BLK LOT S 54.5 FT OF 13, 14 & 15
06921-000-0180
                NCB 6921 BLK LOT 18
06922-000-0240
                NCB 6922 BLK LOT 24 E 10 FT OF 23
01974-032-0120
                NCB 1974 BLK 32 LOT 12
02008-017-0270
                NCB 2008 BLK 17 LOT 27 AND 28
02062-039-0072
                NCB 2062 BLK 39 LOT S 77' OF 7
                NCB 2033 BLK 38 LOT 5
02033-038-0050
01983-051-0230
                NCB 1983 BLK 51 LOT 23
                NCB 2054 BLK 13 LOT 9
02054-013-0090
02025-016-0150
                NCB 2025 BLK 16 LOT 15
                NCB 2025 BLK 16 LOT 14
02025-016-0140
02052-008-0170
                NCB 2052 BLK 8 LOT 17
01988-002-0240
                NCB 1988 BLK 2 LOT S 49 FT OF N 108 FT OF 23 & 24
02038-020-0090
                 NCB 2038 BLK 20 LOT A4
06922-000-0060
                NCB 6922 BLK LOT 6
                NCB 2013 BLK 42 LOT 6
02013-042-0060
                NCB 1988 BLK 2 LOT 17 & W 20 FT OF 18
01988-002-0170
01975-001-0130
                NCB 1975 BLK 1 LOT 13
```

Page 112 November, 2010

SG/cla 11/18/2010 # Z-7

```
08331-002-0060
                 NCB 8331 BLK 2 LOT 6
06922-000-0200
                 NCB 6922 BLK LOT 20
08340-009-0271
                NCB 8340 BLK 9 LOT 27 & 28
08340-009-0220
                 NCB 8340 BLK 9 LOT 22
08340-009-0211
                 NCB 8340 BLK 9 LOT 21
                 NCB 8340 BLK 9 LOT 23 & 24,& 25 & 26
08340-009-0230
06921-000-0060
                 NCB 6921 BLK LOT 6
02015-020-0230
                 NCB 2015 BLK 20 LOT 23 & W 312 FT OF 24
02009-021-0360
                 NCB 2009 BLK 21 LOT 36
09825-000-0080
                NCB 9825 BLK LOT 8
01977-006-0260
                NCB 1977 BLK 6 LOT 26
06921-000-0220
                NCB 6921 BLK LOT 22
02026-008-0230
                 NCB 2026 BLK 8 LOT 23
02007-018-0190
                 NCB 2007 BLK 18 LOT E 16.03 FT OF 18 & W 41.97 FT OF 19
08335-020-0290
                NCB 8335 BLK 20 LOT 29 & E 36.66 FT OF 28
01974-032-0170
                 NCB 1974 BLK 32 LOT E IRR 49.58 FT OF 17
                NCB 6923 BLK LOT 20
06923-000-0200
01975-001-0140
                 NCB 1975 BLK 1 LOT 14
02062-039-0050
                9CB 2062 BLK 39 LOT 5
02056-016-0020
                NCB 2056 BLK 16 LOT 2
02037-022-0100
                NCB 2037 BLK 22 LOT 10
02038-020-0010
                 NCB 2038 BLK 20 LOT W 100 FT OF N 164.4 FT OF BLK
02038-020-0060
                 NCB 2038 BLK 20 LOT N 50 FT OF W 100 FT OF 3 OR A3
01988-002-0250
                NCB 1988 BLK 2 LOT S 58.66 FT OF 23 & 24
02001-024-0011
                 NCB 2001 BLK 24 LOT 1, 2, & 3
02001-024-0060
                NCB 2001 BLK 24 LOT 6
02036-027-0080
                 NCB 2036 BLK 27 LOT 8
                NCB 2009 BLK 21 LOT E 37 FT OF 10 & W 13.33 FT OF 11
02009-021-0100
01977-006-0070
                NCB 1977 BLK 6 LOT 7
02002-007-0010
                NCB 2002 BLK 7 LOT N5FT OF 14 & S30 FT OF 17
01977-006-0160
                NCB 1977 BLK 6 LOT 16 AND S 60.45 FT OF 19
                 NCB 9825 BLK 000 LOT 10
09825-000-0100
01975-001-0230
                NCB 1975 BLK 1 LOT N 131 FT OF 23
                NCB 1986 BLK 5 LOT E 45 FT OF 28 & W 10 FT OF 29
01986-005-0280
                NCB 2062 BLK 39 LOT 8
02062-039-0080
02061-034-0020
                NCB 2061 BLK 34 LOT 2
02069-017-0300
                 NCB 2069 BLK 17 LOT 30
01975-001-0190
                NCB 1975 BLK 1 E 25 FT OF 19 & W 12.5 FT OF 20
01975-001-0090
                NCB 1975 BLK 1 LOT 9 AND 10
                 NCB 2059 BLK 26 LOT I
02059-026-0011
                NCB 1977 BLK 6 LOT N 120.9 FT OF 19
01977-006-0190
02008-017-0100
                 NCB 2008 BLK 17 LOT 10
                NCB 2035 BLK 30 LOT 5&6
02035-030-0050
02015-020-0220
                 NCB 2015 BLK 20 LOT 22
02041-014-0110
                NCB 2041 BLK 14 LOT 11
01986-005-0180
                 NCB 1986 BLK 5 LOT 18 & 19
01986-005-0200
                 NCB 1986 BLK 5 LOT 20, 21 & E 20 FT OF 22
02068-018-0080
                 NCB 2068 BLK 18 LOT 8
02068-018-0090
                NCB 2068 BLK 18 LOT 9
02068-018-0100
                 NCB 2068 BLK 18 LOT 10 11 & 12
06920-000-0090
                 NCB 6920 BLK 0 LOT 9
                NCB 2002 BLK 7 LOT W IRR 51 FT OF 22
02002-007-0220
02036-027-0010
                NCB 2036 BLK 27 LOT 1
02071-011-0123
                NCB 2071 BLK 11 LOT N, 50 FT OF 12 & 13
02043-012-0070
                NCB 2043 BLK 12 LOT 7
01987-003-0151
                 NCB 1987 BLK 3 LOT 15
02071-011-0260
                NCB 2071 BLK 11 LOT 26
06920-000-0010
                 NCB 6920 BLK 0 LOT 1
02071-011-0250
                NCB 2071 BLK 11 LOT 25
```

```
08335-020-0030
                NCB 8335 BLK 20 LOT 3&4
02026-008-0200
                NCB 2026 BLK 8 LOT 20
01984-046-0200 NCB 1984 BLK 46 LOT 20
01979-007-0200
                NCB 1979 BLK 7 LOT E 41.65 FT OF 20 & W 18.35 FT OF 21
01984-046-0210
                NCB 1984 BLK 46 LOT 21
02070-012-0030
                NCB 2070 BLK 12 LOT 3
02062-039-0120
               NCB 2062 BLK 39 LOT 12
01975-001-0160
                NCB 1975 BLK 1 LOT 16
02056-016-0100
                NCB 2056 BLK 16 LOT 10 & W 37 FT OF 9
02070-012-0180
                NCB 2070 BLK 12 LOT 18
01979-007-0160
                NCB 1979 BLK 7 LOT 16 & W 11.67 FT OF 17
08332-003-0030 NCB 8332 BLK 3 LOT N 70 FT OF 2
02009-021-0330
                NCB 2009 BLK 21 LOT 33
01980-006-0100
                NCB 1980 BLK 6 LOT 10 & E 18.67 FT OF 9
06921-000-0230
                NCB 6921 BLK LOT 23
01981-012-0190
                NCB 1981 BLK 12 LOT 19
02008-017-0180
               NCB 2008 BLK 17 LOT 18 & E IRR 21.66 FT OF 17
02039-015-0350
                NCB 2039 BLK 15 LOT 35
01974-032-0200
                NCB 1974 BLK 32 LOT 20
08331-002-0014
                NCB 8331 BLK 2 LOT S 50 FT OF 1
08331-002-0100
               NCB 8331 BLK 2 LOT 10
                NCB 2036 BLK 27 LOT 6
02036-027-0060
01989-028-0040
                NCB 1989 BLK 28 LOT 4
01987-003-0010
                NCB 1987 BLK 3 LOT 1&2 AND 3
06925-000-0150
                NCB 6925 BLK LOT S 50 FT OF N 100 FT OF 13 THRU 15
06925-000-0100
                NCB 6925 BLK LOT S 102 FT OF 9 AND 10
01982-013-0270
                NCB 1982 BLK 13 LOT E 34.3 FT OF 27 & W 22.7 FT OF 28
01984-046-0010
01982-013-0050
                NCB 1984 BLK 46 LOT N 64.45 FT OF 1 & 2
                NCB 1982 BLK 13 LOT E 41.65 FT OF 5 & W 18.35 FT OF 6
02008-017-0150
                NCB 2008 BLK 17 LOT 15 & E 21.66 FT OF 14
02029-028-0110 NCB 2029 BLK 28 LOT 11
02029-028-0120
               NCB 2029 BLK 28 LOT 12
06926-000-0150
                NCB 6926 BLK LOT N TRI 67FT OF 15 & N IRR 84FT OF 16
08338-014-0130
                NCB 8338 BLK 14 LOT 13, 14 & N 7.5 FT OF FORMER ALLEY
08338-014-0070
                NCB 8338 BLK 14 LOT E 14 FT OF 6 & W 36 FT OF 7 & N 7.5 FT OF FORMER ALLEY
09825-000-0130
                NCB 9825 BLK LOT 13
02043-012-0140
                NCB 2043 BLK 12 LOT 14 AND 15
02030-029-0080
                NCB 2030 BLK 29 LOT 8
01985-044-0020
                NCB 1985 BLK 44 LOT E IRR 113.35 FT OF 2 & 3
01986-005-0320
                NCB 1986 BLK 5 LOT E 25 FT OF 32 & W 30 FT OF 33
01977-006-0050
                NCB 1977 BLK 6 LOT 5
02037-022-0020
                NCB 2037 BLK 22 LOT 2
02057-019-0060
                NCB 2057 BLK 19 LOT 6
02036-027-0090
                NCB 2036 BLK 27 LOT 9
                NCB 1974 BLK 32 LOT 3
01974-032-0030
01986-005-0310
                NCB 1986 BLK 5 LOT E 30 FT OF 31 & W 25 FT OF 32
02052-008-0190
                NCB 2052 BLK 8 LOT 19
02009-021-0010
                NCB 2009 BLK 21 LOT 1&2
                NCB 6925 BLK LOT 8 # 37839
06925-000-0080
02053-010-0140
                NCB 2053 BLK 10 LOT 14
02057-019-0090
                NCB 2057 BLK 19 LOT 9
02063-040-0030
                NCB 2063 BLK 40 LOT 3
                NCB 2043 BLK 12 LOT 22
02043-012-0220
08341-010-0160
                NCB 8341 BLK 10 LOT 16 & 17, 18
06923-000-0240
                NCB 6923 BLK LOT 24 & W 5 FT OF 25
                NCB 8341 BLK 10 LOT 19 AND 20
08341-010-0190
01974-032-0230
                NCB 1974 BLK 32 LOT 23 AND 24
02002-007-0160
                NCB 2002 BLK 7 LOT 16
09825-000-0090
                NCB 9825 BLK LOT 9
```

Page 114 November, 2010

SG/cla 11/18/2010 # Z-7

```
02002-007-0200
                NCB 2002 BLK 7 LOT 20
08335-020-0400
                NCB 8335 BLK 20 LOT 40
                NCB 1987 BLK 3 LOT 17
01987-003-0170
02025-016-0180
                NCB 2025 BLK 16 LOT 18
01974-032-0070
                NCB 1974 BLK 32 LOT 7
01977-006-0270
                NCB 1977 BLK 6 LOT 27
02057-019-0040
                NCB 2057 BLK 19 LOT 4
                NCB 2070 BLK 12 LOT 14
02070-012-0140
01977-006-0120
                NCB 1977 BLK 6 LOT 12
02054-013-0110
                NCB 2054 BLK 13 LOT 11
02058-023-0120 NCB 2058 BLK 23 LOT 12
01981-012-0040
                NCB 1981 BLK 12 LOT 4 E 15.04 FT OF 3 & W 1.63 FT OF 5 AT 2746 CRAIG W
02063-040-0040
                NCB 2063 BLK 40 LOT 4
02038-020-0040
                NCB 2038 BLK 20 LOT W 50 FT OF E 100 FT OF A3
                NCB 2025 BLK 16 LOT 11
02025-016-0110
06920-000-0120
                NCB 6920 BLK LOT 12
02009-021-0030
                NCB 2009 BLK 21 LOT 3
01987-003-0041
                NCB 1987 BLK 3 LOT 4
01986-005-0350
                NCB 1986 BLK 5 LOT E 10 FT OF 35 & W 45 FT OF 36
02015-020-0100
                NCB 2015 BLK 20 LOT 10 AND 11
02057-019-0010
                NCB 2057 BLK 19 LOT I
02072-004-0100
                NCB 2072 BLK 4 LOT 10
01980-006-0280
                NCB 1980 BLK 6 LOT E 28.34 FT OF 28 & W 31.66 FT OF 29
01974-032-0110
                NCB 1974 BLK 32 LOT 11
02033-038-0090
                NCB 2033 BLK 38 LOT 9, E 20 FT OF 8
01983-051-0260
                NCB 1983 BLK 51 LOT 26
01985-044-0110
                NCB 1985 BLK 44 LOT 11
01985-044-0100
                NCB 1985 BLK 44 LOT 10
01987-003-0160
                NCB 1987 BLK 3 LOT 16
01987-003-0050
                NCB 1987 BLK 3 LOT 5 & E 46.3' OF 6
08334-019-0130
                NCB 8334 BLK 19 LOT N 95.3 FT OF E 32.5 FT OF 13, N 75 FT OF 14 & 15
02065-032-0090
                NCB 2065 BLK 32 LOTS 9&10
08331-002-0030
                NCB 8331 BLK 2 LOT 3
                NCB 6922 BLK LOT 26
06922-000-0260
02033-038-0060
                NCB 2033 BLK 38 LOT 6
02013-042-0080
                NCB 2013 BLK 42 LOT 8
02039-015-0030
                NCB 2039 BLK 15 LOT 3
01982-013-0010
                NCB 1982 BLK 13 LOT 1 & W 11.67 FT OF 2
                NCB 1984 BLK 46 LOT 18
01984-046-0180
08338-014-0190
                NCB 8338 BLK 14 LOT 19 W 31.67 FT OF 20 & S 7.5 FT OF FORMER ALLEY
                NCB 8338 BLK 14 LOT N IRR PT OF 15 THRU 18 &S 7.5'ALLEY & N7.5'ALLEY ADJ TO LOT 10,11
08338-014-0171
02066-025-0070
                NCB 2066 BLK 25 LOT 7&8
                NCB 2015 BLK 20 LOT 19
02015-020-0190
01986-005-0080
                NCB 1986 BLK 5 LOTS 8 & 9 AND W HLF OF 7
01976-004-0190
                NCB 1976 BLK 4 LOT 19
01985-044-0040
                NCB 1985 BLK 44 LOT 4 & E 25 FT OF 5
02008-017-0090
                NCB 2008 BLK 17 LOT 9
01977-006-0080
                NCB 1977 BLK 6 LOT 8
02066-025-0110
                NCB 2066 BLK 25 LOT 11 AND 12
02002-007-0272
                NCB 2002 BLK 7 LOT W IRR 45 FT OF 27
08337-015-0200
                NCB 8337 BLK 15 LOT 20 & W 18 FT OF 21
06925-000-0013
                NCB 6925 BLK LOT E IRR 73.88 FT OF I
02001-024-0170
                NCB 2001 BLK 24 LOT 17
                NCB 2037 BLK 22 LOT 4,5, &6
02037-022-0040
02054-013-0150
                NCB 2054 BLK 13 LOT 15
08335-020-0270
                NCB 8335 BLK 20 LOT 27 & W 6.67 FT OF 28
02052-008-0220
                NCB 2052 BLK 8 LOT 22 2008 SPLIT NEW REMS PER DEED 13174/1835
01981-012-0200
                NCB 1981 BLK 12 LOT 20
02008-017-0080
                NCB 2008 BLK 17 LOT 8
```

```
02061-034-0030
                 NCB 2061 BLK 34 LOT 3
06922-000-0020
                 NCB 6922 BLK LOT 2
08335-020-0100
                 NCB 8335 BLK 20 LOT 10 AND 11
08331-002-0050
                 NCB 8331 BLK 2 LOT 5
08335-020-0090
                 NCB 8335 BLK 20 LOT 9
08337-015-0020
                 NCB 8337 BLK 15 LOT S 59.75 FT OF 1 & 2
08338-014-0241
                 NCB 8338 BLK 14 LOT 24 & N 3.2 FT OF 23
                 NCB 1989 BLK 28 LOT 3
01989-028-0030
08330-001-0020
                 NCB 8330 BLK 1 LOT 2
02030-029-0140 NCB 2030 BLK 29 LOT 14 AND 15
02037-022-0030 NCB 2037 BLK 22 LOT 3
06923-000-0150
02054-013-0170
                 NCB 6923 BLK LOT 15
                 NCB 2054 BLK 13 LOT 17
01987-003-0070
                 NCB 1987 BLK 3 LOT 7 & W 3.7 FT OF 6
02007-018-0210
                 NCB 2007 BLK 18 LOT E 30.02 FT OF 21 & W 27.98 FT OF 22
02056-016-0200
                 NCB 2056 BLK 16 LOT 20
02043-012-0110
02015-020-0010
                 NCB 2043 BLK 12 LOT 11
                 NCB 2015 BLK 20 LOT 1, 2 & E 31.28 FT OF 3
06921-000-0140
                 NCB 6921 BLK LOT 14
02015-020-0090
                 NCB 2015 BLK 20 LOT 9
02008-017-0160
02054-013-0240
                 NCB 2008 BLK 17 LOT 16 & W 21.67 FT OF 17 AT 3059 W ASHBY
                 NCB 2054 BLK 13 LOT 24
01982-013-0090
                 NCB 1982 BLK 13 LOT E 34.97 FT OF 9 & W 25.03 FT OF 10
01978-045-0050
                 NCB 1978 BLK 45 LOT 5
01989-028-0180
                 NCB 1989 BLK 28 LOT 18
02041-014-0080
02013-042-0120
                 NCB 2041 BLK 14 LOT 8
                 NCB 2013 BLK 42 LOT 12
02007-018-0150
                 NCB 2007 BLK 18 LOT 15 & E 28.66 FT OF 14
06920-000-0060
                 NCB 6920 BLK 0 LOT 6
06926-000-0131
                 NCB 6926 BLK LOT 13, W IRR 29.12' OF 14 & E 25' OF 12
01984-046-0050
01988-002-0013
                 NCB: 1984 BLK: 46 LOT: 5
                 NCB 1988 BLK 2 LOT S 116.66 FT OF 1,2 & 3
06926-000-0070
                 NCB 6926 BLK LOT 7 & E 25 FT OF 6
02041-014-0030
                 NCB 2041 BLK 14 LOT 3
01983-051-0220
                NCB 1983 BLK 51 LOT 22
01975-001-0250
08337-015-0270
                 NCB 1975 BLK 1 LOT N 5 FT OF 1 & 2 & S 50.35 OF E 32OF 22,S 50.35 OF 23 & 24
                 NCB 8337 BLK 15 LOT 27
06923-000-0070
                 NCB 6923 BLK LOT 7
08335-020-0070 NCB 8335 BLK 20 LOT 7&8
06925-000-0020
02070-012-0130
                 NCB 6925 BLK LOT 2 # VC-31528
                 NCB 2070 BLK 12 LOT 13
06922-000-0220
                 NCB 6922 BLK LOT E 20 FT OF 22 & W 40 FT OF 23
02071-011-0160 NCB 2071 BLK 11 LOT W 30 FT OF N 80 FT OF 16
08331-002-0090
02041-014-0010
02056-016-0240
                NCB 8331 BLK 2 LOT 9
                 NCB 2041 BLK 14 LOT 1
                 NCB 2056 BLK 16 LOT 24
02035-030-0030
                 NCB 2035 BLK 30 LOT 3
01986-005-0340
                NCB 1986 BLK 5 LOT E 15 FT OF 34 & W 40 FT OF 35
01981-012-0221
                 NCB 1981 BLK 12 LOT 22 & 23
02008-017-0110
                 NCB 2008 BLK 17 LOT 11
01981-012-0240
                 NCB 1981 BLK 12 LOT 24
                 NCB 2002 BLK 7 LOT N 20 FT OF 17 & S 15 FT OF 18
02002-007-0170
02025-016-0090
                 NCB 2025 BLK 16 LOT 9
02009-021-0040
                 NCB 2009 BLK 21 LOT 4&5
02009-021-0390
                 NCB 2009 BLK 21 LOT 39
02015-020-0050
                 NCB 2015 BLK 20 LOT 5 & W 1.28 FT OF 4
02060-031-0070
                 NCB 2060 BLK 31 LOT 7
02002-007-0243
                 NCB 2002 BLK 7 LOT E 70FT OF 24 AT 2205 ELMENDORF N
02034-035-0060
                 NCB 2034 BLK 35 LOT 6
```

Page 116 November, 2010

SG/cla 11/18/2010 # Z-7

```
02007-018-0020
                 NCB 2007 BLK 18 LOT E 30.7 FT OF 2 & W 27.31 FT OF 3
08334-019-0270
                 NCB 8334 BLK 19 LOT 27
08337-015-0161 NCB 8337 BLK 15 LOT S 114.84 FT OF 16
02053-010-0050
01982-013-0150
                 NCB 2053 BLK 10 LOT N 62 FT OF 11-12 & 13
                 NCB 1982 BLK 13 LOT 15 & E 11.62 FT OF 14
08334-019-0090
                 NCB 8334 BLK 19 LOT E 37.33 FT OF 9 & W 12.67 FT OF 10
02002-007-0020
                 NCB 2002 BLK 7 LOT S 30 FT OF 14
02013-042-0110
02059-026-0020
                 NCB 2013 BLK 42 LOT 11
                 NCB 2059 BLK 26 LOT 2 & W 32 FT OF 3
02070-012-0040
                 NCB 2070 BLK 12 LOT 4
02010-022-0370
                 NCB 2010 BLK 22 LOT 37
02054-013-0180
                NCB 2054 BLK 13 LOT 18
01988-002-0041
                 NCB 1988 BLK 2 LOT N 50 FT OF 4
02034-035-0010
                 NCB 2034 BLK 35 LOT 1 AT 1622 TEXAS AVE
02038-020-0050
                 NCB 2038 BLK 20 LOT S 114.45 FT OF E 50 FT OF W 100 FT OF A3
02001-024-0240
                 NCB 2001 BLK 24 LOT 24
01982-013-0080
                 NCB 1982 BLK 13 LOT 8, E 8.3 FT OF 7 & W 8.36 FT OF 9
02068-018-0050
                 NCB 2068 BLK 18 LOT 5
                 NCB 2058 BLK 23 LOT 3
02058-023-0030
01980-006-0190
                 NCB 1980 BLK 6 LOT 19 E 15.04 FT OF 18 & W 1.63 FT OF 20 AT 2733 CRAIG W
                 NCB 2029 BLK 28 LOT N 120 FT OF 6 AT 1502 CINCINNATI
02029-028-0150
06921-000-0030
                 NCB 6921 BLK LOT 3
01980-006-0070
08332-003-0080
                 NCB 1980 BLK 6 LOT 7 E 12.98 FT OF 6 & W 5.99 FT OF 8
                 NCB 8332 BLK 3 LOT N 70 FT OF 4
02015-020-0160
                 NCB 2015 BLK 20 LOT 16
01983-051-0031
                 NCB 1983 BLK 51 LOT S 130.4 FT OF 3
02066-025-0100
                 NCB 2066 BLK 25 LOT 10
02058-023-0010
                 NCB 2058 BLK 23 LOT 1
02039-015-0240
                 NCB 2039 BLK 15 LOT 24, E 26 FT OF 23 & N IRR 21.2 FT OF E 25 FT OF 4
02025-016-0100
                 NCB 2025 BLK 16 LOT 10
                 NCB 2043 BLK 12 LOT 17
02043-012-0170
01977-006-0030
                 NCB 1977 BLK 6 LOT 3
02070-012-0050
                 NCB 2070 BLK 12 LOT 5
02070-012-0060
                 NCB 2070 BLK 12 LOT 6
02056-016-0210
                 NCB 2056 BLK 16 LOT 21
02035-030-0040
01975-001-0210
08337-015-0171
                 NCB 2035 BLK 30 LOT 4
                 NCB 1975 BLK 1 LOT 21
                 NCB 8337 BLK 15 LOT S 114.84 FT OF 17
08337-015-0162
                 NCB 8337 BLK 15 LOT N 42.11 FT OF 16 & 17
08334-019-0220
                 NCB 8334 BLK 19 LOT 22, E 29.66 FT OF 21 & W 20 FT OF 23
02069-017-0290
                 NCB 2069 BLK 17 LOT 29
06926-000-0230
                 NCB 6926 BLK LOT 23 (UNIVERSAL HEIGHTS SUBD)
                 NCB 6920 BLK 0 LOT 21
06920-000-0210
02035-030-0100
                 NCB 2035 BLK 30 LOT 10
02058-023-0050
                 NCB 2058 BLK 23 LOT E 5 FT OF 4 & W 35 FT OF 5
02032-037-0080
                 NCB 2032 BLK 37 LOT 8
02063-040-0060
                 NCB 2063 BLK 40 LOT 6
                 NCB 2025 BLK 16 LOT 20 AND W39.6 FT OF 21
02025-016-0200
02008-017-0191
                 NCB 2008 BLK 17 LOT 19 & 20
02064-033-0030
                 NCB 2064 BLK 33 LOT 3
02031-036-0040
                 NCB 2031 BLK 36 LOT N 125.6 FT OF I
                 NCB 2010 BLK 22 LOT E 30.7 FT OF 2 & W27.3 FT OF 3
02010-022-0020
02032-037-0070
                 NCB 2032 BLK 37 LOT 7
                 NCB 9825 BLK LOT 2
09825-000-0020
01980-006-0240
                 NCB 1980 BLK 6 LOT E 35.02 FT OF 24 & W 24.98 FT OF 25
06922-000-0070
                 NCB 6922 BLK LOT 7
                 NCB 8335 BLK 20 LOT 14
08335-020-0140
08335-020-0120
                 NCB 8335 BLK 20 LOT 12 AND 13
02062-039-0110
                 NCB 2062 BLK 39 LOT 11
```

```
06920-000-0070
                NCB 6920 BLK 0 LOT 7
                NCB 6920 BLK 0 LOT 4
06920-000-0040
02069-017-0130
               NCB 2069 BLK 17 LOT 13
02033-038-0070
                NCB 2033 BLK 38 LOT 7 & W 30 FT OF 8
02043-012-0210
                NCB 2043 BLK 12 LOT 21
02002-007-0260
                NCB 2002 BLK 7 LOT 26
01978-045-0040
                NCB 1978 BLK 45 LOT 4
08330-001-0040
                NCB 8330 BLK 1 LOT 4
02042-009-0180
                NCB 2042 BLK 9 LOT 18
02066-025-0050
                NCB 2066 BLK 25 LOT 5
02008-017-0240
                NCB 2008 BLK 17 LOT 24 AND 25
01982-013-0250
                NCB 1982 BLK 13 LOT 26 E 4.64 FT OF 25 & W 9.03 FT OF 27
01983-051-0250
                NCB 1983 BLK 51 LOT 25
01986-005-0370
                NCB 1986 BLK 5 LOT 37 & E 5 FT OF 36
02065-032-0110
                NCB 2065 BLK 32 LOT 11 AND 12
                NCB 8338 BLK 14 LOT E 29.89 FT OF 10 & W 26.88 FT OF 11.
08338-014-0101
02008-017-0230
                NCB 2008 BLK 17 LOT 23 & E 21.665 FT OF 22
02025-016-0170
                NCB 2025 BLK 16 LOT 17
06921-000-0130
                NCB 6921 BLK LOT 13
01984-046-0190
                NCB 1984 BLK 46 LOT 19
02036-027-0120
                NCB 2036 BLK 27 LOT 12
06925-000-0110
                NCB 6925 BLK LOT 11 & 12
02067-024-0030
                 NCB 2067 BLK 24 LOT 3
06925-000-0090
                NCB 6925 BLK LOT N 52.5 FT OF 9 & 10
02039-015-0190
                NCB 2039 BLK 15 LOT 19 & W 35 FT OF 20
06923-000-0160
                NCB 6923 BLK LOT 16
06920-000-0170
                NCB 6920 BLK 0 LOT 17
                NCB 2001 BLK 24 LOT 21
02001-024-0210
02002-007-0230
                NCB 2002 BLK 7 LOT 23 AND E50 FT OF 22
                NCB 2058 BLK 23 LOT 8, W 25 FT OF 9
02058-023-0080
02054-013-0200
               NCB 2054 BLK 13 LOT 20
02009-021-0380
02026-008-0260
                NCB 2009 BLK 21 LOT 38
                NCB 2026 BLK 8 LOT 26 & P-103
02034-035-0020
                NCB 2034 BLK 35 LOT 2
02033-038-0100 NCB 2033 BLK 38 LOT 10
08332-003-0011 NCB 8332 BLK 3 LOT W 52.0 FT OF E 102.0 FT OF 1
02034-035-0110
02071-011-0241
                NCB 2034 BLK 35 LOT 11
                NCB 2071 BLK 11 LOT 24 & E 16 FT OF 23
06923-000-0080
                NCB 6923 BLK LOT 8
06921-000-0160
                NCB 6921 BLK LOT 16
02002-007-0180
                NCB 2002 BLK 7 LOT N 35 FT OF 18
02013-042-0090
                 NCB 2013 BLK 42 LOT 9
02009-021-0090
                NCB 2009 BLK 21 LOT 9 & W 6.33 FT OF 10
02059-026-0070
                NCB 2059 BLK 26 LOT 7
01989-028-0080
                NCB 1989 BLK 28 LOT 8 THRU 13
02033-038-0040
                NCB 2033 BLK 38 LOT 4
02063-040-0140
                NCB 2063 BLK 40 LOT 14
02059-026-0110
                NCB 2059 BLK 26 LOT 11
02059-026-0040
                NCB 2059 BLK 26 LOT 4, E18 FT OF 3
06922-000-0040
                NCB 6922 BLK LOT W 49 OF 4
06921-000-0210
                 NCB 6921 BLK
                                LOT 21
02063-040-0020
                NCB 2063 BLK 40 LOT 2
08340-009-0290
                 NCB 8340 BLK 9 LOT 29 AND 30
02015-020-0250
                 NCB 2015 BLK 20 LOT E 20 FT OF 24 & W 4828 FT OF 25
02043-012-0010
                 NCB 2043 BLK 12 LOT 1
                 NCB 2070 BLK 12 LOT 2
02070-012-0020
                 NCB 2001 BLK 24 LOT 27 (TRIPPLE J'Z TIRE SHOP SUBD) 2010- NEW PER PLAT 9601/208-211
02001-024-0270
                 FILED 3-20-2009
02015-020-0080
                 NCB 2015 BLK 20 LOT 8
```

Page 118 November, 2010

SG/cla 11/18/2010 # Z-7

```
NCB 1980 BLK 6 LOT 4, E 7.99 FT OF 3 & W 10.88 FT OF 5
01980-006-0030
02030-029-0070
                 NCB 2030 BLK 29 LOT 7
08330-001-0071
                 NCB 8330 BLK 1 LOT 7 & NE IRR 83.08 FT OF 8
08331-002-0110
                 NCB 8331 BLK 2 LOT 11
                NCB 1979 BLK 7 LOT 31
01979-007-0310
                 NCB 1979 BLK 7 LOT 32
01979-007-0320
01979-007-0170
                NCB 1979 BLK 7 LOT E 31.66 FT OF 17 & W 28.34 FT OF 18
01981-012-0010
02008-017-0290
                NCB 1981 BLK 12 LOT 1 & W 11.62 FT OF 2
                 NCB 2008 BLK 17 LOT N 78.475 FT OF 29 & 30
01988-002-0040
                NCB 1988 BLK 2 LOT S 116.60 FT OF 4
09825-000-0140
                 NCB 9825 BLK LOT 14
02057-019-0110
                 NCB 2057 BLK 19 LOT 11
02057-019-0080
                 NCB 2057 BLK 19 LOT 8
08331-002-0081
                NCB 8331 BLK 2 LOT 8
02054-013-0131
                NCB 2054 BLK 13 LOT 13
06921-000-0010
               NCB 6921 BLK LOT I
02064-033-0020
                NCB 2064 BLK 33 LOT 2
01987-003-0110
06923-000-0110
                NCB 1987 BLK 3 LOT N IRR 161.26 FT OF 11
                NCB 6923 BLK LOT 11
09825-000-0040
                NCB 9825 BLK LOT 4
02039-015-0110 NCB 2039 BLK 15 LOT S 130.45 FT OF 11
06920-000-0230
                NCB 6920 BLK 0 LOT 23
02052-008-0160
                 NCB 2052 BLK 8 LOT E 50 FT OF 16
08333-018-0010
                NCB 8333 BLK 18 LOT A
08331-002-0190
                NCB 8331 BLK 2 LOT N 155.6 FT OF A
02039-015-0010
               NCB 2039 BLK 15 LOT 1
02036-027-0110
                NCB 2036 BLK 27 LOT 11
09825-000-0010
                 NCB 9825 BLK LOT 1 AT 822 WILSON
02056-016-0130
                NCB 2056 BLK 16 LOT 13
02060-031-0040
                 NCB 2060 BLK 31 LOT 4
06923-000-0010
                NCB 6923 BLK LOT 1
02038-020-0080
                 NCB 2038 BLK 20 LOT E 50 FT OF A3
06923-000-0210
                NCB 6923 BLK LOT 21
                 NCB 1976 BLK 4 LOT 14
01976-004-0140
02042-009-0220
                NCB 2042 BLK 9 LOT W 43 FT OF 23
01976-004-0170
                NCB 1976 BLK 4 LOT 17
02014-041-0090
                 NCB 2014 BLK 41 LOT 9
02056-016-0010
                NCB 2056 BLK 16 LOT 1
01974-032-0210
                 NCB 1974 BLK 32 LOT 21
01981-012-0210
                 NCB 1981 BLK 12 LOT 21
01980-006-0110
02070-012-0120
                 NCB 1980 BLK 6 LOT 11 & W 21.66 FT OF 12
                 NCB 2070 BLK 12 LOT 12
02070-012-0110
                 NCB 2070 BLK 12 LOT 11
02069-017-0280
                 NCB 2069 BLK 17 LOT 28
                 NCB 1975 BLK 1 LOT 7&8
01975-001-0070
02015-020-0070
                 NCB 2015 BLK 20 LOT 7
02054-013-0100
                 NCB 2054 BLK 13 LOT 10
02008-017-0260
                 NCB 2008 BLK 17 LOT 26
                 NCB 2025 BLK 16 LOT N 52.55 FT OF S 105.1 FT OF 1, 2 & 3
02025-016-0030
02042-009-0250
                 NCB 2042 BLK 9 LOT N 75 FT OF E 14 FT OF 24 & N 82.95 FT OF 25 & 26
02036-027-0020
                 NCB 2036 BLK 27 LOT W 49.5 FT OF 2
                 NCB 1981 BLK 12 LOT 27
01981-012-0270
02036-027-0100
                 NCB 2036 BLK 27 LOT 10
                 NCB 2069 BLK 17 LOT 35
02069-017-0350
                 NCB 6921 BLK
                                LOT 15
06921-000-0150
                 NCB 6921 BLK LOT 11
06921-000-0110
                 NCB 2009 BLK 21 LOT 18 & E 10 FT OF N 35 FT OF 17
02009-021-0171
02041-014-0020
                 NCB 2041 BLK 14 LOT 2
                 NCB 2037 BLK 22 LOT 9
02037-022-0090
```

```
02061-034-0120
                 NCB 2061 BLK 34 LOT 12
01980-006-0080
                 NCB 1980 BLK 6 LOT E 37.34 FT OF 8 & W 24.66 FT OF 9
                 NCB 2053 BLK 10 LOT S 45 FT OF 12 & 13
02053-010-0130
02070-012-0160
                 NCB 2070 BLK 12 LOT 16
02010-022-0030
                 NCB 2010 BLK 22 LOT E 16.03 FT OF 3 & W 41.97 FT OF 4
02069-017-0101
                 NCB 2069 BLK 17 LOT 10 THRU 12 & W 21 FT OF 9
02025-016-0120
                 NCB 2025 BLK 16 LOT N 50 FT OF 12 & 13
                 NCB 2031 BLK 36 LOT S 30 FT OF 1
02031-036-0050
                 NCB 8338 BLK 14 LOT 25 (PROSPECT HILL LODGE # 1247 AF & AM SUBD) PER PLAT 9563/36
08338-014-0250
                 FILED 12-22-04
02070-012-0070
                 NCB 2070 BLK 12 LOT 7
                NCB 6923 BLK LOT 18
06923-000-0180
01979-007-0070
                 NCB 1979 BLK 7 LOT E 26.66 FT OF 6 & W 33.33 FT OF 7
01977-006-0310
                 NCB 1977 BLK 6 LOT 31
02009-021-0150
                NCB 2009 BLK 21 LOT 15 & E 10 FT OF 14
                NCB 2061 BLK 34 LOT 10
02061-034-0100
                NCB 2037 BLK 22 LOT 11
02037-022-0110
01979-007-0230
                 NCB 1979 BLK 7 LOT 23, E 8.31 FT OF 22 & W 8.36 FT OF 24
02009-021-0160
                 NCB 2009 BLK 21 LOT 16 & 17 EXC E 10 FT OF N 35 FT
02034-035-0030
                NCB 2034 BLK 35 LOT 3
                NCB 2056 BLK 16 LOT 14 AND 15
02056-016-0140
02039-015-0250
                NCB 2039 BLK 15 LOT 25 & 26
02039-015-0080
                NCB 2039 BLK 15 LOT 8
01976-004-0060
                 NCB 1976 BLK 4 LOT 6
                 NCB 1977 BLK 6 LOT 11
01977-006-0110
02025-016-0133
                NCB 2025 BLK 16 LOT S 107.66 FT OF 12 & E 5.72 FT OF S 107.66 FT OF 13
08338-014-0031
                NCB 8338 BLK 14 LOT S IRR 61 FT OF 2,& S IRR 86' OF 3 & W 39.97FT OF S 86 FT OF 4
                NCB 2065 BLK 32 LOT 1, W 25 FT OF 2
02065-032-0010
02071-011-0180
                 NCB 2071 BLK 11 LOT E 20FT & W 30FT OF S 76.5FT OF 16
02010-022-0380
                 NCB 2010 BLK 22 LOT 38
                NCB 1988 BLK 2 LOT 8&9
01988-002-0080
               NCB 2032 BLK 37 LOT 9
02032-037-0090
02054-013-0230
                NCB 2054 BLK 13 LOT 23
                NCB 2071 BLK 11 LOT 27
02071-011-0270
                 NCB 2052 BLK 8 LOT 25 EXC SW TRI 17.66 FT
02052-008-0250
06922-000-0280
                 NCB 6922 BLK LOT 28
                NCB 1975 BLK | LOT N 131 FT OF 24
01975-001-0240
01977-006-0130
                NCB 1977 BLK 6 LOT S 60.45 FT OF 13 & 14
01979-007-0190
                NCB 1979 BLK 7 LOT 19, E 14.99 FT OF 18 & W 1.68 FT OF 20
02036-027-0040
                NCB 2036 BLK 27 LOT 4
02002-007-0271
                NCB 2002 BLK 7 LOT E IRR 58 FT OF 27
                NCB 1975 BLK 1 LOT 3&4
01975-001-0030
               NCB 6925 BLK LOT N 50 FT OF 13 THRU 15
06925-000-0140
                NCB 8331 BLK 2 LOT 7
08331-002-0070
02008-017-0011
                NCB 2008 BLK 17 LOT N 126.95 FT OF I
02008-017-0013
                NCB 2008 BLK 17 LOT N 126.95 FT OF 2
                NCB 2008 BLK 17 LOT S 30 FT OF 1 & 2
02008-017-0020
                NCB 1975 BLK 1 LOT 17
01975-001-0170
                NCB 1987 BLK 3 LOT 14
01987-003-0140
02069-017-0370
                NCB 2069 BLK 17 LOT 37
01981-012-0290
                NCB 1981 BLK 12 LOT 29 AND 30
                NCB 6926 BLK LOT 10 E 25 FT OF 9
06926-000-0100
06921-000-0200
                NCB 6921 BLK LOT 20
08330-001-0011
                NCB 8330 BLK 1 LOT E 132.45 FT OF 1
01982-013-0180
                 NCB 1982 BLK 13 LOT 18 & W 13.67 FT OF 19
01985-044-0090
                NCB 1985 BLK 44 LOT 9
                NCB 2072 BLK 4 LOT 9
02072-004-0090
02072-004-0270
                NCB 2072 BLK 4 LOT 27
02054-013-0040
                NCB 2054 BLK 13 LOT 4
```

Page 120 November, 2010

SG/cla 11/18/2010 # Z-7

```
02039-015-0041
                NCB 2039 BLK 15 LOT S 134.01 OF 4
02066-025-0090
                NCB 2066 BLK 25 LOT 9
02056-016-0230
                NCB 2056 BLK 16 LOT 23
                NCB 1983 BLK 51 LOT 2
01983-051-0020
02009-021-0370
                NCB 2009 BLK 21 LOT 37
                NCB 2035 BLK 30 LOT 9
02035-030-0090
06920-000-0050
                NCB 6920 BLK 0 LOT 5
02010-022-0440
02010-022-0410
                NCB 2010 BLK 22 LOT N 40 FT OF 42 & 43
                 NCB 2010 BLK 22 LOT 41
02043-012-0160
                NCB 2043 BLK 12 LOT 16
02041-014-0040
                NCB 2041 BLK 14 LOT 4
02009-021-0340
                NCB 2009 BLK 21 LOT 34
01979-007-0030
                NCB 1979 BLK 7 LOT 3&4 & E 6.67 FT OF 2
02069-017-0270
                 NCB 2069 BLK 17 LOT 27
09825-000-0110
                NCB 9825 BLK LOT 11
                NCB 1987 BLK 3 LOT S IRR 5.4 FT OF 11, S IRR 2.8' OF 12 & 13
01987-003-0100
02029-028-0140
                NCB 2029 BLK 28 LOT N 120.6 FT OF 5
02026-008-0210
                NCB 2026 BLK 8 LOT 21
02054-013-0050
                 NCB 2054 BLK 13 LOT 5
02039-015-0220
                 NCB 2039 BLK 15 LOT 22, E 5 OF 21, W 24 OF 23, N 21.44 OF W 25 OF 4 & N 21.44 OF 5
02064-033-0100
                NCB 2064 BLK 33 LOT 10, 13, 14 & 15
02057-019-0050
                NCB 2057 BLK 19 LOT 5
02034-035-0080
                 NCB 2034 BLK 35 LOT 8
02068-018-0010
                 NCB 2068 BLK 18 LOT I
08332-003-0070
                NCB 8332 BLK 3 LOT E 25 OF S 42 FT OF N 112 FT OF 3 & S 42 FT OF N 112 FT OF 4
02001-024-0120
                NCB 2001 BLK 24 LOT 12
02071-011-0121
                NCB 2071 BLK 11 LOT S 106.55 FT OF 12
02036-027-0030
                NCB 2036 BLK 27 LOT 3, & E 0.5 FT OF 2
01977-006-0090
                NCB 1977 BLK 6 LOT 9
02026-008-0280
                NCB 2026 BLK 8 LOT 28
02026-008-0270
                NCB 2026 BLK 8 LOT 27
02026-000-0050
                NCB 6925 BLK LOT E 20 FT OF 5 & W 40 FT OF 6
02041-014-0091
                 NCB 2041 BLK 14 LOT 9
02029-028-0160
                NCB 2029 BLK 28 LOT S 35 FT OF 4, 5 & 6
01977-006-0060
                NCB 1977 BLK 6 LOT 6
                NCB 2031 BLK 36 LOT S 100 FT OF 4 & S 100 FT OF W 25 FT OF 5
02031-036-0090
01975-001-0150
                 NCB 1975 BLK 1 LOT 15
02070-012-0170
                NCB 2070 BLK 12 LOT 17
02001-024-0050
                NCB 2001 BLK 24 LOT 5
02060-031-0090
                NCB 2060 BLK 31 LOT 9
02034-035-0050
                NCB 2034 BLK 35 LOT 5
02058-023-0070
                 NCB 2058 BLK 23 LOT 7
02068-018-0040
                NCB 2068 BLK 18 LOT 4
01974-032-0180
                 NCB 1974 BLK 32 LOT 18
                NCB 2065 BLK 32 LOT E 25 FT OF 2 & W 25 FT OF 3
02065-032-0020
02056-016-0110
                NCB 2056 BLK 16 LOT 11
02010-022-0421
                 NCB 2010 BLK 22 LOT S 102.87 FT OF 42 & 43
02067-024-0131
                NCB 2067 BLK 24 LOT E IRR 170 FT OF 13
02062-039-0071
                NCB 2062 BLK 39 LOT N 77. FT OF 7
02062-039-0090
                NCB 2062 BLK 39 LOT 9
01982-013-0280
                NCB 1982 BLK 13 LOT E 20.63 FT OF 28 & W 36.37 FT OF 29
02041-014-0051
                 NCB 2041 BLK 14 LOT 5
06925-000-0070
                NCB 6925 BLK LOT 7 E 10 FT OF 6
02066-025-0010
                NCB 2066 BLK 25 LOT 1
02057-019-0030
                 NCB 2057 BLK 19 LOT 3
02060-031-0030
                 NCB 2060 BLK 31 LOT 3
02009-021-0310
                 NCB 2009 BLK 21 LOT 31
02009-021-0350
                 NCB 2009 BLK 21 LOT 35
02064-033-0060
                NCB 2064 BLK 33 LOT 6
```

```
02060-031-0010
                 NCB 2060 BLK 31 LOT 1
02052-008-0150
                 NCB 2052 BLK 8 LOT 15, W 1.28 FT OF 16
08334-019-0080
                 NCB 8334 BLK 19 LOT 8 & W 6 FT OF 9
02069-017-0310
                 NCB 2069 BLK 17 LOT 31
02008-017-0300
                 NCB 2008 BLK 17 LOT S 78.475FT OF 29 & 30
06920-000-0180
                 NCB 6920 BLK 0 LOT 18
02069-017-0070
                NCB 2069 BLK 17 LOT 7, 8, & E 29 FT OF 9
01979-007-0280
                NCB 1979 BLK 7 LOT E 28.29 FT OF 28 & W 31.71 FT OF 29
02071-011-0010
                 NCB 2071 BLK 11 LOT N, 70 FT OF 1&2
01977-006-0100
                NCB 1977 BLK 6 LOT 10
                 NCB 1988 BLK 2 LOT N 50 FT OF 1-2-3
01988-002-0020
01982-013-0240
                 NCB 1982 BLK 13 LOT E 18.31 FT OF 24 & W 38.69 FT OF 25
02007-018-0100
                 NCB 2007 BLK 18 LOT E 29.34 FT OF 10 & W 28.66 FT OF 11
02026-008-0250
                 NCB 2026 BLK 8 LOT 25 & P-100
02037-022-0070
                 NCB 2037 BLK 22 LOT 7
08334-019-0060
                 NCB 8334 BLK 19 LOT 7& E 7.34 FT OF 6
02066-025-0030
                 NCB 2066 BLK 25 LOT 3
01977-006-0320
                 NCB 1977 BLK 6 LOT 32
02032-037-0110
                 NCB 2032 BLK 37 LOT 11
                 NCB 1977 BLK 6 LOT 22
01977-006-0220
01981-012-0060
                 NCB 1981 BLK 12 LOT E 25.03 OF 6 & W 34.97 OF 7
01986-005-0380
                 NCB 1986 BLK 5 LOT 38
06922-000-0270
                 NCB 6922 BLK
                                LOT 27
06923-000-0140
                 NCB 6923 BLK LOT 14
02015-020-0140
                 NCB 2015 BLK 20 LOT 14
02058-023-0091
                 NCB 2058 BLK 23 LOT E 25 FT OF 9 & ALL OF LOT 10
08335-020-0430
                 NCB 8335 BLK 20 LOT 43
01979-007-0120
                 NCB 1979 BLK 7 LOT 13, E 16.15 FT OF 12 & W 18.52 FT OF 14
02009-021-0080
                 NCB 2009 BLK 21 LOT 8 & E 21.67 FT OF 7
01982-013-0230
                 NCB 1982 BLK 13 LOT E 31.98 FT OF 23 & W 25.02 FT OF 24
02025-016-0060
                 NCB 2025 BLK 16 LOT 6 & W 25.64 FT OF 5
                 NCB 2041 BLK 14 LOT 15 2010-SPLIT PER CR# 21053 RECEIVED 3/26/09 NEW PIDS 1135249 &
02041-014-0150
                 1135250
02041-014-0161
                 NCB 2041 BLK 14 LOT 16 2010-SPLIT PER CR# 21053 RECEIVED 3/26/09 FROM PID 124599
02041-014-0170
                 NCB 2041 BLK 14 LOT 17 2010-SPLIT PER CR# 21053 RECEIVED 3/26/09 FROM PID 124599
02043-012-0020
                NCB 2043 BLK 12 LOT 2
02039-015-0070
                NCB 2039 BLK 15 LOT 7
02009-021-0130
                 NCB 2009 BLK 21 LOT E 16.33 FT OF 13 & W 33.33 FT OF 14
02043-012-0270
                 NCB 2043 BLK 12 LOT 27
08334-019-0021
                 NCB 8334 BLK 19 LOT N IRR 121.1 FT OF E 26.66 OF 2 & W 13.84 FT OF 3
                 NCB 1988 BLK 2 LOT 21
01988-002-0211
01988-002-0270
                NCB 1988 BLK 2 LOT 26
01988-002-0260
                 NCB 1988 BLK 2 LOT 25
06923-000-0190
                 NCB 6923 BLK LOT 19
                 NCB 6920 BLK 0 LOT 26
06920-000-0260
06920-000-0250
                 NCB 6920 BLK 0 LOT 25
02064-033-0050
                 NCB 2064 BLK 33 LOT 5
01979-007-0270
                 NCB 1979 BLK 7 LOT 27 E 1.63 FT OF 26 & W 15.04 FT OF 28
                 NCB 2036 BLK 27 LOT 7
02036-027-0070
02010-022-0110
                 NCB 2010 BLK 22 LOT 11 AND E29.34 FT OF 10
                 NCB 2004 BLK 43 LOT 1 THRU 12
02004-043-0010
02010-022-0150
                 NCB 2010 BLK 22 LOT 15
                 NCB 2005 BLK 47 LOT 1 THRU 12
02005-047-0010
02012-048-0130
                 NCB 2012 BLK 48 LOT 13
                 NCB 2006 BLK 50 LOT 13 (CATHERINE BOOTH SUBD) NEW FOR 2007 PER PLAT 9570/11 FILED
02006-050-0130
                 4-27-06
                 NCB 2011 BLK 49 LOT 14 (CATHERINE BOOTH SUBD) NEW FOR 2007 PER PLAT 9570/11 FILED
02011-049-0140
                 4-27-06
                 NCB 2006 BLK 50 LOT 14 (CATHERINE BOOTH SUBD) NEW FOR 2007 PER PLAT 9570/11 FILED
02006-050-0140
```

Page 122 November, 2010

SG/cla 11/18/2010 # Z-7

```
02031-036-0010
                 NCB 2031 BLK 36 LOT N 175.6 FT OF E 150 FT OF BLK
02071-011-0210
                 NCB 2071 BLK 11 LOT E 16 FT OF N 150 FT OF 21 & W 17 FT OF N 150 FT OF 22
02071-011-0220
                 NCB 2071 BLK 11 LOT E, 33 FT OF N150 FT OF 22
06924-000-0270
                 NCB 6924 BLK LOT 27 (FENWICK ELEMENT SCHOOL SUB)
                NCB 2071 BLK 11 LOT W 34 FT OF N 150 FT OF 23
02071-011-0230
                 NCB 2053 BLK 10 LOT 28 "NELSON ELEMENTARY SCHOOL"
02053-010-0280
                 NCB 2053 BLK 10 LOT 16
02053-010-0160
02060-031-0050
                 NCB 2060 BLK 31 LOT 5
                 NCB 6922 BLK LOT 11
06922-000-0110
02041-014-0060
                NCB 2041 BLK 14 LOT 6
02041-014-0181
                 NCB 2041 BLK 14 LOT S IRR 102.33' OF 18 & 19 & S 67.45' OF 20
02043-012-0190
                 NCB 2043 BLK 12 LOT 19
02068-018-0070
                 NCB 2068 BLK 18 LOT 7
08331-002-0150
                NCB 8331 BLK 2 LOT 15
                 NCB 6923 BLK LOT 5
06923-000-0050
02043-012-0280
                NCB 2043 BLK 12 LOT 28
02069-017-0340
                NCB 2069 BLK 17 LOT 34
02009-021-0190
                NCB 2009 BLK 21 LOT 19
06922-000-0120
                NCB 6922 BLK LOT 12
01989-028-0150
                NCB 1989 BLK 28 LOT 15
08335-020-0380
                NCB 8335 BLK 20 LOT 38
08331-002-0200
                NCB 8331 BLK 2 LOT W 80 FT OF S 155.6 FT OF A
02069-017-0380
                 NCB 2069 BLK 17 LOT 38
02059-026-0080
                NCB 2059 BLK 26 LOT 8
02007-018-0120
                 NCB 2007 BLK 18 LOT 12 & E 14.67 FT OF 11
01981-012-0080
                NCB 1981 BLK 12 LOT 8 E 8.36 FT OF 7 & W 8.31 FT OF 9
02009-021-0120
                NCB 2009 BLK 21 LOT E 23.32 FT OF 12 & W 26.68 FT OF 13
02060-031-0060
                NCB 2060 BLK 31 LOT 6
02013-042-0050
                NCB 2013 BLK 42 LOT 5
08340-009-0321
                NCB 8340 BLK 9 LOT 32
                NCB 8340 BLK 9 LOT 33 & 34
08340-009-0330
08340-009-0350
                 NCB 8340 BLK 9 LOT 35
                 NCB 2069 BLK 17 LOT 36
02069-017-0360
02010-022-0090
                 NCB 2010 BLK 22 LOT 9&E 0.68 FT OF 8 & W 13.99 FT OF 10
                NCB 2037 BLK 22 LOT 1
02037-022-0010
09825-000-0070
                NCB 9825 BLK LOT 7
02042-009-0030
                NCB 2042 BLK 9 LOT 3
01975-001-0123
                NCB 1975 BLK 1 LOT S 131.35FT OF W 1.5FT OF 11 & S 131.35FT OF 12
01988-002-0220
                 NCB 1988 BLK 2 LOT 22
08331-002-0170
                NCB 8331 BLK 2 LOT 17
02039-015-0060
                 NCB 2039 BLK 15 LOT 6
                NCB 2056 BLK 16 LOT 16
02056-016-0160
02034-035-0070
                NCB 2034 BLK 35 LOT 7
06922-000-0180
                NCB 6922 BLK LOT 18
                NCB 2061 BLK 34 LOT 1
02061-034-0010
08335-020-0370
                NCB 8335 BLK 20 LOT 37
                NCB 8335 BLK 20 LOT 45
08335-020-0450
08334-019-0250
                NCB 8334 BLK 19 LOT 25,26, E 6.04' OF 24
01976-004-0121
                NCB 1976 BLK 4 LOT 12 & 13
                NCB 2056 BLK 16 LOT 26
02056-016-0260
                 NCB 2043 BLK 12 LOT 18
02043-012-0180
                 NCB 2014 BLK 41 LOT 10 & 11
02014-041-0101
06920-000-0080
                 NCB 6920 BLK 0 LOT 8
01984-046-0040
                 NCB 1984 BLK 46 LOT 4
01984-046-0031
                 NCB 1984 BLK 46 LOT 3
06926-000-0080
                NCB 6926 BLK LOT 8 & W 25 FT OF 9
                NCB 6925 BLK LOT E IRR 37.65 FT OF W TRI 55.65 FT OF 1
06925-000-0014
08330-001-0012
                 NCB 8330 BLK 1 LOT W 25.81 FT OF 1
08332-003-0052
                NCB 8332 BLK 3 LOT SE IRR 23.49 FT OF 4
```

```
08330-001-0080
                 NCB 8330 BLK 1 LOT SE IRR 26.18 FT OF 8 (BANDERA R.O.W.)
08332-003-0012
                 NCB 8332 BLK 3 LOT E IRR 56.0 FT OF 1
08334-019-0131
                 NCB 8334 BLK 19 LOT S 47.57 FT OF 13, S 67.87 FT OF 14 & 15
01986-005-0260
                 NCB 1986 BLK 5 LOT 26
06922-000-0100
                 NCB 6922 BLK LOT E 47 FT OF 10
06922-000-0090
                 NCB 6922 BLK LOT 9 W 3 FT OF 10
02054-013-0210
                 NCB 2054 BLK 13 LOT 21
02015-020-0040
                 NCB 2015 BLK 20 LOT W 20 FT OF 3 & E 50 FT OF 4
01979-007-0080
                 NCB 1979 BLK 7 LOT 8, E 10 FT OF 7 & W 11.67 FT OF 9
                 NCB 1986 BLK 5 LOT E 40 FT OF 29 & W 15 FT OF 30
01986-005-0290
01974-032-0160
                 NCB 1974 BLK 32 LOT 16 & W IRR 1.7 FT OF 17
02010-022-0120
                 NCB 2010 BLK 22 LOT 12, 13 & 14
01974-032-0280
                 NCB 1974 BLK 32 LOT 28
02061-034-0080
                 NCB 2061 BLK 34 LOT 8
02041-014-0120
                 NCB 2041 BLK 14 LOT 12
02037-022-0080
                 NCB 2037 BLK 22 LOT 8
01986-005-0300
                 NCB 1986 BLK 5 LOT E 35 FT OF 30 & W 20 FT OF 31 ARB 30B
01986-005-0330
                 NCB 1986 BLK 5 LOT E 20 FT OF 33 & W 35 FT OF 34
                 NCB 2030 BLK 29 LOT 9
02030-029-0090
02041-014-0100
                 NCB 2041 BLK 14 LOT 10
01981-012-0020
                 NCB 1981 BLK 12 E 31.71 FT OF 2 & W 28.29 FT OF 3
                 NCB 2054 BLK 13 LOT 12
02054-013-0120
01980-006-0170
                 NCB 1980 BLK 6 LOT E 31.71 FT OF 17 & W 28.29 FT OF 18
                 NCB 1980 BLK 6 LOT E 26.66 FT OF 2 & W 35.34 FT OF 3
01980-006-0020
08338-014-0010
                 NCB 8338 BLK 14 LOT 1,N IRR 64 FT OF 2 & 3 & W 39.97 FT OF N 64 FT OF 4
                 NCB 2031 BLK 36 LOT W 60 FT OF E 150 FT OF S 155.6 FT OF BLK
02031-036-0030
02028-021-0010
                 NCB 2028 BLK 21 LOT A-I
06923-000-0060
                 NCB 6923 BLK LOT 6
                 NCB 6921 BLK
                                 LOT 7
06921-000-0070
                 NCB 2053 BLK 10 LOT N 49.71 FT OF S 94.71 FT OF 12 & 13 2010-ADDED LEGAL ACREAGE
02053-010-0120
                 PER DEED 13933/1514 EXE 3-27-09
02056-016-0030
                 NCB 2056 BLK 16 LOT 3
                 NCB 6920 BLK 0 LOT 13
06920-000-0130
02034-035-0090
                 NCB 2034 BLK 35 LOT 9
                 NCB 2010 BLK 22 LOT E 15.35 FT OF 7 & W 42.65 FT OF 8
02010-022-0080
01982-013-0300
                 NCB 1982 BLK 13 LOT 30 & E 6.96 FT OF 29
02054-013-0190
                 NCB 2054 BLK 13 LOT 19
02058-023-0060
                 NCB 2058 BLK 23 LOT 6, E 15 FT OF 5
                 NCB 2041 BLK 14 LOT 7
02041-014-0070
                 NCB 2072 BLK 4 LOT 8
02072-004-0080
02072-004-0110
                 NCB 2072 BLK 4 LOT 11
02043-012-0030
                 NCB 2043 BLK 12 LOT 3
                 NCB 2029 BLK 28 LOT 7
02029-028-0070
                 NCB 2010 BLK 22 LOT 36
02010-022-0360
                 NCB 2068 BLK 18 LOT 2
02068-018-0020
02043-012-0051
                 NCB 2043 BLK 12 LOT 5 & 6
                 NCB 1986 BLK 5 LOT 1&2 AND 3 & 4
01986-005-0010
                 NCB 2059 BLK 26 LOT S 64 FT OF 6
02059-026-0063
02059-026-0061
                 NCB 2059 BLK 26 LOT N 90.4 FT OF 6
08331-002-0180
                 NCB 8331 BLK 2 LOT 18
                 NCB 8330 BLK 1 LOT 5
08330-001-0050
06921-000-0080
                 NCB 6921 BLK LOT 8
01980-006-0140
                 NCB 1980 BLK 6 LOT 14 AND 15
01979-007-0050
                 NCB 1979 BLK 7 LOT 5 & W 16.67 FT OF 6
08338-014-0080
                 NCB 8338 BLK 14 LOT 8 & E 7 FT OF 7 & N 7.5 FT OF FORMER ALLEY
02030-029-0020
                 NCB 2030 BLK 29 LOT W 75 FT OF E 175 FT OF N 175 FT OF BLK
06921-000-0050
                 NCB 6921 BLK LOT 5
                 NCB 2052 BLK 8 LOT S IRR 104.38 FT OF 23 & SW TRI 23.09 FT OF 24 2008 SPLIT NEW ACCT
02052-008-0231
                 PER DEED 13174/1835
```

Page 124 November, 2010

SG/cla 11/18/2010 # Z-7

```
02052-008-0230
                 NCB 2052 BLK 8 LOT N IRR 57 OF 23,W IRR 14.28 OF N 125.6 OF 24 & SW TRI 17.66 OF 25
02052-008-0240
                 NCB 2052 BLK 8 LOT E 37 FT OF N 140 FT OF 24
02037-022-0120
                 NCB 2037 BLK 22 LOT 12
02054-013-0160
02031-036-0020
                 NCB 2054 BLK 13 LOT 16
                 NCB 2031 BLK 36 LOT E 90 FT OF S 155.6 FT OF BLK
08334-019-0180
                 NCB 8334 BLK 19 LOT W IRR 48.33 FT OF 18
08334-019-0170
                 NCB 8334 BLK 19 LOT 17 & E 64.5 FT OF 16
01977-006-0200
                 NCB 1977 BLK 6 LOT 20
01988-002-0100
                 NCB 1988 BLK 2 LOT 10 THRU 12 & S 51.06 OF 13,14 & 15
                 NCB 1977 BLK 6 LOT 21
01977-006-0210
01974-032-0190
                 NCB 1974 BLK 32 LOT 19
02039-015-0121
                 NCB 2039 BLK 15 LOT S 130.45 FT OF 12
01980-006-0250
                NCB 1980 BLK 6 LOT E 18.35 FT OF 25 & W 41.65 FT OF 26
02065-032-0040
06922-000-0140
                 NCB 2065 BLK 32 LOT 4, & E 25 FT OF 3
                 NCB 6922 BLK LOT 14
02033-038-0030
                 NCB 2033 BLK 38 LOT 3
02033-038-0020
                 NCB 2033 BLK 38 LOT 2
01981-012-0150
                 NCB 1981 BLK 12 LOT 15 & E 11.67 FT OF 14
02007-018-0070
                 NCB 2007 BLK 18 LOT E 15.35 FT OF 7 & W 42.65 FT OF 8
01976-004-0200
                 NCB 1976 BLK 4 LOT 20
06926-000-0200
                 NCB 6926 BLK LOT N IRR 136.5 OF 20 & 21,N 123.58 OF E 16.45 OF 19 & N PT OF 22
02007-018-0040
                 NCB 2007 BLK 18 LOT 5, E 1.36 FT OF 4 & W 13.3 FT OF 6
02069-017-0390
                 NCB 2069 BLK 17 LOT 39
01980-006-0230
                 NCB 1980 BLK 6 LOT 23 E 8.36 FT OF 22 & W 8.31 FT OF 24
02070-012-0010
                 NCB 2070 BLK 12 LOT 1
02060-031-0080
                 NCB 2060 BLK 31 LOT 8
01982-013-0020
                 NCB 1982 BLK 13 LOT E 31.66 FT OF 2 & W 28.31 FT OF 3
06921-000-0250
                 NCB 6921 BLK LOT 25
01975-001-0180
                 NCB 1975 BLK 1 LOT 18 & W 25 FT OF 19
02008-017-0120
                 NCB 2008 BLK 17 LOT 12 & W 7 FT OF 13
                 NCB 2032 BLK 37 LOT 45 & 6
02032-037-0040
01987-003-0080
                 NCB 1987 BLK 3 LOT 8
06921-000-0120
                 NCB 6921 BLK LOT 12
08331-002-0020
                 NCB 8331 BLK 2 LOT 2
01975-001-0050
                 NCB 1975 BLK 1 LOT 5&6
01976-004-0090
                 NCB 1976 BLK 4 LOT 9 & W 1/2 OF 8
02002-007-0250
06922-000-0030
                 NCB 2002 BLK 7 LOT 25
                 NCB 6922 BLK LOT 3
02056-016-0050
                 NCB 2056 BLK 16 LOT 5
06921-000-0020
                 NCB 6921 BLK LOT 2
06920-000-0240
                 NCB 6920 BLK 0 LOT 24
02032-037-0120
                 NCB 2032 BLK 37 LOT 12
02061-034-0090
                 NCB 2061 BLK 34 LOT 9
                 NCB 1983 BLK 51 LOT 27
01983-051-0270
02009-021-0110
                 NCB 2009 BLK 21 LOT E 30 FT OF 11 & W 20 FT OF 12
                 NCB 1976 BLK 4 LOT C
01976-004-0230
06923-000-0090
                 NCB 6923 BLK LOT 9
02071-011-0130
                 NCB 2071 BLK 11 LOT S, 106.55 FT OF 13
                 NCB 2035 BLK 30 LOT 7&8
02035-030-0070
                 NCB 2015 BLK 20 LOT 27 (LITTLE HOUSE OF FLOWERS SUBD) 2009-NEW PER PLAT 9591/179-
02015-020-0270
                 182 FILED 6-6-2008
                 NCB 2071 BLK 11 LOT 4 EXC E 4 FT AND E 25 FT OF 5
02071-011-0042
                 NCB 2071 BLK 11 LOT E 21FT OF 3, W 29 FT OF S 150 FT OF 3 AND E 4' OF S 150' OF 4
02071-011-0032
02059-026-0100
                 NCB 2059 BLK 26 LOT 10
                 NCB 1977 BLK 6 LOT 30
01977-006-0300
                 NCB 2029 BLK 28 LOT 3
02029-028-0030
08331-002-0140
                 NCB 8331 BLK 2 LOT 14
                 NCB 6923 BLK LOT 4
06923-000-0040
08331-002-0130
                 NCB 8331 BLK 2 LOT 13
```

```
02008-017-0130
                 NCB 2008 BLK 17 LOT E 36.33 FT OF 13 & W 21.67 FT OF 14
09825-000-0030
                 NCB 9825 BLK LOT 3
02002-007-0280
                 NCB 2002 BLK 7 LOT 28 AND 29
02043-012-0130
                 NCB 2043 BLK 12 LOT 13
                 NCB 2010 BLK 22 LOT 5, E 1.36 FT OF 4 & W 13.31 FT OF 6
02010-022-0050
02043-012-0200
                 NCB 2043 BLK 12 LOT 20
01982-013-0130
                 NCB 1982 BLK 13 LOT E 28.29 FT OF 13 & W 31.71 FT OF 14
08337-015-0010
                 NCB 8337 BLK 15 LOT N 97 FT OF 1 & 2
01979-007-0250
                 NCB 1979 BLK 7 LOT E 18.3 FT OF 25 & W 41.7 FT OF 26
08337-015-0030
                 NCB 8337 BLK 15 LOT 3&4
                 NCB 1982 BLK 13 LOT E 18.3 FT OF 10 & W 41.7 FT OF 11
01982-013-0100
01980-006-0050
                 NCB 1980 BLK 6 LOT E 32.65 FT OF 5 & W 30.35 FT OF 6
08338-014-0090
                 NCB 8338 BLK 14 LOT 9, W 13.44 FT OF 10 & N 7.5 FT OF FORMER ALLEY
02007-018-0030
                 NCB 2007 BLK 18 LOT E 16.03 FT OF 3 & W 41.99 FT OF 4
                 NCB 1982 BLK 13 LOT 12 E 1.63 OF 11 & W 15.04 OF 13
01982-013-0110
                 NCB 1977 BLK 6 LOT 1
01977-006-0010
08334-019-0161
                 NCB 8334 BLK 19 LOT W 92.5FT OF E 157 OF 16, S IRR TRI 30.9FT OF 3& E 26.66FT OF 2
02042-009-0152
                 NCB 2042 BLK 9 LOT N IRR 28 OF 14, N 41.5 OF 15, N IRR 55 OF 16 & N IRR 120 OF 17
01981-012-0280
                 NCB 1981 BLK 12 LOT 28 AT 2911 FRENCH PL E
06921-000-0040
                 NCB 6921 BLK LOT 4
02056-016-0070
                 NCB 2056 BLK 16 LOT 7
01976-004-0030
                 NCB 1976 BLK 4 LOT 3
02052-008-0210
                 NCB 2052 BLK 8 LOT 21
02043-012-0040
                 NCB 2043 BLK 12 LOT 4
02026-008-0290
                 NCB 2026 BLK 8 LOT 29
01985-044-0080
                 NCB 1985 BLK 44 LOT 8
                 NCB 2030 BLK 29 LOT 10
02030-029-0100
02002-007-0241
                 NCB 2002 BLK 7 LOT W IRR 131 FT OF 24
01976-004-0070
                 NCB 1976 BLK 4 LOT 7 & E 1/2 OF 8
02057-019-0020
                 NCB 2057 BLK 19 LOT 2
                 NCB 2010 BLK 22 LOT 31
02010-022-0310
                 NCB 1974 BLK 32 LOT 13
01974-032-0130
02025-016-0250
                 NCB 2025 BLK 16 LOT 25 & 26
08332-003-0040
                 NCB 8332 BLK 3 LOT S IRR 40 FT OF 2 & W 25 FT OF S IRR 92.45 FT OF 3
02039-015-0160
                 NCB 2039 BLK 15 LOT 16, 17, N 25 FT OF 11, N 25 OF E 5 FT OF 12 & E 5 FT OF 15
                 NCB 1986 BLK 5 LOT 15 AND 16, 17 & W 17 FT OF 14
01986-005-0150
                 NCB 2007 BLK 18 LOT E 30.03 FT OF 6 & W 27.98 FT OF 7
02007-018-0060
06923-000-0100
                 NCB 6923 BLK LOT 10
02056-016-0190
                 NCB 2056 BLK 16 LOT 19
02007-018-0280
                 NCB 2007 BLK 18 LOT 28, 29 & 30
02062-039-0010
                 NCB 2062 BLK 39 LOT I
02059-026-0050
                 NCB 2059 BLK 26 LOT 5
                 NCB 8335 BLK 20 LOT 39
08335-020-0390
06920-000-0140
                 NCB 6920 BLK 0 LOT 14
02025-016-0240
                 NCB 2025 BLK 16 LOT 24
02061-034-0050
                 NCB 2061 BLK 34 LOT 5 & 6
01989-028-0160
                 NCB 1989 BLK 28 LOT 16 & W 2 FT OF 17
02001-024-0100
                 NCB 2001 BLK 24 LOT 10
02058-023-0040
                 NCB 2058 BLK 23 LOT W 45 FT OF 4
02071-011-0151
                 NCB 2071 BLK 11 S 52.16 FT OF N 104.32 FT OF 14&15
02071-011-0141
                 NCB 2071 BLK 11 LOT N 52.16 FT OF 14 & 15
02062-039-0100
                 NCB 2062 BLK 39 LOT 10
01988-002-0160
                 NCB 1988 BLK 2 LOT 16
02008-017-0210
                 NCB 2008 BLK 17 LOT 21 & W 21.665 FT OF 22
02030-029-0010
                 NCB 2030 BLK 29 LOT E 100 FT OF N 175 FT OF BLK
08337-015-0090
                 NCB 8337 BLK 15 LOT 9
```

CASE NO. Z2011010

SECTION 3. The Director of Development Services shall change the zoning records and maps in accordance with this ordinance and the same shall be available and open to the public for inspection.

SECTION 4. This ordinance shall become effective November 28, 2010.

PASSED AND APPROVED on this 18th day of November 2010.

A Y O R Julián Castro

ATTEST

Leticia M. Vacek, City Clerk

APPROVED AS TO FORM:

Michael D. Bernard, City Attorney

VotingResults Page 1 of 1



Agenda Voting Results - Z-7

Name:	Z-7						
Date:	11/18/2010						
Time:	02:37:18 PM						
Vote Type:	Motion to Approve						
Description:	ZONING CASE # Z2011010 (District 1 & 7): An Ordinance amending the Zoning District Boundary from multiple zoning districts to multiple zoning districts with the application of the Woodlawn Lake Area Neighborhood Conservation District Overlay (NCD-8) on multiple lots generally bound by Woodlawn Street to the north; Zarzamora Street to the east; Culebra Road to the south; and Bandera Road and St. Cloud Road to the west; and to adopt the Woodlawn Lake Area Neighborhood Conservation Plan. Staff recommends approval. Zoning Commission recommendation pending November 16, 2010 public hearing.						
Result:	Passed						
Voter	Group	Not Present	Yea	Nay	Abstain	Motion	Second
Julián Castro	Mayor		х				
Mary Alice P. Cisneros	District 1		х			х	
Ivy R. Taylor	District 2		x				
Jennifer V. Ramos	District 3	х					
Philip A. Cortez	District 4	х					
David Medina Jr.	District 5		х				
Ray Lopez	District 6		х				x
Justin Rodriguez	District 7	х					
W. Reed Williams	District 8	7.5	х				
Elisa Chan	District 9	х					
John G. Clamp	District 10		х				

