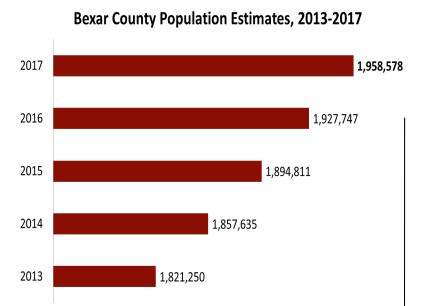
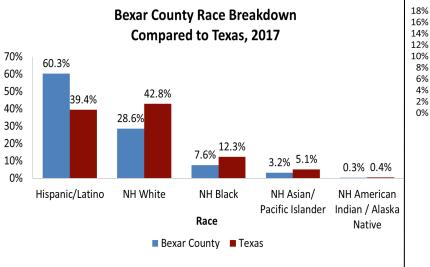
Population Estimates

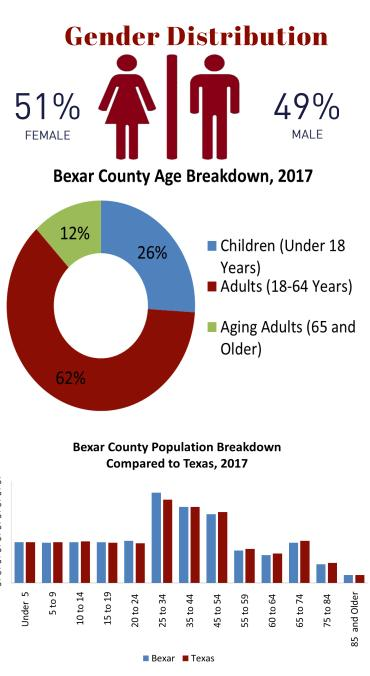




Quick Facts

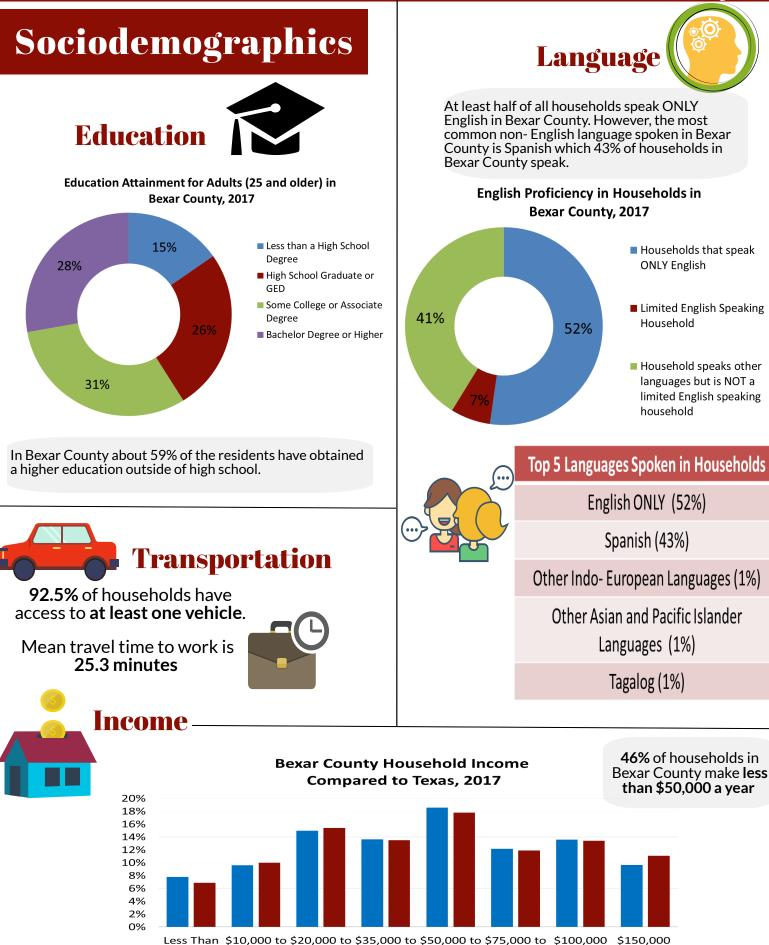
- There were an estimated 1,958,578 people in Bexar County in 2017
- Bexar County is the 4th largest county in Texas
- Bexar County houses the city of San Antonio, the 7th largest city by population in the United States





The median age is 33.5 years.

Sources: CDC Wonder Online Database, Bridged- Race Population Estimates 1990-2017. U.S Census Bureau, 2017 American Community Survey 1 Year Estimates. Prepared by San Antonio Metropolitan Health District, Informatics Division 20 Nov 2018



Source: U.S Census Bureau, 2017 American Community Survey 1 Year Estimates.

\$19,999

\$34,999

\$49,999

Bexar County Texas

\$74,999

\$99.999

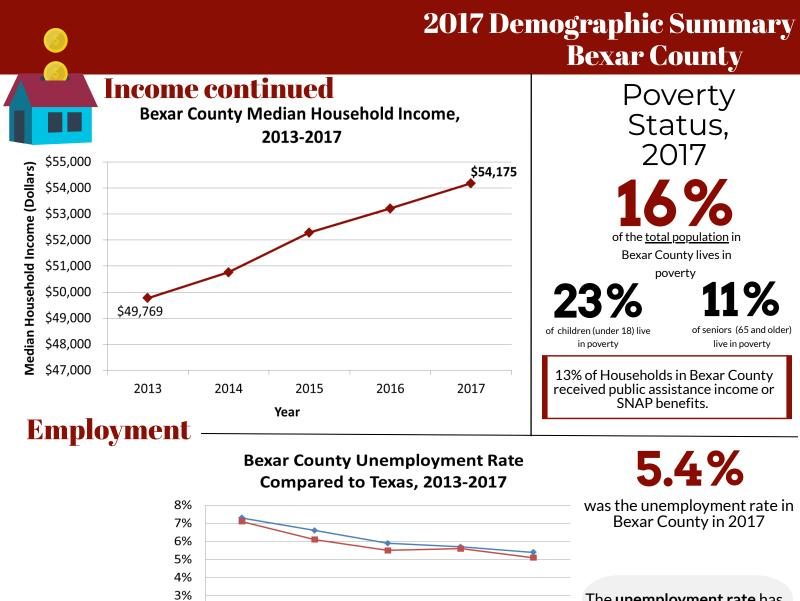
to

\$149,999

\$10,000

Prepared by San Antonio Metropolitan Health District, Informatics Division 20 Nov 2018

or more



The unemployment rate has steadily decreased in Bexar County. However, Bexar County's unemployment rate has been slightly higher than Texas' for the past few years.

Insurance

2%

1%

0%

Bexar County

-Texas

2013

7.3%

7.1%

Percent of Uninsured People in Bexar County Compared to Texas, 2013-2017

2014

6.6%

6.1%

2015

5.9%

5.5%

2016

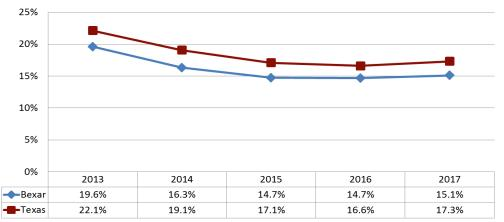
5.7%

5.6%

2017

5.4%

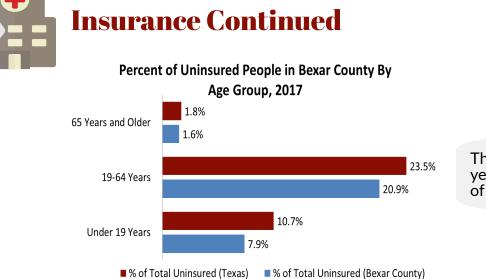
5.1%



In 2017, it was reported that about 15% of the residents in Bexar County did not have insurance.

Sources: U.S Census Bureau, 2017 American Community Survey 1 Year Estimates.

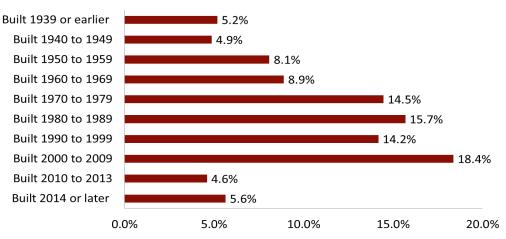
Prepared by San Antonio Metropolitan Health District, Informatics Division 20 Nov 2018



The adult population (19-64 years) has the largest proportion of people uninsured.

Housing Characteristics

Year Structure was Built for Occupied Housing Units in Bexar County , 2017



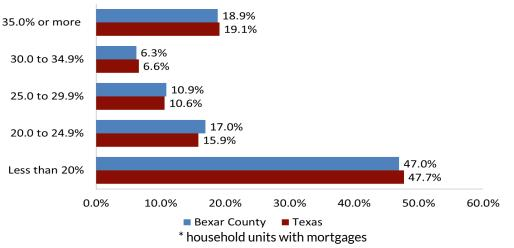
Homes built prior to 1978 are potentially filled with lead based paint. Lead paint can cause damage to the brain and other vital organs. Lead may also be responsible for learning disabilities and behavioral problems in children. In Bexar County almost 42% of occupied home structures were built before 1980. (US Department of Housing and Urban Development)

Housing Facts

Median home value in Bexar County is \$160,100 compared to \$172,200 in Texas overall.

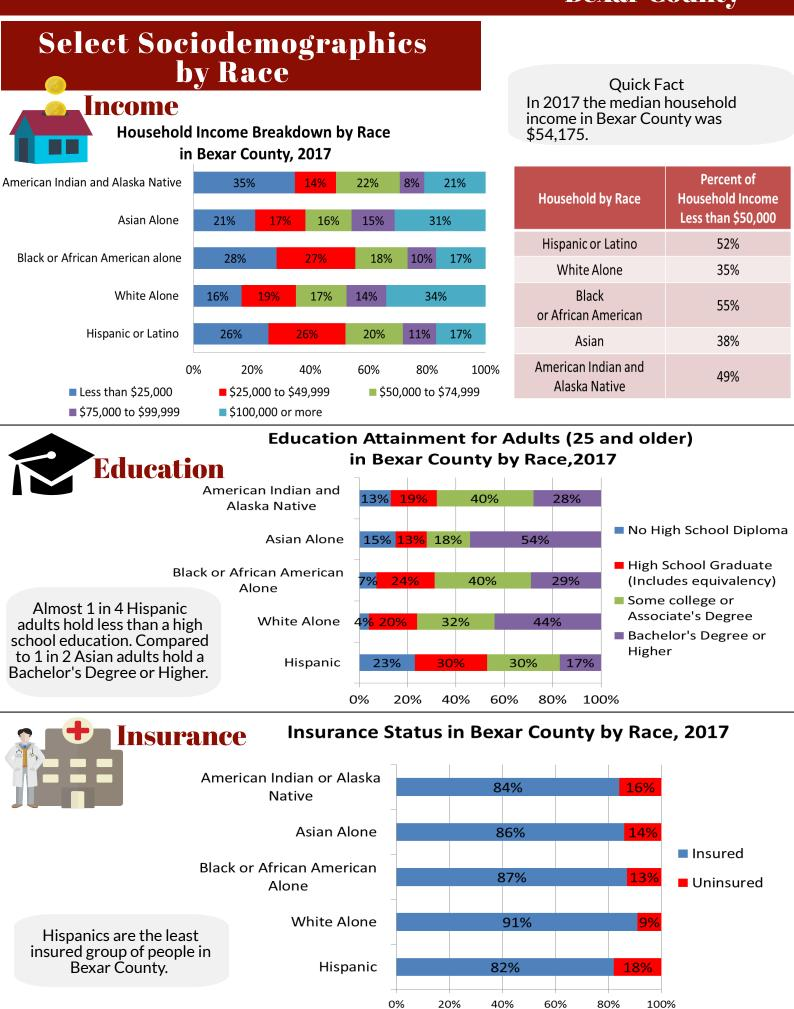
Median Housing Cost Rent: \$950 Own: \$1,384

Percent of Income Spent on Housing in Bexar County Compared to Texas, 2017



Source: U.S Census Bureau, 2017 American Community Survey 1 Year Estimates.

Prepared by San Antonio Metropolitan Health District, Informatics Division 20 $\operatorname{Nov} 2018$



Sources: U.S Census Bureau, 2017 American Community Survey 1 Year Estimates.

Prepared by San Antonio Metropolitan Health District, Informatics Division 20 Nov 2018

Data Reference Summary

Category	Page	Source
Age (median)	1	U.S Census Bureau, 2017 ACS 1 Year Estimates (B01002)
Education	2, 5	U.S Census Bureau, 2017 ACS 1 Year Estimates (S1501) by race (B15002)
Employment	2	U.S Census Bureau, 2017 ACS 1 Year Estimates (CP03)
Income	2, 5	U.S Census Bureau, 2017 ACS 1 Year Estimates (S2503) by race (B19001)
Insurance	2, 5	U.S Census Bureau, 2017 ACS 1 Year Estimates (S2702) by race (B27001)
Housing	4	U.S Census Bureau, 2017 ACS 1 Year Estimates (DP04)
Language	2	U.S Census Bureau, 2017 ACS 1 Year Estimates (B16002)
Population Estimates (overall, age, gender and race breakdown)	1	CDC Wonder Online Database, Bridged- race Population Estimates 1990-2017
Poverty Status	2	U.S Census Bureau, 2017 ACS 1 Year Estimates (S2503, S1701) Public Assistance (B19058)
Transportation	2	U.S Census Bureau, 2017 ACS 1 Year Estimates (S0802)

Prepared by Katrina Freeman, MPH The Informatics Division of San Antonio Metropolitan Health District Under the Guidance of the Chief of Informatics, Dr. Golareh Agha, PhD

> 111 Soledad Suite 100 San Antonio, TX 78205 (No services are provided at this location) (210) 207- 8780

